Agenda Item #: 3 - C - 15

PALM BEACH COUNTY BOARD OF COUNTY COMMISSIONERS <u>AGENDA ITEM SUMMARY</u>

Meeting Date: November 21, 2006

{X} Consent
{ } Public Hearing

{ } Regular
{ } Workshop

Department: Submitted By: Engineering and Public Works Submitted For: Engineering Services Division

Project No. 2006158

EXECUTIVE BRIEF

Motion and Title: Staff recommends motion to:

A. Adopt a Resolution amending the special assessment roll for the 63rd Lane North from Royal Palm Beach Boulevard to Mango Boulevard, Paving Improvement project, Section 23, Township 42 South, Range 41 East, under the Palm Beach County Municipal Service Taxing Unit (MSTU) Street Improvement Program, to reflect a decrease in the total project costs from \$42,403 to \$36,525.32, resulting in a reduction of \$5,877.68.

B. Approve finalization of the assessment roll for the project so the assessment payments can be processed and collected by the Tax Collector's Office.

Summary: Adoption of the Amended Resolution provides for the collection of fifty percent (50%) of the total project costs of \$36,525.32. Assessments will be payable in ten (10) equal annual installments. The assessments, based on 50% of the amended total project costs, are \$1,043.89 per acre.

District: 6 (ME)

Background and Justification: In accordance with Palm Beach County's MSTU Ordinance 94-11, as amended by Ordinance 95-53 governing street improvement projects, this office advertised the Project for a Public Hearing, which was approved by the Board of County Commissioners (Board) on January 10, 2006 (R-2006-0117). *Continued on page 3*

Attachments:

1. Location Map

2. Amending Resolution with Exhibits I and II

Recommended by: Charles Rich	10/2/06 Justic
Division Director	Date
Approved By: J, J, W LL County Engineer	1 U 25/06 Date

F:\ENG_SER\ITID\2006158 63RD LN\AMENDING AIS.doc

II. FISCAL IMPACT ANALYSIS

A. Five Year Summary of Fiscal Impact:

Fiscal Years Capital Expenditures Operating Costs External Revenues Program Income (County) In-Kind Match (County) NET FISCAL IMPACT	2007 (<u>\$ 5.878</u>) <u>-0-</u> <u>\$ 2,939</u> <u>-0-</u> (<u>\$ 2,939</u>)	2008 -0- -0- -0- -0- -0- -0- -0-	2009 -0- -0- -0- -0- -0- -0- -0-	2010 0- 0- 0- -0- -0- -0-	2011 -0- -0- -0- -0- -0- -0-
# ADDITIONAL FTE POSITIONS (Cumulative)				· · · · · · · · · · · · · · · · · · ·	
Is Item Included in Curren Budget Acct No.: Fund <u>351</u> Prog		Yes <u>x</u> Jnit <u>S1</u> 90Ob	ject 8101	No <u>.</u>	

B. Recommended Sources of Funds/Summary of Fiscal Impact:

C. Departmental Fiscal Review: ______ C.D. Wand Lalab

III. <u>REVIEW COMMENTS</u>

2

A. OFMB Fiscal and/or Contract Dev. and Control Comments:

27.06 OFMB BL B. Approved as to Form and Legal Sufficiency: **Assistant County Attorney**

C. Other Department Review:

Department Director

This summary is not to be used as a basis for payment.

I:\WP\AgendaPage2\Agnpgtwo2007\No Impact

30/06 ntract Dév 00 10/30/06

Background and Justification: (Continued)

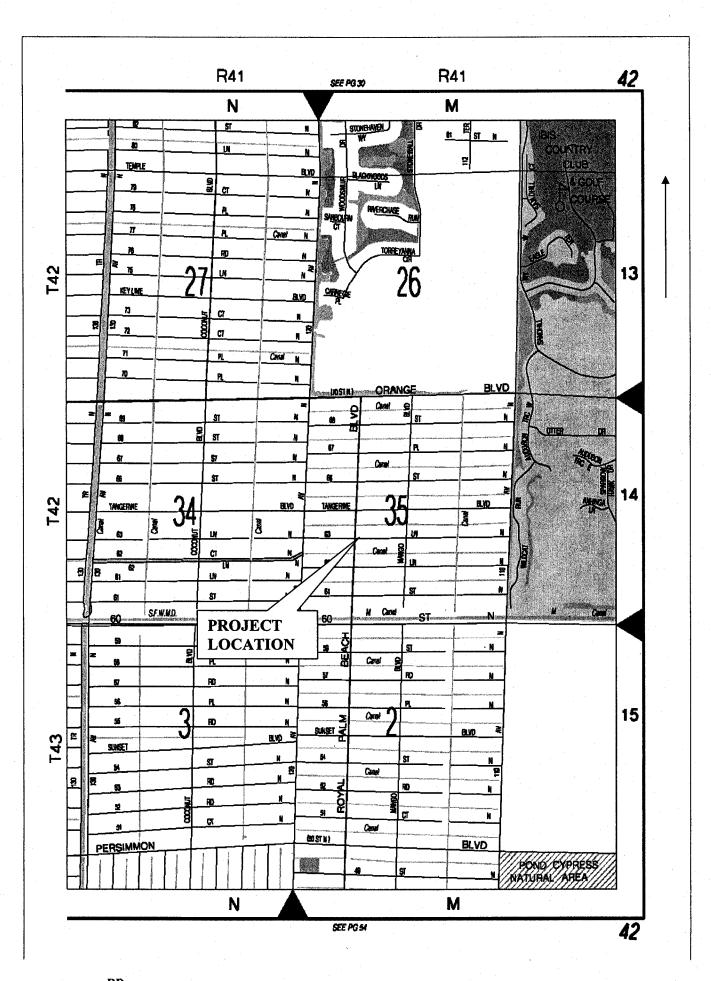
63rd Lane North from Royal Palm Beach Boulevard to Mango Boulevard is in an unincorporated area of Palm Beach County (County) located within the service area of the Indian Trail Improvement District (District). On January 10, 2006, the County and the District entered into a Funding Agreement (R-2006-0051) providing for construction of the Project.

On January 10, 2006, the County held a Public Hearing (R-2006-0117), and adopted an assessment roll for the project. The original estimated total cost, based on fifty percent (50%) of the cost payable over ten (10) years at 6.5%, was \$1,211.51 per acre. The actual project cost was less than estimated, resulting in a reduction in the assessments to the property owners as follows:

	Project Total	Assessable Portion 50% of Total	Cost Per Acre
Estimated Costs	\$42,403.00	\$21,201.50	\$1,211.51
Final Cost	\$36,525.32	\$18,262.66	\$1,043.89
Savings	\$ 5,877.68	\$ 2,938.84	\$ 167.62

This office recommends the adoption and approval of the above named actions in order to continue with the Assessment Process for this project.

F:\ENG_SER\ITID\2006158 63RD LN\AMENDING AIS.doc





LOCATION MAP - ATTACHMENT 1

RESOLUTION NO. R-2006-

RESOLUTION OF THE BOARD OF COUNTY COMMISSIONERS OF PALM BEACH COUNTY, FLORIDA AMENDING THE SPECIAL ASSESSMENT FOR 63RD LANE NORTH FROM ROYAL PALM BEACH BOULEVARD TO MANGO BOULEVARD, SECTION 35, TOWNSHIP 42 SOUTH, RANGE 41 EAST, PAVING IMPROVEMENT PROJECT, PURSUANT TO A PUBLIC HEARING HELD THEREON.

WHEREAS, a confirming special assessment process was approved by the Board of County Commissioners (Board) on January 10, 2006 (R-2006-0117) for the 63rd Lane North from Royal Palm Beach Boulevard to Mango Boulevard, Paving Improvement Project, authorized pursuant to Palm Beach County Ordinance No. 94-11, as amended by Ordinance No. 95-53 known as the Municipal Service Taxing Unit Road Improvement Ordinance. Due to a decrease in final project costs, it is necessary to **amend** the final project costs from \$42,403.00 to \$36,525.32 resulting in a reduction of \$5,877.68; and

WHEREAS, fifty percent (50%) of the cost of the street improvements, will be repaid by special assessment upon specially benefited parcels of land; and

WHEREAS, the method of assessment is to be on a per acre basis for the street improvements; and

WHEREAS, pursuant to Section 18 of Ordinance No. 94-11, as amended by Ordinance No. 95-53, the Board of County Commissioners did hold a public hearing on the 10th day of January 2006, at the Commission Chambers of the Board of County Commissioners of Palm Beach County, Florida, so as to satisfy the requirements of Ordinance 94-11 as amended by Ordinance No. 95-53; and

WHEREAS, the Board of County Commissioners finds that the public notice and public hearing requirements of Ordinance No. 94-11 as amended by Ordinance No. 95-53 have been substantially met.

NOW, THEREFORE, BE IT RESOLVED BY THE BOARD OF COUNTY COMMISSIONERS OF PALM BEACH COUNTY, FLORIDA, THAT:

1. The Special Assessment Roll for the improvement project for 63rd Lane North from Royal Palm Beach Boulevard to Mango Boulevard, Section 35, Township 42 South, Range 41 East, as on file in the Clerk of this Board and attached hereto as EXHIBIT II is hereby approved and

Page 1 of 3

attachment 2

RESOLUTION NO. R-2006-November 21, 2006

confirmed and shall be recorded by the Clerk of the Board of County Commissioners in a special book to be known as "The Improvement Lien Book" and the record of the lien in said book shall constitute prima facie evidence of the validity of said lien.

2. Pursuant to Ordinance No. 94-11 as amended by Ordinance No. 95-53, the following project is hereby approved: 63rd Lane North from Royal Palm Beach Boulevard to Mango Boulevard, Section 35, Township 42 South, Range 41 East Palm Beach County, Florida.

3. The said special assessments are hereby made upon all parcels of land described in said amended Special Assessment Roll in the amount shown thereon.

4. Pursuant to Ordinance No. 94-11 as amended by Ordinance No. 95-53, any and all special assessments made pursuant to this **Amending** Resolution, which have not been paid in full within thirty (30) days after completion of the subject improvements for which said assessment was made, shall be subject to interest at a rate of six and one-half $(6^{1/2}\%)$ percent per annum from the date of the acceptance of said improvement by Palm Beach County and shall be payable in ten (10) equal annual installments.

5. The amended project costs of the street improvements are reflected on EXHIBIT I (Report of Cost). The original total cost of the street improvements was \$42,403.00. This Resolution decreases the total project costs by \$5,877.68 resulting in a total project cost of \$36,525.32. Fifty percent (50%) of the total costs will be paid by special assessment.

6. Pursuant to Section 21 of Ordinance No. 94-11 as amended by Ordinance No. 95-53, if any special assessment made under this resolution shall be either in whole or part vacated or set aside by the judgment of any court, or the Board of County Commissioners shall be satisfied that any such assessment is so defective that the same cannot be enforced or collected, or if the Board will have omitted to make any such assessment when it might have done so, the Board of County Commissioners will take all necessary steps to cause a new assessment to be made for any improvement against any property specially benefited by such improvement.

RESOLUTION NO. R-2006-November 21, 2006

7. The Board of County Commissioners further finds that each parcel listed on EXHIBIT II will obtain a special benefit which is at least equal to the amount of special assessment made against each such parcel.

The foregoing Resolution was offered by Commissioner ______ who moved its adoption. The motion was seconded by Commissioner ______, and upon being put to a vote, the vote was as follows:

KAREN T. MARCUS

JEFF KOONS

WARREN H. NEWELL

MARY MCCARTY

BURT AARONSON

ADDIE L. GREENE

The Chairperson thereupon declared the Resolution duly passed and adopted this day of

_____, 2006.

PALM BEACH COUNTY, FLORIDA, BY ITS BOARD OF COUNTY COMMISSIONERS

SHARON R. BOCK CLERK & COMPTROLLER

By: ____

Deputy Clerk

APPROVED AS TO FORM AND LEGAL SUFFICIENCY:


By: ___

County Attorney

Page 3 of 3

F:\ENG_SER\ITID\2006158 63RD LN\AMENDING_RES.doc


63rd Lane North East of Royal Palm Beach Blvd. for .25 Mile (17.5 Acres) \$36,525.32 Final Cost



Property owners will be assessed over a 10-year period on their yearly tax bill for 50% of the cost of the road improvements. Property owners can also opt to pay their portion of the cost in full and avoid interest charges of 6 1/2% per year. All prices are approximate at this time.

Per Month

EXHIBIT I



Assessment Roll - Final

63RD LANE NORTH ROYAL PALM BEACH BLVD. TO MANGO BLVD. PAVING IMPROVEMENT PROJECT PROJECT NO. 2006158

FUND AGENCY ORG	COMMISSION DISTRICT	SECTION	TOWNSH	IP RANGE
	6 TONY MASILOTTI	35	42S	41E

No. Homeowner/Mailing Address	PCN/Legal Description	Assessable Acreage	Total Assessment	Annual Cost/Per Year Note
1 GANESH RAMDEO &	00-41-42-35-00-000-702.0	1.25	\$1,304.76	\$181.50
PO BOX 212513 ROYAL PALM BEACH, FL 33421-2513	35-42-41, E 1/2 OF NE 1/4 OF SE 1/4 OF NE 1/4 OF SW 1/4			
2 LOMAX WINDOL &	00-41-42-35-00-000-711.0	1.25	\$1,304.76	\$181.50
11718 63RD LN N WEST PALM BEACH, FL 33412-1816	35-42-41, W 1/2 OF NE 1/4 OF SW 1/4 OF NE 1/4 OF SW 1/4 A/K/A D-1611			
3 YORK JOHN A &	00-41-42-35-00-000-712.0	1.25	\$1,304.76	\$181.50
11579 63RD LN N WEST PALM BEACH, FL 33412-1876	35-42-41, W 1/2 OF SE 1/4 OF NE 1/4 OF NE 1/4 OF SW 1/4 A/K/A D-1618			
4 BALLENGER JOHANN J &	00-41-42-35-00-000-715.0	1.25	\$1,304.76	\$181.50
11616 63RD LN N WEST PALM BEACH, FL 33412-1816	35-42-41, E 1/2 OF NW 1/4 OF SE 1/4 OF NE 1/4 OF SW 1/4			
5 HELLER STEVEN M	00-41-42-35-00-000-718.0	1.25	\$1,304.76	\$181.50
11717 63RD LN N WEST PALM BEACH, FL 33412-1817	35-42-41, W 1/2 OF SE 1/4 OF NW 1/4 OF NE 1/4 OF SW 1/4 A/K/A D-1622			

Assessments which have not been paid in full within thirty days after completion of the subject improvements for which said assessment was made, will be charged interest at a rate of six and a half (6.5) percent per annum from the date of the acceptance of said improvement by Palm Beach County and shall be payable in ten equal annual installments of principal and interest.



Assessment Roll - Final

63RD LANE NORTH ROYAL PALM BEACH BLVD. TO MANGO BLVD. PAVING IMPROVEMENT PROJECT PROJECT NO. 2006158

		FUND AGENCY ORG	COMMISSION DIST	RICT	весп	on township ran	IGE
			6 TONY MASILOTT	1	35	42S 41E	
](/(· · · · · · · · · · · · · · · · · · · ·	
lo.	Homeowner/Mailing Address	PCN	/Legal Description		Assessable Acreage	Total Assessment	Annual Cost/Per Year Note
6 DUN	CAN STANLEY A &	00-41-42-35-00-000-742.0			1.25	\$1,304.76	\$181.50
	5 63RD LN N F PALM BEACH, FL 33412-1817	35-42-41, E 1/2 OF SW 1/4 OF	NE 1/4 OF NE 1/4 OF SW 1/4				
7 BREV	VER RICHARD &	00-41-42-35-00-000-746.0			1.25	\$1,304.76	\$181.50
	2 63RD LN N Γ PALM BEACH, FL 33412-1817	35-42-41, W 1/2 OF SW 1/4 OF	NE 1/4 OF NE 1/4 OF SW 1/4				
8 MCC/	ALL DAVID J	00-41-42-35-00-000-747.0			1.25	\$1,304.76	\$181.50
	63RD LN N F PALM BEACH, FL 33412-1817	35-42-41, E 1/2 OF SE 1/4 OF	NW 1/4 OF NE 1/4 OF SW 1/4				
9 PIERI	RE GISLAINE	00-41-42-35-00-000-748.0			1.25	\$1,304.76	\$181.50
	STONEHAVEN DR ITON BEACH, FL 33436-6716	35-42-41, N 1/2 OF NW 1/4 OF	SW 1/4 OF NE 1/4 OF SW 1/4				
0 BHIM	SHYAM G &	00-41-42-35-00-000-750.0			1.25	\$1,304.76	\$181.50
6398	ROYAL PALM BEACHBLV	35-42-41, S 1/2 OF SW 1/4 OF	NW 1/4 OF NE 1/4 OF SW 1/4				

Assessments which have not been paid in full within thirty days after completion of the subject improvements for which said assessment was made, will be charged interest at a rate of six and a half (6.5) percent per annum from the date of the acceptance of said improvement by Palm Beach County and shall be payable in ten equal annual installments of principal and interest.

WEST PALM BEACH, FL 33412-1854

Palm Beach County

Assessment Roll - Final

63RD LANE NORTH ROYAL PALM BEACH BLVD. TO MANGO BLVD. PAVING IMPROVEMENT PROJECT PROJECT NO. 2006158

FUND AGENCY ORG	COMMISSION DISTRICT	SECTION	TOWNSH	P RANGE
	6 TONY MASILOTTI	35	42S	41E

No.	Homeowner/Mailing Address	PCN/Legal Description	Assessable Acreage	Total Assessment	Annual Cost/Per Year	Notes
11 R	EYES DAVID &	00-41-42-35-00-000-751.0	1.25	\$1,304.76	\$181.50	
	1646 N 63RD LN /EST PALM BEACH, FL 33412-1816	35-42-41, W 1/2 OF NW 1/4 OF SE 1/4 OF NE 1/4 OF SW 1/4				
12 D	ECARVALHO ARMINDO L &	00-41-42-35-00-000-768.0	1.25	\$1,304.76	\$181.50	
	1578 63RD LN N /EST PALM BEACH, FL 33412-1805	35-42-41, W 1/2 OF NE 1/4 OF SE 1/4 OF NE 1/4 OF SW 1/4 A/K/A D-1615				
13 R	ATHIBHAN MONIERA M &	00-41-42-35-00-000-784.0	1.25	\$1,304.76	\$181.50	
	1682 63RD RD N /EST PALM BEACH, FL 33412-1816	35-42-41, E 1/2 OF NE 1/4 OF SW 1/4 OF NE 1/4 OF SW 1/4 A/K/A D-1612				

Assessments which have not been paid in full within thirty days after completion of the subject improvements for which said assessment was made, will be charged interest at a rate of six and a half (6.5) percent per annum from the date of the acceptance of said improvement by Palm Beach County and shall be payable in ten equal annual installments of principal and interest.

Palm Beach County MSTU Program

Assessment Roll - Final

63RD LANE NORTH ROYAL PALM BEACH BLVD. TO MANGO BLVD. PAVING IMPROVEMENT PROJECT PROJECT NO. 2006158

ailina A	Idroee	PCN/I egal Description	Assessable Ac	reage 1	lotal Assessment	Annual Cost/Per Year	Notes
		6 TONY MASILOTTI		35	42S 41	=	
	FUND AGENCY ORG	COMMISSION DISTRICT			TOWNSHIP RAI		

17.50

Totals:

\$18,266.64

No	. Homeowner/Mailing Address	PCN/Legal Description	 Assessable Acreage	Total Assessment	COSUPEI Teal Note)S
14	4 HARIPERSAUD C &	00-41-42-35-00-000-806.0	1.25	\$1,304.76	\$181.50	
	11545 63RD LN N WEST PALM BEACH, FL 33412-1876	35-42-41, E 1/2 OF SE 1/4 OF NE 1/4 OF NE 1/4 OF SW 1/4 A/K/A D-1617				

1.	ASSIGNED FRONT FOOTAGE	0
2	ASSIGNED AVERAGE FRONT FOOTAGE	0
3	50% OF SUM OF ALL ABUTTING FOOTAGE	0

Assessments which have not been paid in full within thirty days after completion of the subject improvements for which said assessment was made, will be charged interest at a rate of six and a half (6.5) percent per annum from the date of the acceptance of said improvement by Palm Beach County and shall be payable in ten equal annual installments of principal and interest.