PALM BEACH COUNTY

BOARD OF COUNTY COMMISSIONERS

AGENDA ITEM SUMMARY

Meeting Date: 8/21/	======================================	[X] Consent	[] Regular	=
D and			[] Public Hearing	
Department S	upervisor of Electio	ns		
Submitted By: A	dministration/Supe	rvisor of Elections		
Submitted For: [<u> Or. Arthur Anderson</u>	, Supervisor of Elections		
	<u>I. </u>	EXECUTIVE BRIEF		
Motion and Title: St Dr. Arthur Anderson, S	aff recommends mo supervisor of Election	otion to approve: Precinct s, as required by section 10	boundary changes submitted 1.001(1), Florida Statutes	l b
Summary: Precinct i	ooundary changes as	indicated. <u>Countywide</u> (L	SJ)	
			·	
		· · · · · · · · · · · · · · · · · · ·	*	
precincts due to reason	ns indicated on attacl	ct legal descriptions/precinc ned list. Copies of the legal of Elections upon request.	t boundary changes/new descriptions for these precind	cts
Please note that section approved by a majority			precinct boundaries must be	
Attachments: 1. List of precinct chan	ges and precinct ma	os.		
		•40		
Recommended by:		Cindrava Director N, SUPERVISOR OF ELECTION	Date S	
Approved By:	Bodale	ounty Administrator	Date	

II. FISCAL IMPACT ANALYSIS

A.	Five Year Summary	of Fiscal In	npact:			
Ca Op Op	cal Years pital Expenditures erating Costs erating Revenues tem Included In Curr dget Account No.: Rep	20 <u>07</u> ent Budget? Fund orting Categ	_ Agency	20 <u>09</u> No Org	20 <u>10</u> Object	20 <u>11</u>
	,,,,,	·	,ory			
B.	Recommended So There will be no f	urces of Fundscal impact	i ds/Summa as a result	ry of Fiscal In of these bou	npact: ndary change	es.
		P10				
	OFMD Fire I		REVIEW CC	•		
Α.	OFMB Fiscal and/or	r Contract A	dministratio	on Comments	:	
В.	OFMB Legal Sufficiency:	7-20-07 ON 1/18/17/19/	1/2/tontr	n f	never "	7/73/07
C.	Assistant Coun	(/)	<u></u>			
			on the state of	∳		
	Department Di	rector				

REVISED 02/92 ADM FORM 01 (THIS SUMMARY IS NOT TO BE USED AS A BASIS FOR PAYMENT.)

PRECINCT BOUNDARY CHANGES SUBMITTED TO THE BOARD OF COUNTY COMMISSIONERS

PRECINCT BOUNDARY CHANGES - DUE TO MUNICIPAL ANNEXATIONS (NO CHANGE IN LEGAL DESCRIPTION)

2142 - 2152 - 3050 - 3056 - 6089 - 6100

(6 PRECINCTS)

NEW PRECINCTS – DUE TO GROWTH IN AREA

1051 - 5045 - 5047 - 5087 - 5135 - 6029 - 6133 - 6187 - 7047

(9 PRECINCTS)

PRECINCT BOUNDARY CHANGES - DUE TO GROWTH IN AREA

1050 - 2013 - 2014 - 5046 - 5054 - 5064 - 5086 - 5134 - 6028 - 6132 - 6186 - 7046 (12 PRECINCTS)

NEW PRECINCTS - DUE TO THE REMOVAL OF SPLIT

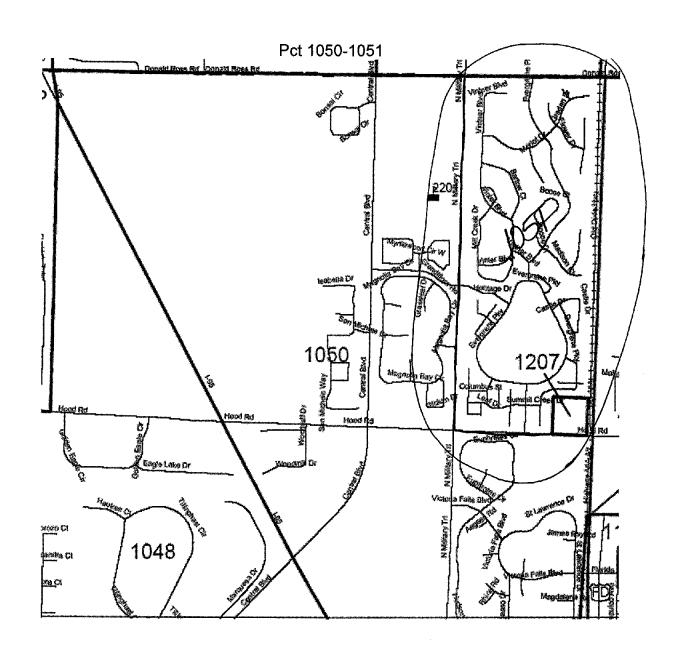
1109 - 6075

(2 PRECINCTS)

PRECINCT BOUNDARY CHANGES – DUE TO THE REMOVAL OF SPLIT (CHANGE IN LEGAL DESCRIPTION)

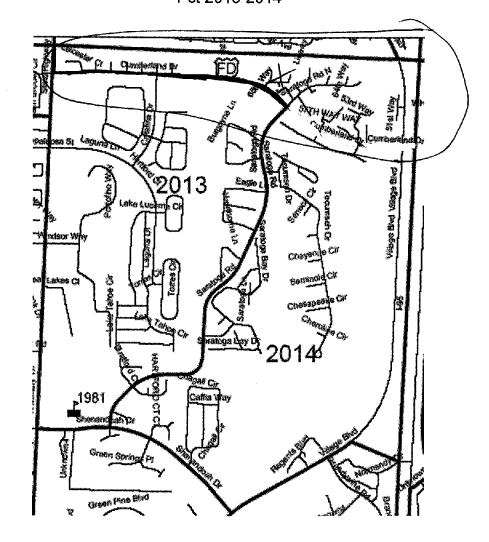
1108 - 6074

(2 PRECINCTS)

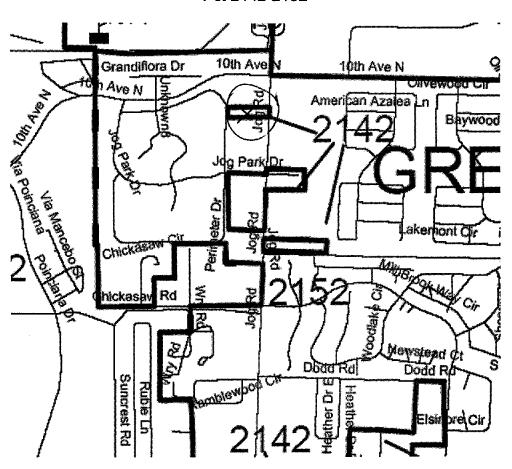


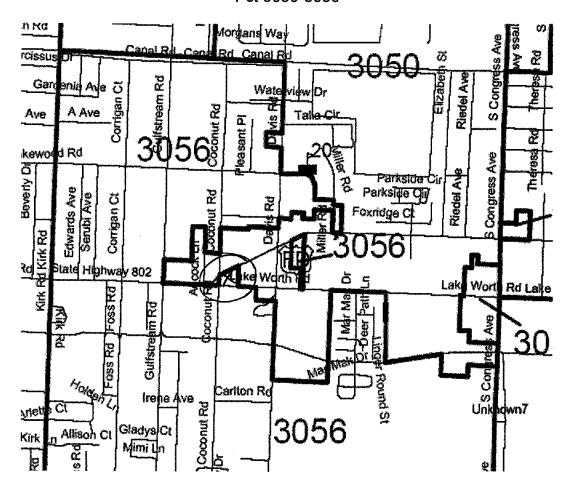
Pct 1108-1109

THOSE STATES AND S

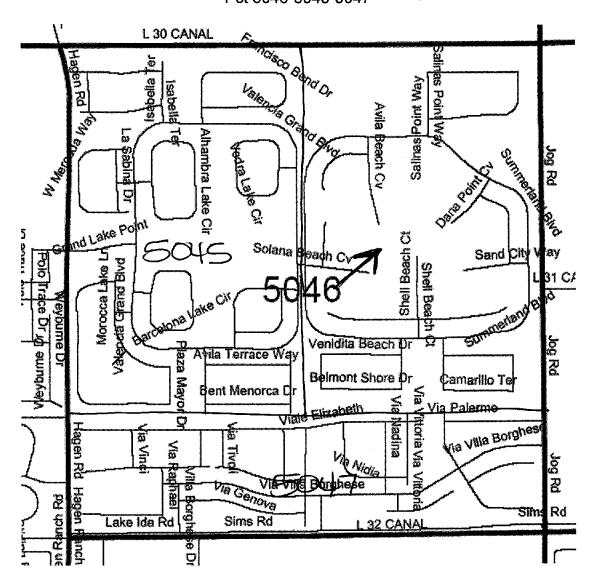


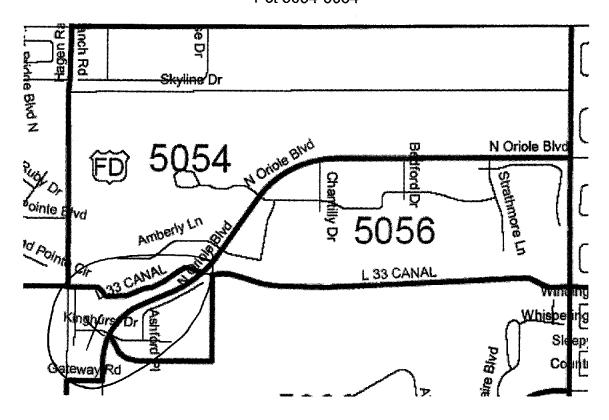
Pct 2142-2152



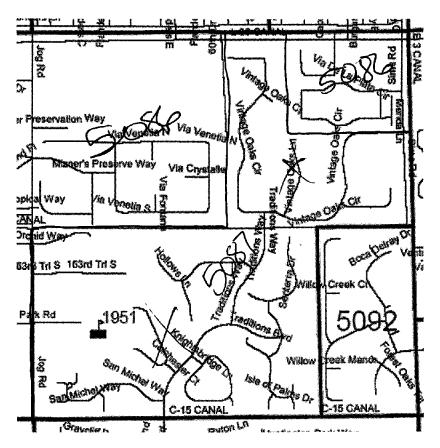


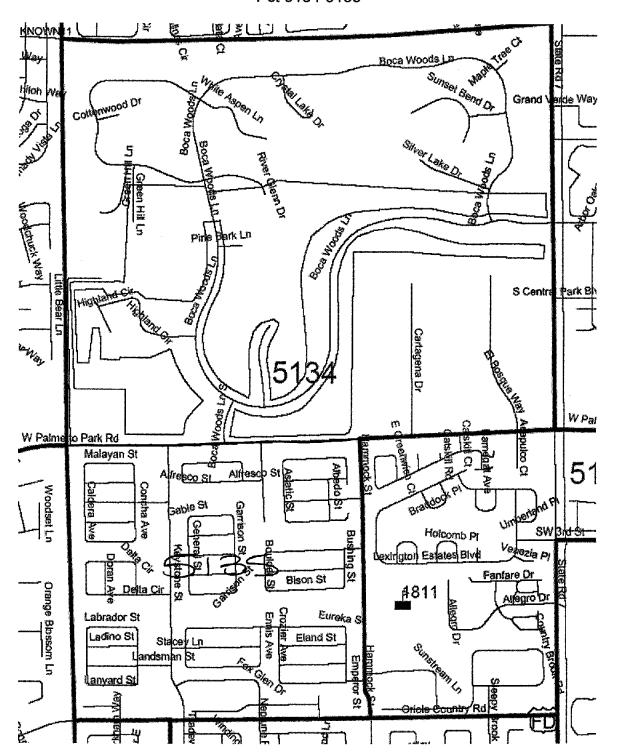
Pct 5046-5045-5047



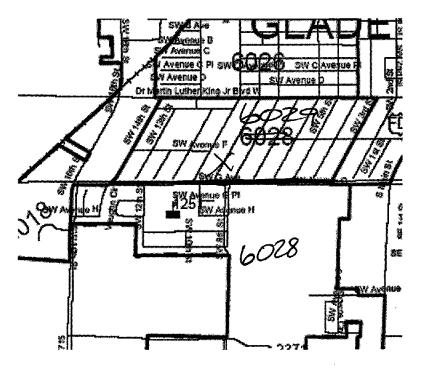


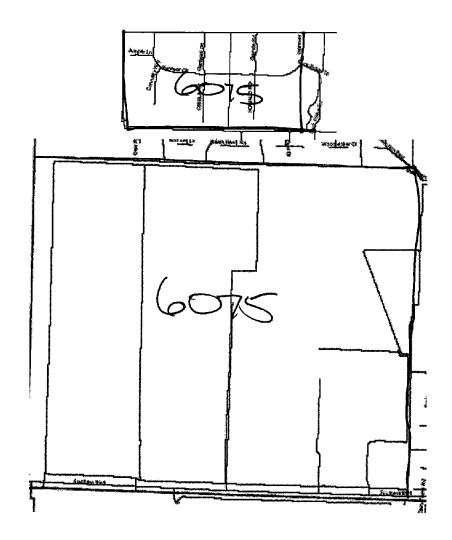
Pct 5086-5087



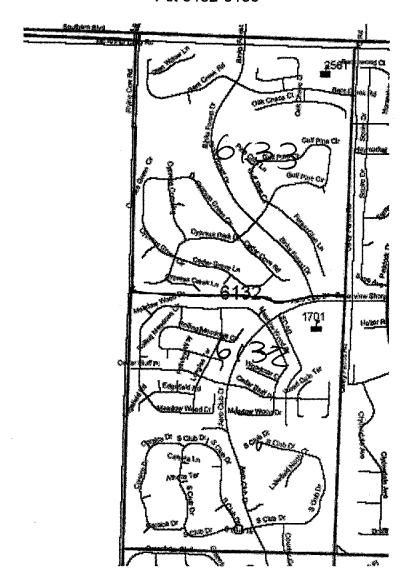


Pct 6028-6029





Pct 6089-6100
6089
6500
PALI PALM
BEACH
6089



Pct 6186-6187

