Agenda Item #: 3CC-

PALM BEACH COUNTY

BOARD OF COUNTY COMMISSIONERS

AGENDA ITEM SUMMARY

Meeting Date:	12/16/2008	[X] Consent [] Ordinance	
Department	Supervisor of Elec	tions	
Submitted B	y: Administration/Su	pervisor of Elections	
Submitted F	or: Dr. Arthur Anders	on, Supervisor of Electi	<u>ons</u>
	<u>l.</u>	EXECUTIVE BRIEF	
Motion and Titl Dr. Arthur Anders	le: Staff recommends son, Supervisor of Electi	motion to approve: Predons, as required by section	cinct boundary changes submitted by on 101.001(1), Florida Statutes
Summary: Pred	cinct boundary changes	as indicated. Countywide	<u>e</u> (LSJ)
precincts due to r	easons indicated on atta	cinct legal descriptions/pro ached list. Copies of the l or of Elections upon reque	ecinct boundary changes/new legal descriptions for these precincts est.
Please note that s approved by a ma	section 101.001(1), Flor ajority of the County Cor	ida Statutes, requires that nmissioners.	t the precinct boundaries must be
Attachments: 1. List of precinct	changes and precinct n	naps.	
#==#=========	=======================================		
	1.	:	
Recommended Charmaini	Departme	nt Director or DR. ARTHUR ANDERSON,	Date SUPERVISOR OF ELECTIONS
Approved By:	Aggietant	County Administrator	11/24/08
	Assistant	County Administrator	Date

II. FISCAL IMPACT ANALYSIS

A.	A. Five Year Summary of Fiscal Impact:									
Cal Ope Ope is i	cal Years pital Expenditures erating Costs erating Revenues tem Included In Curre dget Account No.: Repo	Fund	Yes		20 Object	20 				
B.	Recommended Sou	rces of Fund	ds/Summary	of Fiscal Im _l	pact:					
III. REVIEW COMMENTS										
A.	OFMB Fiscal and/or No fiscal un		ministration	Comments:						
В.	UMATURITU OFMB 11-18-08 INIGIOR Legal Sufficiency:	11.19.08	Contrac	t Administra	every //	120/08				
c.	Assistant Count Other Department F	()	<u> </u>							
	Department Dir	ector								

REVISED 02/92 ADM FORM 01 (THIS SUMMARY IS NOT TO BE USED AS A BASIS FOR PAYMENT.)

PRECINCT BOUNDARY CHANGES SUBMITTED TO THE BOARD OF COUNTY COMMISSIONERS

PRECINCT BOUNDARY CHANGES – DUE TO MUNICIPAL ANNEXATIONS (NO CHANGE IN LEGAL DESCRIPTION)

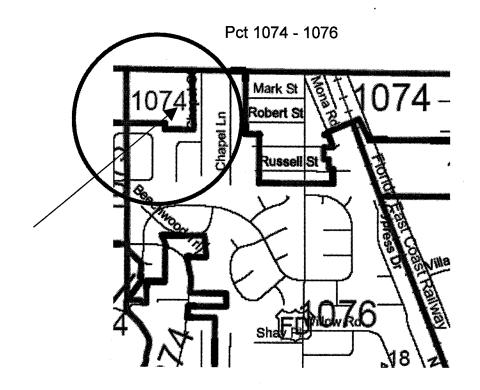
1074 - 1076 - 1140 - 1158 - 2044 - 2045 - 2048 - 2049 - 2054 - 2100 - 2120 - 2122 - 30103011 - 3012 - 3022

(16 PRECINCTS)

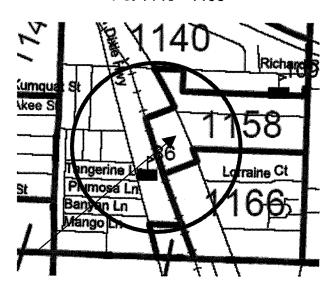
<u>NEW PRECINCT – DUE TO MUNICIPAL ANNEXATIONS</u>

2053

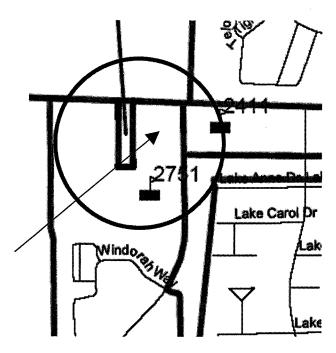
(1 PRECINCT)



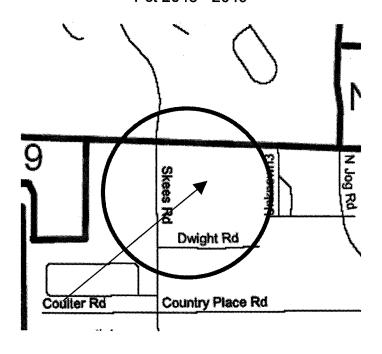
Pct 1140 - 1158



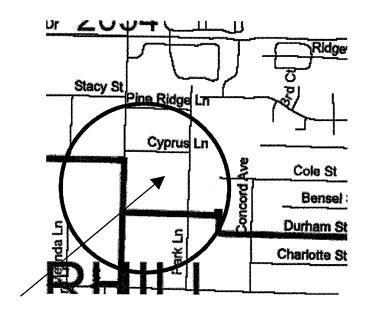
Pct 2044 - 2045



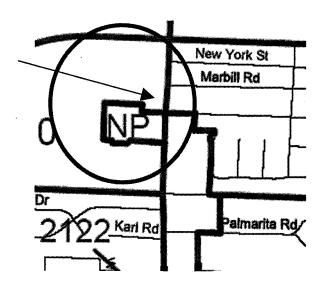
Pct 2048 - 2049



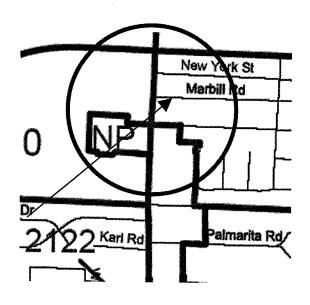
Pct 2054 - 2053



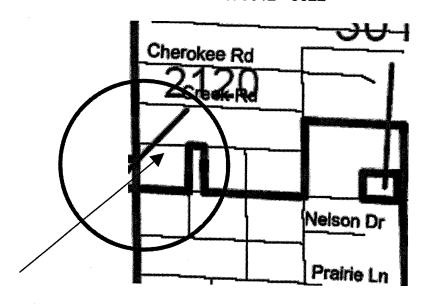
Pct 2100-NP



Pct 3010-3011



Pct 3012 - 3022



Pct 2120-2122

