#### PALM BEACH COUNTY

### BOARD OF COUNTY COMMISSIONERS

### AGENDA ITEM SUMMARY

Meeting Date: 02/01/2011		[X] Consent [ ] Ordinance	[]Regular []Public Hearing
Department	Supervisor of Ele		<b>.</b> .
Submitted By:	Administration/S	Supervisor of Elections	
Submitted For:	Susan Bucher,	Supervisor of Elections	
=======================================	=======================================	I. EXECUTIVE BRIEF	=======================================
Motion and Title: Susan Bucher, Supe	Staff recommend ervisor of Elections,	s motion to approve: Preci , as required by section 101.0	nct boundary changes submitted b 001(1), Florida Statutes
	ct boundary change	es as indicated. <u>Countywide</u>	(LSJ)
precincts due to reas	sons indicated on a	ecinct legal descriptions/pred attached list. Copies of the le isor of Elections upon reques	gal descriptions for these precincts
Please note that sec approved by a major	tion 101.001(1), Flo ity of the County C	orida Statutes, requires that t ommissioners.	he precinct boundaries must be
<b>Attachments:</b> 1. List of precinct cha 2. Precinct Maps sho	anges owing the areas affo	ected	
Recommended by		n Buchon ent Director upervisor of elections	1   5   1   . Date
Approved By:	M/W/U Assistan	t County Administrator	Date

### II. FISCAL IMPACT ANALYSIS

A.	Five Year Summary	of Fiscal In	npact:			
Ca Op Op Is I	cal Years pital Expenditures erating Costs erating Revenues tem Included In Curr dget Account No.: Rep		Agency	20 <u>13</u>  No Org	20 <u>박</u>   Object	20 <u>15</u> —— ——
В.	Recommended So	urces of Fur	nds/Summa	ry of Fiscal Ir	mpact:	
Α.	OFMB Fiscal and/o		REVIEW CO			
(	Vo fiscal imp	oct	ummstratio	on Comments	<b>:</b>	
В.	OF MB Legal Sufficiency:	1/13/201	Contr	act Administr	pull fration	1)/4/)/
	Reon A	y Attorney				
C.	Other Department F	Review:				
	Department Dir	ector				

REVISED 02/92 ADM FORM 01 (THIS SUMMARY IS NOT TO BE USED AS A BASIS FOR PAYMENT.)

## PRECINCT BOUNDARY CHANGES SUBMITTED TO THE BOARD OF COUNTY COMMISSIONERS

## PRECINCT BOUNDARY CHANGES – DUE TO MUNICIPAL ANNEXATIONS (NO CHANGE IN LEGAL DESCRIPTION)

1040 - 1034 - 1140 - 1141 - 1170 - 3012 - 3042 - 3044 - 7010 - 5062

(11 PRECINCTS)

### **NEW PRECINCT – DUE TO ANNEXATION**

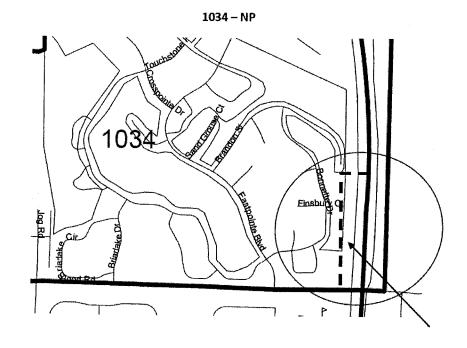
1145

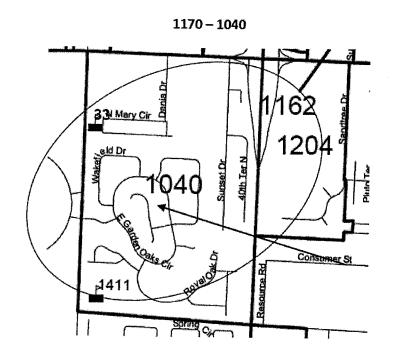
(1 PRECINCT)

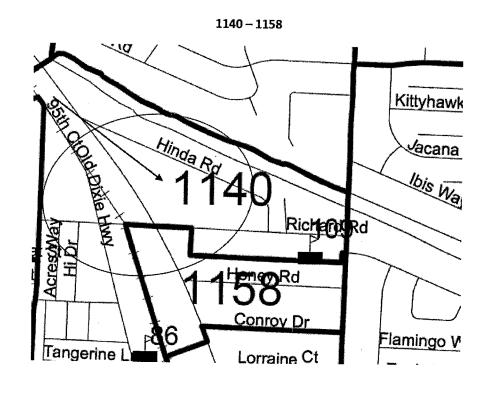
# PRECINCT BOUNDARY CHANGES – DUE TO MUNICIPAL ANNEXATIONS (CHANGE IN LEGAL DESCRIPTION)

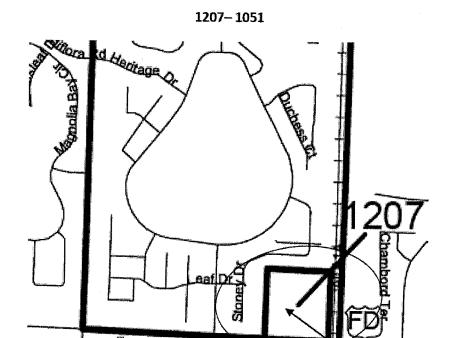
1051 - 1158 - 1207 - 2144 - 2146 - 3022 - 3050 - 3052 - 3054 - 3056 - 5060 - 7015

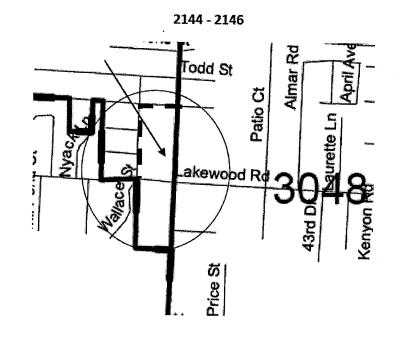
(12 PRECINCTS)

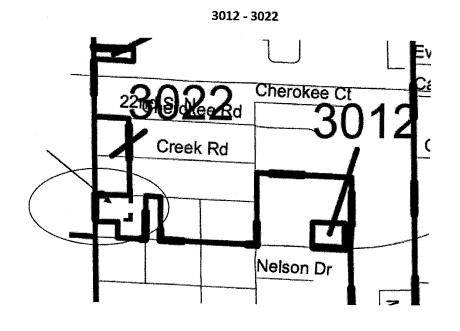




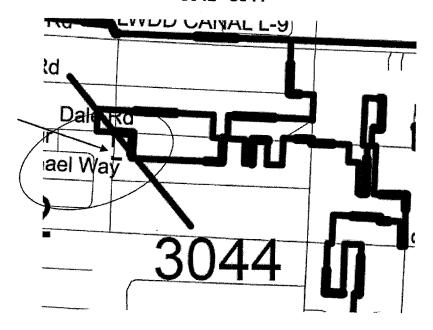




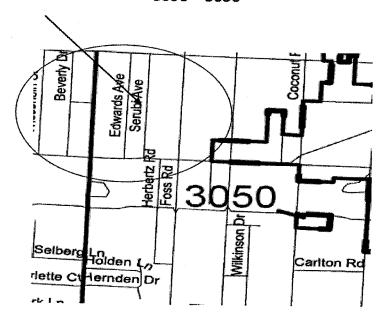




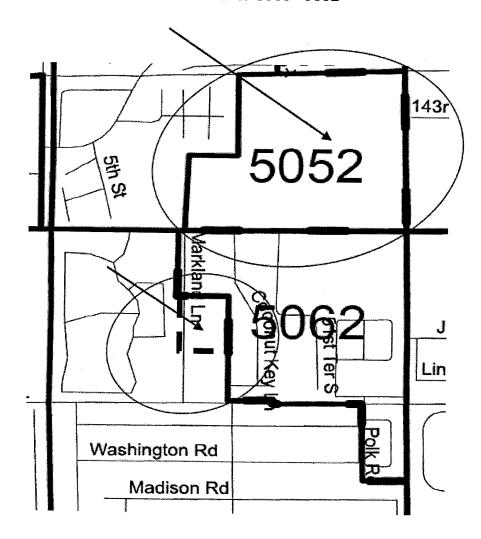
3042 - 3044



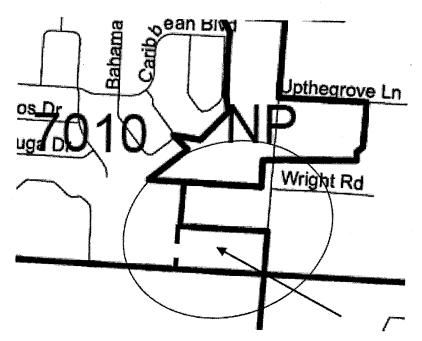
3056 - 3050



5052 - 5062 & 5060 - 5062







1141 – 1145 (New Precinct)

