Agenda Item #: 3-C-10

PALM BEACH COUNTY **BOARD OF COUNTY COMMISSIONERS** AGENDA ITEM SUMMARY

Meeting Date: September 11, 2012 [x] Regular Consent [] **Public Hearing** Workshop

Department:

Submitted By: **Engineering & Public Works Department**

Submitted For: **Roadway Production Division**

I. EXECUTIVE BRIEF

Motion and Title: Staff recommends motion to approve:

- Supplemental Agreement No. 2 (Agreement) to project agreement 2011904 in the amount of \$89,608.60 with Last Devenport, Inc. (LDI), for professional services for the Garden Road Culvert project (Project); and
- A Budget Transfer of \$134,421 in the Road Impact Fee Fund Zone 1 from Reserves to Garden Road Culvert.

Approval of this Agreement will provide the professional services necessary for the preparation of design plans and construction bid documents for the LDI is a Palm Beach County company and is a certified Small Business Enterprise (SBE). The SBE goal for the Project is 15%. The SBE participation committed for this Project by LDI is 96.0%.

District 7 (MRE)

Background and Justification: On June 16, 2011, the Deputy County Engineer approved project agreement 2011904 with LDI to provide professional services required for the preparation of design plans and construction bid documents for the replacement of an existing bridge with an appropriately sized culvert for the Project. Palm Beach County now desires LDI to finalize the design plans and construction bid documents for the Project as detailed in Exhibit "A" of the attached Agreement. The fee, as detailed in Exhibit "B" of the attached Agreement, has been negotiated as just and reasonable compensation as follows:

| Basic Services (Lump Sum) | \$76,933.07 | (Roadway Analysis and Plans, Permits, Utility). |
|---|----------------------------|--|
| Reimbursable Expenses (Not to Exceed) Optional Services (Not to Exceed) | \$ 7,274.00 \$ 5,401.53 | (Survey, Reprographics). (Testing, Post Design). |
| Total: | \$89,608.60 | |

After reviewing the attached Agreement and finding it in proper order, staff recommends the Board's approval.

Attachments:

- 1. Location Map
- 2. Supplemental Agreement with Exhibits "A", "B", "C", "D" and Certificate of Insurance (2)
- 3. Project Work Schedule
- 4. Budget Transfer

II. FISCAL IMPACT ANALYSIS

A. Five Year Summary of Fiscal Impact:

| Fiscal Years | 2012 | 2013 | 2014 | 2015 | 2016 |
|-------------------------|------------------|------|------|------|------|
| Capital Expenditures | \$134,421 | -0- | -0- | -0- | -0- |
| Operating Costs | -0- | -0- | -0- | -0- | -0- |
| External Revenues | -0- | -0- | -0- | -0- | -0- |
| Program Income (County) | -0- | -0- | -0- | -0- | -0- |
| In-Kind Match (County) | -0- | -0- | -0- | -0- | -0- |
| NET FISCAL IMPACT | \$134,421 | -0- | -0- | -0- | -0- |
| # ADDITIONAL FTE | | | | | |
| POSITIONS (Cumulative) | | | | | |

Is Item Included in Current Budget?

Yes

No X

Budget Account No:

Fund 3501

Dept 361

Unit 1347

Object 6505

Recommended Sources of Funds/Summary of Fiscal Impact:

Road Impact Fee Zone 1 Fund Garden Road Culvert

| Consultant | Authorization | -Basic Se | | 76,933.07 |
|------------|---------------|---------------|----------|-----------------|
| | | -Reimbursa | ables | \$ 7,274.00 |
| | | -Optional | Services | \$ 5,401.53 |
| | Total Au | ıthorization | | \$ 89,608.60 |
| | Continge | ency | | \$ 17,922.00 |
| | Staff Co | osts | | |
| | -Ro | badway Produc | ction | \$ 17,925.00 |
| | -T: | raffic | | \$ 8,965.00 |

Fiscal Impact

\$134,420.60

C. Departmental Fiscal Review:

III. REVIEW COMMENTS

A. OFMB Fiscal/and/or Contract Dev. and Control Comments:

Contract Dev. and Control

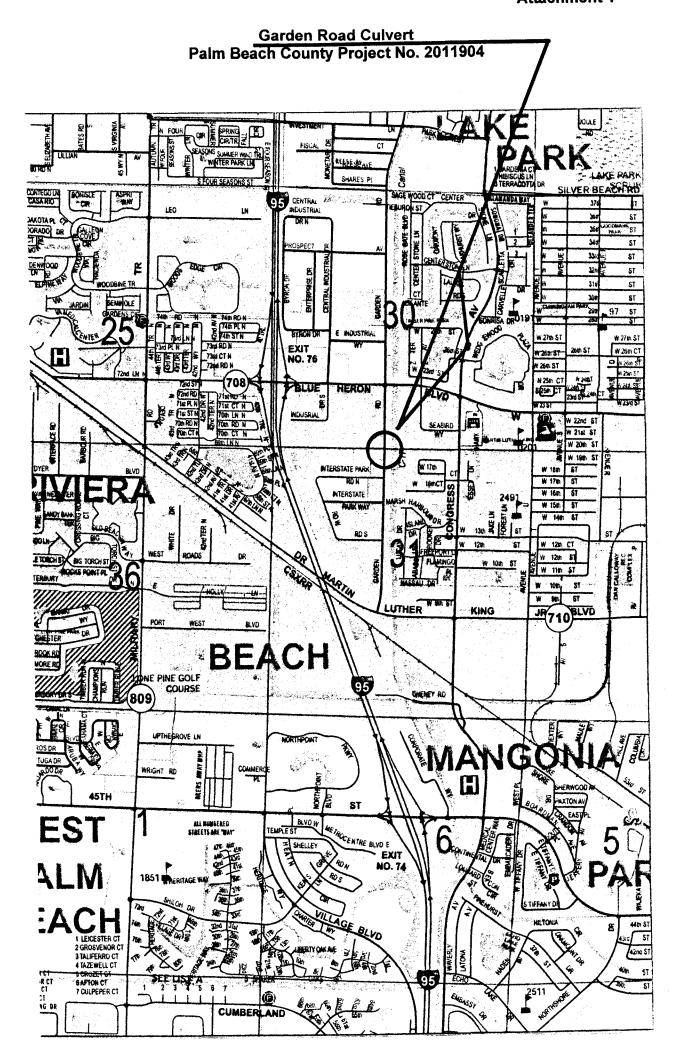
This amendment complies with

our review requirements.

B. Approved as to Form and Legal Sufficiency:

Assistant County Attorney

C. Other Department Review:



ATTACHMENT 2

SUPPLEMENTAL AGREEMENT BETWEEN

PALM BEACH COUNTY AND LAST DEVENPORT, INC.

FOR PROFESSIONAL ENGINEERING SERVICES ON GARDEN ROAD CULVERT

PROJECT NO.: 2011904 PALM BEACH COUNTY, FLORIDA

THIS Supplemental Agreement No. 2, made and entered into this day of

2012 by and between Palm Beach County, hereinafter COUNTY, and,

Last Devenport, Inc., a Florida Corporation with an address of 1860 Old Okeechobee Road,

Suite 504, West Palm Beach, Florida 33409, hereinafter CONSULTANT.

WITNESSETH

WHEREAS, on June 16, 2011, the COUNTY and CONSULTANT entered into a Work Task Order issued under the Annual Civil Agreement dated April 20, 2010 (R2010-0592), to provide professional engineering services required for the design of Garden Road Culvert, Palm Beach County, Florida (hereinafter PROJECT); and.

WHEREAS, the COUNTY now desires for the CONSULTANT to prepare design plans and construction bid documents for the PROJECT; and

WHEREAS, the following fee has been negotiated as just and reasonable compensation for these professional services to be performed by the CONSULTANT:

RE: Gardens Road Bridge - Culvert Project No. 2011904

Basic Services in a lump sum fee of \$76,933.07;

Reimbursable Services (Not to Exceed) \$7,274.00;

Optional Services (Not to Exceed) \$5,401.53;

Totaling \$89,608.60

NOW, THEREFORE, THIS INDENTURE WITNESSETH: That for and in consideration of the mutual benefits to flow from each to the other, the parties hereto agree as follows:

- 1. The **CONSULTANT** agrees to provide professional services as described in Exhibit "A" of the Agreement known as "SCOPE OF WORK & FEE".
- 2. The **CONSULTANT** agrees to "CERTIFICATION" statements as described in Exhibit "B" of the Agreement.
- 3. The **CONSULTANT** agrees to Small Business Enterprise (SBE) Participation, described in Exhibit "C" of the Agreement.
- 4. The **CONSULTANT** has provided sub-consultant Letters of Intent to perform as an SBE as described in Exhibit "D" of the Authorization.
- 5. The **COUNTY** agrees to pay the **CONSULTANT** a fee of Eighty-Nine Thousand Six Hundred Eight Dollars and Sixty Cents (\$89,608.60).
- The CONSULTANT agrees to indemnify, defend and hold harmless the COUNTY against all claims that may arise as a result of negligence, wrongdoing, misconduct or want of care by the CONSULTANT.

Except as hereby amended, changed or modified, all other terms and conditions of the original Agreement dated **April 20, 2010 (R2010-0592)**, and;

Supplements and Amendments thereto, shall remain in full force and effect.

RE: Gardens Road Bridge - Culvert Project No. 2011904

IN WITNESS WHEREOF, the parties hereto have made and executed this Supplemental Agreement as of the day and year first above written.

| OWNER: | CONSULTANT: |
|---|---|
| Palm Beach County, Florida, a Political Subdivision of the State of Florida | Last Devenport, Inc. a Florida Corporation |
| BOARD OF COUNTY COMMISSIONERS | |
| BY: Shelley Vana, Chair | BY: W. Ronald W. Last, P.E. President |
| ATTEST: Sharon R. Bock, Clerk & Comptroller Circuit Court | CORPORATE SEAL |
| BY: Deputy Clerk | WITNESS: |
| | BY: Lin Martin |
| SEAL | |
| APPROVED AS TO TERMS AND CONDITIONS: | <u>Lisa Martin</u> (Printed Name) |
| BY: My Sur ye | BY: Molly Brown |
| APPROVED AS TO FORM & LEGAL SUFFICIENCY: | Molly Brown (Printed Name) |
| County Attorney | |

EXHIBIT "A"



Garden Road from

Interstate Park Road North to Blue Heron Boulevard

PBC Proj No. 2011904

EXHIBIT "A"

SCOPE OF SERVICES

A. General

LDi proposes to provide professional services required for the proposed roadway improvements for Garden Road from Interstate Park Road North to Blue Heron Boulevard in Palm Beach County, Florida. Improvements will include:

- Improvements from approximately STA 14+00 to STA 33+00
- 45 mph design speed
- 2 11' lanes, 1 12' middle (left turn) lane, and 4' paved shoulder with appropriate tapers
- 3' paved shoulder adjacent to Type F curb and gutter with guardrail at culvert crossing
- Provide left turn with appropriate taper at an unnamed road immediately north of the proposed culvert
- Extend middle (left turn) lane north from unnamed road to connect to existing left turn lane for Blue Heron Boulevard approximately STA. 27+00
- Mill, resurface and provide 4' paved shoulders from STA. 27+00 to Blue Heron Boulevard, approximately STA. 33+00

Plans will be prepared in accordance with the latest standards of Palm Beach County as described in the Thoroughfare Roadway Design Procedures dated February 2006 as

amended for this assignment, and the Florida Department of Transportation Plans Preparation Manual and FDOT Manual of Uniform Minimum Standard for Design, Construction and Maintenance for Streets and Highways, 2007 (Florida Greenbook.) All plans will be prepared on 11" x 17" paper at 40 scale.

LDi will provide the following basic and optional, services using sub-consultants for the reimbursable services, subject to approval by Palm Beach County:

A. Basic Services

- 1. 35% Submittal
- 2. 65% Submittal
- 3. 96% Submittal
- 4. 100% Submittal
- 5. Final Submittal
- 6. Meetings

B. Basic Services

1. 35% Submittal

These services refer to the following packages:

- Initial Utility Contact Plan
- Typical section package / Master plan
- 35% Design Plans Submittal

<u>Initial Utility Contact Plans</u> – includes the preparation of plan and profile sheets showing the survey base line stations, intersecting side street names, existing profile and above ground utilities. These plans will be developed at a scale of 1"= 40' on the aerial photographs for submittal to the utility companies that have facilities along the project corridor.

<u>Typical Section package / Master plan</u>, is the preparation of the typical section and a red-lined master plan on the 1" = 40' aerials showing all proposed turn lanes and roadway geometrics. In order to expedite the design process, typical section and master plan will be submitted at the same time.

The 35% Design Plans submittal will include:

- 1. Title Sheet
- 2. Approved Typical Section
- 3. Preliminary Drainage Map
- 4. Preliminary Geometrics
- 5. Benchmarks, References and Sectional Corners
- 6. Right of Way Lines, baseline of Survey and Centerline of Construction
- 7. Preliminary Drainage Design
- 8. Preliminary Profile Grade Lines
- 9. Existing Drainage
- 10. Existing Intersection Profiles
- 11. Existing Cross Sections
- 12. List of Required Permits

2. 65% Submittal

These services refer to the following packages:

- Utility Pothole Coordination Plans
- First Utility Coordination Meeting
- 65% Design Plans Submittal
- Permit Packages

The Utility Coordination will precede/accompany the 65% submittal. These tasks shall be done in accordance with the Appendix A of the Palm Beach County Thoroughfare Roadway Design Procedures. PBC utility department will designate and survey their utility lines within the corridor. The utility providers will expose their utility lines.

The 65% Design Plans submittal will include:

- 1. Review comments for the 35% submittal addressed
- 2. Summary of Quantities (items only)
- 3. Drainage Design Computations
- 4. Proposed Drainage in Plan
- 5. Final Geometrics
- 6. Geometric computation book
- 7. Final Profiles
- 8. Limits of Construction
- 9. Intersection Profile Sheet
- 10. Proposed Cross Sections
- 11. Existing Utilities
- 12. Special Detail Sheets
- 13. Preliminary Signing and Pavement Marking Plans

<u>Permit Packages</u> – includes the application for all applicable permits. A drainage application will be prepared and processed through the South Florida Water Management District as a No Notice Permit for roadway improvement approvals.

3. 96% Submittal

These services refer to the following packages:

- Utility Conflict Resolution Plans and Meetings
- 96% Design Plans Submittal

<u>Utility Conflict Resolution Plans and Meetings</u> is the utility coordination prior to the 96% submittal. These tasks shall be done in accordance with the Appendix A of the Palm Beach County Thoroughfare Roadway Design Procedures.

The 96% Design Plans submittal will include:

- 1. Review comments for the 65% submittal addressed
- 2. Special Provisions for Construction Specification
- 3. Summary of Quantities Sheet
- 4. Utilities on Plan and Profile
- 5. Drainage on Drainage Map and Plan and Profile Sheets, including drainage structures
- 6. Signing and Pavement Marking Plans
- 7. Special Detail Sheets
- 8. Cross Sections
- 9. Quantity Computation Book
- 10. Engineer's Cost Estimate

4. 100% Submittal

These services refer to the following packages:

- Final Utility Coordination Meeting
- 100% Design Plans Submittal

<u>Utility Coordination</u> – involves coordination prior to the 100% submittal. These tasks shall be done in accordance with the Appendix A of the Palm Beach County Thoroughfare Roadway Design Procedures.

The 100% Design Plan submittal will include:

- 1. Review comments for the 96% submittal addressed
- 2. All Permits Received

5. Final Submittal

This submittal shall be done in accordance with the Palm Beach County Thoroughfare Roadway Design Procedures.

6. Meetings

A representative from LDi and subconsultants as specified will attend the meetings as listed in the attached fee proposal.

C. Reimbursable Services

1. Field Survey

A Control Survey will be performed to establish the primary sectional and right-of-way control throughout the project limits. The survey control will be tied to the Florida State Plane Coordinate System using the County's most recent published adjustment. A baseline will be set with points at 100-foot intervals along the project alignment to provide control for the proposed roadway improvements.

A vertical control survey will be performed within the project limits to establish bench marks at a maximum of 1000-foot intervals as required by Palm Beach County. All elevations shall be referenced to NAVD 1988.

A Design Survey will be performed with topography located to 25 feet outside of the right-of-way lines. This will include all above ground utility locations. Survey limits will include STA. 14+00 (Interstate Park Road North) to STA. 33+00 (Blue Heron Boulevard), including an unnamed road north of the proposed culvert.

2. Printing

The costs for such printing will be billed to the County as shown on the fee proposal. CADD files will be submitted with the final submittal.

3. <u>Permit Fees</u> shall be billed to the County per the governing agency fee schedule.

D. Optional Services

1. Geotechnical Exploration

Tierra South Florida, Inc. will provide geotechnical exploration per their proposal.

2. Post Design

LDi will provide post design services in accordance with Project Activity 3, see attached.

| | ESTIMAT | E OF WORK EF | FORT AND COS | T - PRIME COM | ISULTANT | |
|--------------------------------|------------------|------------------|---------------------|----------------|-------------------------|-----------------------|
| Name of Project | Garden Road Wide | ening | | | Consultant Name | LDi |
| County | Palm Beach | | | | Consultant No. | 12-015 |
| PBC Proj No. | 2011904 | | | | Date | 6/21/2012 |
| Staff Classification | Project Manager | Project Engineer | CADD Technician | SH By Activity | Salary Cost By Activity | Average Rate Per Task |
| Roadway Analysis | 72 | 128 | 10 | 210 | \$7,996.60 | \$ 38.08 |
| 5. Roadway Plans | 48 | 108 | 70 | 226 | \$7,604.80 | \$ 33.65 |
| 6. Drainage Analysis | 12 | 40 | 20 | 72 | \$2,410.40 | \$ 33.48 |
| 7. Utilities | 5 | 20 | 35 | 60 | \$1,746.50 | \$ 29.11 |
| 8. Environmental Permits | 16 | 40 | 20 | √ 76 | \$2,595.20 | \$ 34.15 |
| 19. Signing & Marking Analysis | 6 | 14 | 34 | ∨ 54 | \$1,561.30 | \$ 28.91 |
| 20. Signing & Marking Plans | 8 | 20 | 36 | √ 64 | \$1,908.60 | \$ 29.82 |
| Total Staff Hours | → 167 | → 370 | 225 | 762 | | |
| Total Staff Cost | → \$7,715.40 | \$12,820.50 | → \$5,287.50 | | \$25,823.40 | \$ 28.40 |

| SALARY RELATED COSTS: | | \$25,823.40 |
|------------------------|----------------|-------------|
| OVERHEAD: | 166.00% | \$42,866.84 |
| SUBTOTAL | | \$68,690.24 |
| OPERATING MARGIN: | 12.00% | \$8,242.83 |
| TOTA LAST DEVENPORT FI | E | \$76,933.07 |

| BASIC SERVICES | 3 | |
|--------------------|-----------------------------|-------------------------|
| | LDi | \$76,933.07 |
| | Total Basic Services | > \$76,933.01 |
| Reimbursab | les | |
| | LDi | \$474.00 |
| | Brown & Phillips | > \$ 6,800.00 |
| | Total Reimbursable Services | \$7,274.00 |
| Optional Services | | 2, 20,004.5 |
| • | LDi | \$3,991.5 |
| | Tierra South Florida | \$1,410.0 |
| Total Optional Ser | vices | \$5,401.5 |
| GRAND TOTAL | | \$89,608.60 |

~ + 2.98 nuitaplie

| Task No. | Task | Units | No of Units | Hours/ Unit | Total Hours | Comments |
|-------------|---|----------|----------------|----------------|----------------|---------------------------|
| 4.4 | Horizontal/Vertical Master Design Files | LS | 1 | 80 | 80 | 1/3 mile total length |
| 4.5 | Cross Section Design Files | LS | 1 | 72 | 72 | 100' sections |
| 4.10 | Computation Book & Quantities | LS | 1 | 28 | 28 | |
| 4.11 | Cost Estimate | LS | 1 | 18 | 18 | |
| | Roadway An | alysis T | echnical | Subtotal | 198 | |
| 4.14 | Field Reviews | LS | 2 | 3 | 6 | |
| 4.15 | Technical Meetings | LS | 2 | 3 | 6 | 2 review meeting with PBC |
| | Roadway Analys | is Nont | echnical | Subtotal | √12 | |
| 4.19 | Coordination | LS | % | 0%\ | 0 | |
| | 4 | Roadw | ay Analy | sis Total | 210 | |

Project Activity 5: Roadway Plans

Estimator:

Garden Road Widening

| Task No. | Task | Scale | Units | No. of Units | Hours/ Unit | No. of Sheets | Total Hours | Comments |
|------------------------|---|-------|----------|-----------------|----------------|------------------|------------------|--|
| 5.1 | Key Sheet | | Sheet | 1 | 6 | 1 | 6 | |
| 5.2 | Summary of Pay Items Including Quantity Input | | Sheet | 1 | 8 | 1 | 8 | |
| 5.5 | Typical Section Sheets | | Sheet | 3 | 6 | 1 | 18 | 3 typical sections, 2 sheets - includes M.O.T. typical section |
| 5.6 | General Notes/Pay Item Notes | | Sheet | 1 | 8 | 1 | 8 | |
| 5.7 | Summary of Quantities | | Sheet | 1 | 12 | 1 | 12 | |
| 5.13 | Plan/Profile Sheet | | Sheet | 3 | 40 | 3 | 120 | 3 sheets |
| 5.20 | Intersection Layout Details | | Sheet | 1 | 30 | 1 | 30 | |
| 5.21 | Miscellaneous Detail Sheets | | Sheet | 1 | 20 | 1 | 20 | drainage structure details |
| 5.37 | SWPPP | | Sheet | 1 | 4 | 1 | 4 | |
| | | Roadw | ay Plans | Technica | l Subtotal | 11 | [∨] 226 | |
| 5.42 | Supervision | | LS | % | 0% | | 0 | |
| 5. Roadway Plans Total | | | | | | | 226 | |

Exhibit "A" - Page 8 of 22

Project Activity 6: Drainage Analysis

Estimator:

Garden Road Widening

| Task No. | Task | Units | No of Units | Hours/ Unit | Total Hours | Comments |
|-------------|-------------------------|----------------------------------|----------------|----------------|----------------|--|
| 6.3 | Design of Cross Drains | EA | 1 | 12 | 12 | |
| 6.9 | Design of Storm Drains | EA | 1 | 30 | 30 | |
| 6.11 | French Drain Systems | Per 1000 Feet of French Drain | 1 | 16 | 16 | |
| 6.16 | Cost Estimate | LS | 1 | 8 | 8 | |
| 6.18 | Other Drainage Analysis | LS | 1 | 0 | 0 | analyze existing water management system |
| | | Drainage Analysis T | echnical | Subtotal | V 66 | |
| 6.20 | Technical Meetings | LS | 2 | 3 | 6 | 1 person; 2 meetings |
| | Drai | √ 6 | | | | |
| 6.24 | Coordination | LS | % | 0% | 0 | |
| | | √72 | | | | |

Exhibit "A" - Page 9 of 2

0

| Task No. | Task | Units | No of Units | Hours/ Unit | Total Hours | Comments |
|-------------|--|-------|----------------|----------------|-------------|--|
| 7.2 | Identify Existing UAO(s) | LS | 5 | 2 | 10 | |
| 7.5 | Preliminary Utility Meeting | LS | 1 | 3 | 3 | |
| 7.6 | Individual/Field Meetings | LS | 1 | 4 | 4 | |
| 7.7 | Collect and Review Plans and Data from UAO(s) | LS | 1 | 16 | 16 | |
| 7.9 | Utility Design Meeting | LS | 1 | 6 | 6 | |
| 7.10 | Review Utility Markups and Work Schedules, and Processing of Schedules and Agreements | LS | 5 | 3 | 15 | |
| 7.11 | Utility Coordination/Followup | LS | 1 | 6 | 6 | provide assistance to PBC Utility office to the budgeted hrs limit |
| | | | 7. Ut | ilities Total | 60 | |

Exhibit "A" - Page 10 of 2

Updated 080818

| Task No. | Task | Units | No. of Units | Hours/ Units | Total Hours | Comments |
|-------------|--|-----------|-----------------|-----------------|----------------|-----------------------|
| 8.1 | Preliminary Project Research | LS | 1 | 24 | 24 | |
| 8.2 | Complete Permit Involvement Form | LS | 1 | 6 | 6 | |
| 8.5 | Complete And Submit All Required Permit Applications | LS | 1 | 40 | 40 | SFWMD - 40 hrs |
| 8.15 | Other Environmental Permits | LS | 1 | 0 | 0 | |
| | Environmental Permits, Compliance and Cle | arances 1 | echnical | Subtotal | V 70 | |
| 8.16 | Technical Meetings | LS | 3 | 2 | 6 | 3 meetings - 1 person |
| | Environmental Permits, Compliance and Clearar | ∨6 | | | | |
| 8.19 | Coordination | LS | % | 0% | 0 | |
| | 8. Environmental Permits, Compl | ance and | Clearan | ces Total | V 76 | |

Project Activity 19: Signing and Pavement Marking Analysis

Estimator:

Garden Road Widening

| Task No. | Task | Units | No. of Units | Hours/ Units | Total Hours | Comments |
|-------------|-----------------------------------|----------|-----------------|-----------------|----------------|----------------------|
| 19.3 | Reference and Master Design File | LS | 1 | 40 | 40 | |
| 19.7 | Quantities | LS | 5 | 2 | 10 | assume 3 plan sheets |
| 19.9 | Cost Estimate | LS | 1 | 4 | 4 | |
| | Signing and Pavement Marking Ana | lysis Te | chnical | Subtotal | 54 | |
| 19.13 | Technical Meetings | LS | 0 | 0 | 0 | |
| Sign | ning and Pavement Marking Analysi | s Nonte | chnical | Subtotal | 0 | |
| 19.17 | Coordination | LS | % | 0% | 0 | |
| | 19. Signing and Pavemen | Markin | g Analy | sis Total | V 54 | |

Project Activity 20: Signing and Pavement Marking Plans

Estimator:

Garden Road Widening

| Task No. | Task | Scale | Units | No of Units | Hours/ Unit | No. of Sheets | Total Hours | Comments |
|-------------|---|-------|-------|----------------|----------------|------------------|----------------|----------|
| 20.1 | Key Sheet | | Sheet | 1 | 4 | 1 | 4 | |
| 20.2 | Summary of Pay Items Including CES Input | | LS | 1 | 8 | 1 | 8 | |
| 20.3 | Tabulation of Quantities | | Sheet | 1 | 12 | . 1 | 12 | |
| 20.4 | General Notes/Pay Item Notes | | Sheet | 1 | 4 | 1 | 4 | |
| 20.6 | Plan Sheet | | Sheet | 3 | 12 | 3 | 36 | |
| | Signing and Pavement Marking Plans Technical Subtotal | | | | | | √ 64 | |
| 20.15 | Supervision | | LS | % | 0% | | 0 | |
| | 20. Signing and Pavement Marking Plans Total | | | | | | ∼ 64 | |

Project Activity R: LDi Reimbursable

Estimator:

Garden Road Widening

| Task No. | Task | Units | No. of Units | Unit | Total Hours | Comments |
|-------------|------------------|-------|-----------------|--------------|-----------------|---------------------------------|
| R.1.a | Prints 24" X 36" | LS | 220 | \$1.50 | × \$330.00 | Agency submittals |
| R.1.b | Prints 11" X 17" | LS | 220 | \$0.20 | \$44.00 | PBC submittals |
| R.2 | SFWMD Permit Fee | LS | 1 | \$100.00 | \$100.00 | SFWMD No Notice Application Fee |
| | | R. | Reimbu | rsable Total | \$474.00 | , |

ESTIMATE OF WORK EFFORT AND COST - PRIME CONSULTANT

Consultant Name

LDi

LDi

\$3,991.53

\$1,339.80 SALARY RELATED COSTS: 166.00% > \$2,224.07 OVERHEAD: **\$3,563.87** SUBTOTAL: \$427.66 V 12.00% OPERATING MARGIN: \$3,991.53 TOTA LAST DEVENPORT FEE

- 2 98 muldipli

Total Optional Services

Exhibit "A" - Page 15 of 22

Project Activity 3: Project Optional Tasks

| Estima | | | | | | Garden Road Widening |
|-------------|-----------------------------|----------|----------------|-----------------|-------------|---|
| Task No. | Task | Units | No of Units | (Hours/ Unit | Total. | Comments of |
| 3.1.12 | Web Site | LS | 1 | 0 | 0 | |
| 3. 1 | 3.1 Public Involvement § | Suptotal | r ij jaliji. | | , O, | |
| 3.8 | Post Design Services | LS | 20 | 1 | 20 | Post design services up to the hourly limit |
| 3.10 | Other Project General Tasks | LS | 12 | 1 \ | 12 | 1.5 hr/month for 13 months for general project coordination, phone calles & emails with PBC |
| | | | | E LA | A PROPERTY. | |

Mr. Ronald Last Last Devenport, Inc. 1860 Old Okeechobee Road Suite 504 West Palm Beach, FL 33409

Re: Garden Road Turn Lane Roadway Design Survey

Dear Mr. Last:

Thank you for the opportunity to provide you with the following services for the subject site. This proposal is based on documentation and information provided by your office. The scope of services is as follows:

SCOPE OF SERVICES

I. HORIZONTAL PROJECT NETWORK CONTROL

Using the survey previously prepared by this office (Project 11-025) and the information supplied by Palm Beach County, we will establish the Right-of-Way for Garden Road. A traverse will be run through the route and all found monumentation will be tied in. The survey will be oriented to Palm Beach County horizontal control (NAD 83/90 Adjustment). The Palm Beach County Survey Department will supply all the sectional control information along the proposed route.

The limits of the survey are shown on Attachment 'B'.

II. VERTICAL PROJECT NETWORK CONTROL

A level run will be performed along the route using the existing Palm Beach County benchmarks (NAVD 1988). Benchmarks will be set along the route, not exceeding 600 feet apart, so that we will have at least one benchmark per plan sheet. All benchmarks will be set outside of the proposed right of way.

III. BASELINE LAYOUT

We will lay out the baseline at 100-foot intervals setting appropriate points at each station. The baseline will be laid out within the limits of the 1,900 foot route. These baseline points will be used in the topographic and cross section phase to locate features and facilitate checks.

IV. REFERENCE POINTS

We will reference the baseline at intervals not exceeding 1400 feet along the route. These points will be used to replace disturbed baseline stations. We propose to set two references.

V. SECTION TIES AND PROPERTY TIES

We will tie in section corners and property corners along the route to check the present alignment of Garden Road. We will try to locate as many corners as possible to positively establish the current right of ways.

Exhibit "A" - Page 18 of 22

Last June 26, 2012 Page 2

VI. TOPOGRAPHY

A topographic survey will be performed along the route. This survey will tie in all visible features such as, but not limited to, signs, light poles, guardrails, utilities, walks, edge of pavement, curbing, drainage structures, trees, etc. These locations will show all features within the corridor from right of way to right of way extending to 10 feet outside the proposed right of way if provided.

VII. CROSS SECTIONS

Cross sections will be done along the route at 100-foot intervals. These cross sections will cover the roadway to the right of way lines and extend to 25 feet outside of the right of way.

VIII. ASBUILTS

We will attempt to get asbuilt information on all the pipes leading out of any storm or sanitary sewer structures found. We will show invert elevations, pipe sizes and materials for all pipes located including outfall pipes.

IX. CLOSURE

A drawing will be produced which will show all the features located. We propose to provide Last Devenport, Inc. with an AutoCAD file in the version requested. Any additional work will be done on an hourly basis as approved by you. We will perform the scope of services for a lump sum fee of \$6,800.00 (see Attachment 'A' for an hourly breakdown). Please do not hesitate to call me with any questions you might have regarding this proposal. We look forward to working with you on this project.

Sincerely,

Brown & Phillips, Inc.

John E. Phillips III, P.L.S. Principal

Accepted This _____ Day of _____, 2012

Last Devenport, Inc.

By: ______

Print Name: _____



ATTACHMENT 'A'

Garden Road Turn Lane

Type of Survey: Roadway Design

Size: 1,900'± Date: June 26, 2012


| TASK | 2 MAN CREW | CADD TECH | SURVEY TECH | PLS | COMMENTS |
|-----------------------------|---------------|-----------------|-------------------|-----------------|---|
| Meetings and Coordination | | | | | |
| Horizontal Project Network | 3 | | 3 | 2 | Establish control and right-of-way |
| /ertical Project Network | 2 | | 0.5 | | Set benchmarks along corridor |
| Baseline Layout | 1 | | | | Layout baseline at 100' intervals |
| Reference Points | 2 | | 0.5 | | Set references for two points |
| Subdivision & Property Ties | 2 | | 1 | | Tie in adjoining property corners |
| Topography | 18 | | 4 | 0.5 | Locate all above ground features including trees in R/W |
| Cross Sections | 6 | | 1 | 0.5 | At 100' intervals to 25' outside R/W |
| Asbuilts | 1 | | 0.5 | | Asbuilt storm structures |
| CADD Base Drawing | | 14 | 4 | 2 | Prepare cadd drawing |
| | | | 1 | 0.5 | |
| Total Hours: | √ 35 | , 14 | 15.5 | √ 5.5 | |
| Rate/Hour | \$110.00 | ▽\$75.00 | × \$80.00 | \$120.00 | |
| Subtotal: | \$3,850.00 | \$1,050.00 | \$1,240.00 | \$660.00 | |
| Total Labor Cost: | | | <u> </u> | <u> </u> | \$6,800. |

| Other Direct Costs: Legal Description & Sketch Prints Shipping | quantity unit each sheet cost x markup | \$450.00 \$1.50 1.20 | total \$0.00 \$0.00 \$0.00 |
|--|---|----------------------------|--|
| Total Other Direct Costs: | · | | |

\$0.00

TOTAL PRICE

\$6,800.00



_



Exhibit "A" - Page 21 of 22

June 21, 2012

TO:

Last Devenport, Inc

1860 Old Okeechobee Road., Suite 504 West Palm Beach, Florida 33409

Attention:

Mr. Ron Last, P.E, LEED AP

SUBJECT:

Borehole Permeability Tests City of Riviera Beach, Florida TSF Proposal No. 1206-218

Dear Ron:

Tierra South Florida, Inc. (TSF) is pleased to submit this proposal for performing Borehole Permeability tests (BHP) at the above reference site. This letter presents our proposed scope of services, anticipated schedule and fees for the geotechnical work.

SCOPE OF WORK

A total of two (2) Borehole Permeability tests will be performed at locations provided or approved by you.

Prior to drilling at the project site, TSF will notify the local utility companies and request that underground utilities be marked. Our experience, however, is that the utility companies will not mark privately owned utilities. Our proposal assumes that private utility lines will be located in the field by others prior to mobilization of the drill rig. TSF will recommend a utility line locating service upon request.

Upon completion of the field-testing, a report will be issued which contains the percolation test results.

SCHEDULE

TSF will proceed with the work immediately upon approval. With our present schedule, upon utility clearance, the fieldwork will take one day to complete. The written report can be submitted within a few days after completion of the field test. For our records, please sign and fax/email a copy of this proposal to our office.

2

Last Devenport, Inc Proposal No. 1206-218

COMPENSATION

The work will be billed on a unit price basis, at the unit rates shown below.

| I. | Mobilization and Project Initiation Lump Sum | > | \$ 350.00 |
|------|---|-------------|------------------|
| II. | Field Work BHP, 2 tests @ \$275.00 | \ | \$ 550.00 |
| III. | Utility/Access Coordination, Layout and Reporting Results Senior Technician 4 hours @ \$65/hour Senior Engineer 2 hour @ \$125/hr | \setminus | 260.00 250.00 |
| | TOTAL PROJECT COST: | | \$ 1,410.00 |

We appreciate the opportunity to submit this proposal and look forward to working with you on this project. If you should have any questions concerning our proposal, please contact our office.

Respectfully submitted,

TIERRA SOUTH FLORIDA, INC.

Kumer Vedula, P.E. Principal Engineer

| AUTHORIZED BY: | INVOICE TO: |
|----------------|-------------|
| Firm: | Firm: |
| Name: | Name: |
| Title: | Address: |
| | Phone #: |
| Date: | Fax #: |

EXHIBIT "B"

CERTIFICATION STATEMENTS

Exhibit "B" - Page 1 of 2

Project:

Garden Road Bridge - Culvert

Project No.: 2011904

Consultant/Annual Consultant:

Last Devenport, Inc.

TRUTH-IN-NEGOTIATION STATEMENT

By entering into this Agreement, the CONSULTANT/ANNUAL CONSULTANT certifies that the wage rates and costs used to determine the lump sum fees contained in herein are accurate, complete and current as of the date of this Agreement.

The said lump sum fees shall be adjusted to exclude any significant sums should the COUNTY determine that the lump sum fees were increased due to inaccurate, incomplete or non-current wage rates or due to inaccurate representations of fees paid to outside consultants.

The COUNTY shall exercise its right under this "Certificate" within one year following final payment.

PROHIBITION AGAINST CONTINGENT FEES STATEMENT

By entering into this Agreement the CONSULTANT/ANNUAL CONSULTANT warrants that they have not employed or retained any company or person other than a bonafide employee working solely for the CONSULTANT/ANNUAL CONSULTANT to solicit or secure this Agreement and that they have not paid or agreed to pay any person, company, corporation, individual or firm other than a bonafide employee working solely for the CONSULTANT/ANNUAL CONSULTANT, any fee, commission, percentage, gift or other consideration contingent upon or resulting from the award of making of this agreement.

PUBLIC ENTITY CRIMES STATEMENT

As provided in F.S. 287.132-133, by entering this Agreement or performing any work in furtherance hereof, the CONSULTANT/ANNUAL CONSULTANT certifies that it, its affiliates, suppliers, sub-contractors and consultants who will perform hereunder, have not been placed on the convicted vendor list maintained by the State of Florida Department of Management Services within the 36 months immediately preceding the date hereof. This notice is required by F.S. 287.133 (3) (a).

NON-DISCRIMINATION STATEMENT

The CONSULTANT/ANNUAL CONSULTANT warrants and represents that all of its employees are treated equally during employment without regard to race, color, religion, disability, sex, age, national origin, ancestry, marital status, familial status sexual orientation, gender identity and expression.

Ronald W. Last, P.E., President

F:\ROADWAY\CCNA\Annuals\Civil\LDI\2011904\Supp2\Affidavit.doc

CONFLICT OF INTEREST DISCLOSURE FORM Exhibit "B" - Page 2 of 2

| Project: Project No.: | Garden Road Bridge – Cu 2011904 | l <u>lvert</u> | |
|---|---|---|--|
| | hich would or could conflic | | tly has no interest, either direct erformance of services for the |
| (Attach additi | ional sheets as needed.) | | |
| shall be em CONSULTA current pote | ployed for said performa NT certifies that the informa ential conflicts of intere | ance. By signing below, ation contained herein is true est which may influence | no person having any interest CONSULTANT/ANNUAL and correct and constitutes all e or appear to influence y of services being provided to |
| certified mail business asso CONSULTA the County. So circumstance and request a would, in the | of all potential conflicts of ociation, interest or other control of the countrol | interest that may arise in the ircumstance which may inf TANT'S judgment or quality all identify the prospective bonsultant/ANNUAL Cory as to whether the associationstitute an unacceptable co | the COUNTY in writing by future through any prospective luence or appear to influence y of services being provided to usiness association, interest or ONSULTANT may undertake ation, interest or circumstance inflict of interest if entered into |
| of CONSUL' to the COUN | TANT/ANNUAL CONSUI TY, the COUNTY shall so | LTANT would constitute an u | ciation, interest or circumstance inacceptable conflict of interest he CONSULTANT/ANNUAL numstance. |
| THIS | S DISCLOSURE is submit | tted by <u>Ronald W. Last, P.</u> (Name of I | |
| acknowledge Disclosure is | ion) (Fi certifies that the information ed that any misrepresentation is considered an unethical but | on stated above is true and a by the CONSULTANT/AN | T/ANNUAL CONSULTANT) correct. Further, it is hereby NUAL CONSULTANT on this nds for sanctions against future NT. 7/19/12 |
| | (3) | ngnature) | (Date) |

EXHIBIT "C"

Palm Beach County Engineering & Public Works Roadway Production

Exhibit "C" - Page 1 of 2

PARTICIPATION FOR MWBE/SBE CONSULTANTS

Supplement Number 2

Date

Project Name: Garden Road Bridge - Culvert

Project Number: 2011904

Prime Vendor: Last Devenport, Inc.

Resolution Number:

Resolution Date:

Telephone: (561) 615-6567 Contact: Ronald Last

Department: Engineering & Public Works

Total Supplement Amount

\$89,608.60

| Minarity | Type of Work | | Contract Dol | lar Amount fo | or Sub-Co | nsultant | |
|---|--------------|----------|--------------|---------------|-----------|------------|--------|
| Minority Sub-Consultant | Performed | Black | Hispanic | Women | Other | White Male | Pct |
| Last Devenport, Inc. | | | | | | | |
| 1860 Old Okeechobee Road, Suite 50 | MWBE | 0.00 | 0.00 | 0.00 | 0.00 | | 0.0% |
| WEST PALM BEACH, FL 33409 (561) 615-6567 | SBE | 0.00 | 0.00 | 0.00 | 0.00 | 76,933.07 | 85.9% |
| Last Devenport, Inc. | | | | | | | |
| 1860 Old Okeechobee Road, Suite 50 | MWBE | 0.00 | 0.00 | 0.00 | 0.00 | | 0.0% |
| WEST PALM BEACH, FL 33409 (561) 615-6567 | SBE | 0.00 | 0.00 | 0.00 | 0.00 | 474.00 | 0.5% |
| Brown & Phillips, Inc. | | 0.00 | 0.00 | 0.00 | 0.00 | | 0.0% |
| 1860 OLD OKEECHOBEE ROAD, SU WEST PALM BEACH, FL 33409 | MWBE | | - | | | 0.00 | 7.6% |
| (561) 615-3988 | SBE | 6,800.00 | 0.00 | 0.00 | 0.00 | 0.00 | 7.076 |
| Last Devenport, Inc. 1860 Old Okeechobee Road, Suite 50 | MWBE | 0.00 | 0.00 | 0.00 | 0.00 | | 0.0% |
| WEST PALM BEACH, FL 33409 | | | | | | 3,991.53 | 4.5% |
| (561) 615-6567 | SBE | 0.00 | 0.00 | 0.00 | 0.00 | 3,351.33 | 4.570 |
| Tierra South Florida, Inc. | | | | | 0.00 | | |
| 2765 VISTA PKY STE 10 WEST PALM BEACH, FL 33411 | MWBE | 0.00 | 0.00 | 0.00 | 0.00 | | 0.0% |
| (561) 687-8536 | SBE | 0.00 | 0.00 | 0.00 | 1,410.00 | 0.00 | 1.6% |
| | Total MWBE | 0.00 | 0.00 | 0.00 | 0.00 |) | 0.0% |
| | Percentage | 0.00% | 0.00% | 0.00% | 0.00% | , | |
| | Total SBE | 6,800.00 | 0.00 | 0.00 | 1,410.00 | 81,398.60 | 100.0% |
| | Percentage | 7.59% | 0.00% | 0.00% | 1.57% | 90.84% | |

SCHEDULE 1

LIST OF PROPOSED SBE-M/WBE PRIME AND/OR SUBCONTRACTOR PARTICIPATION

| PROJECT NAME OR BID NAME: Garden Road Bridge - Culvert | | | | PROJECT NO. OR BID NO.: 2011904 | | | | | |
|--|--|-------------------|---|---------------------------------|-----------------|----------------------|---------------------------|--|--|
| NAME OF PRIME BIDDER: Last Devenpe | ADDRESS: 1860 Old Okeechobee Road, Suite 504 West Paln Beach, FL 33409 | | | | | | | | |
| CONTACT PERSON: Ronald W. Last | | | PHONE NO.: (561) 615-6567 FAX NO.: (561) 683-0872 | | | | | | |
| BID OPENING DATE: | | | | ARTMENT:En | | | | | |
| THIS DOCUMENT IS TO BE COMPLETED BY DOLLAR AMOUNT OR PERCENTAGE OF WO PLEASE ALSO LIST THE NAME, CONTACT IS | NDV TO RE COMPLETE | RV ALL SRE | -M/WRE SURG | CONTRACTORS C | IN THIS PROJEC. | I. IF IHE PRIME | IS AN SDE-WHAT DE, | | |
| | (Check one or both <u>M/WBE</u> | Categories) SBE | | DOLLAR AMOU | JNT OR PERCENT | TAGE OF WORK | | | |
| Name, Address and Phone Number | Minority Business | Small Business | Black | Hispanic | Women | Caucasian | Other (Please Specify) | | |
| Last Devenport, Inc. 1860 Old Okeechobee Road, Suite 504 1 West Palm Beach, FL 33409 (561) 615-6567 | | | | | | _90.84%_ | | | |
| Brown & Phillips, Inc. 1860 Old Okeechobee Road, Suite 509 2. West Palm Beach, FL 33409 (561) 615-3988 | | | 7.59% | | | | | | |
| Tierra South Florida 2765 Vista Parkway, Suite 10 3. West Palm Beach, FL 33411 (561) 687-8539 | | | | | | | (Asian) | | |
| 4 | | | | | | | | | |
| 5. | | | | | | | | | |
| (Please use additional sheets if necessary) | To | otal | 7.59% | | | 90.84% | 1.57% | | |
| Total Bid Price \$ 89,608.60 | To | otal SBE-M/WBE | Participation De | ollar Amount or Perce | ntage of Work10 | 0% | | | |
| Note: 1. The amount listed on this form attainment. 2. Firms may be certified by Paln under the appropriate category. 3. M/WBE information is being c | n Beach County as an SBE a | nd/or and M/W | | | | ease indicate the do | | | |

EXHIBIT "D"

LETTER OF INTENT TO PERFORM AS AN SBE-M/WBE SUBCONTRACTOR Exhibit "D" - Page 1 of 2 USBA SCHEDULE Z

This document must be completed by the SBE-M/WBE Subcontractor and submitted with bid packet. Specify in detail, the particular work items to be performed and the dollar amount and/or percentage for each work item. SBE credit will only be given for items which the SBE-M/WBE Subcontractor is SBE certified to perform. Failure to properly complete Schedule 2 may result in your SBE participation not being counted.

| PROJECT NUMBER: 2011904 PRO | JECT NAME: <u>Garden Road Bridge – Cul</u> | vert |
|--|---|---|
| TO: Last Devenport, Inc. | | |
| | f Prime Bidder) | |
| The understand is contified by Dalm Deach Coun | ras a Johack one or more as applicable | .) |
| The undersigned is certified by Palm Beach Count | y as a - (check one of more, as applicable | :). |
| Small Business Enterprise X Mino | rity Business Enterprise X | |
| Black X Hispanic Women Cauc | asian Other (Please Specify) | |
| Date of Palm Beach County Certification: | ry 25, 2010 to January 24, 2013 | |
| The undersigned is prepared to perform the following Necessary | lescribed work in connection with the above | project. Additional Sheets May Be Used As |
| Line Item/ | | Total Price/ |
| Lot No. Item Description | Qty/Units U | Jnit Price Percentage |
| Roadway Design Survey for turn lar | - •• | LS \$6,800.00 |
| | | |
| | | |
| | | |
| | | |
| | | |
| | 66,800.00 (7.59%) | |
| (| ubcontractor's quote) | |
| and will enter into a formal agreement for work with | ou conditioned upon your execution of a cor | stract with Palm Beach County. |
| If undersigned intends to subcontract any porti the subcontractor and the amount below. | on of this job to a certified SBE or a non- | SBE subcontractor, please list the name of |
| Price and/or Percentage | | |
| | (Name o | f Subcontractor) |
| The Prime affirms that it will monitor the SBE's liste affirms that it has the resources necessary to perform subcontractors except as noted above. The undersigned subcontractor understands that the quotations to other bidders. | rm the work listed without subcontracting | to non-certified SBE or any other certified SBE |
| व्यवस्थाताः स्व वसादा प्रायवदाः | | |
| | | |
| Last Devennent Inc | Brown | & Phillins Inc. |
| Last Devenport, Inc. Print name of Prime Contractor | | & Phillips, Inc. ne of SBE-M/WBE Subcontractor |
| Print name of Prime Contractor | · Print nar | |
| | | |
| Print name of Prime Contractor By: W. W. | Print nar | ne of SBE-M/WBE Subcontractor |

Date: ___

July 19, 2012

Revised 10/11/2011

Exhibit "D" - Page 2 of 2

OSBA SCHEDULE 2 LETTER OF INTENT TO PERFORM AS AN SBE-M/WBE SUBCONTRACTOR

This document must be completed by the SBE-M/WBE Subcontractor and submitted with bid packet. Specify in detail, the particular work items to be performed and the dollar amount and/or percentage for each work item. SBE credit will only be given for items which the SBE-M/WBE Subcontractor is SBE certified to perform. Failure to properly complete Schedule 2 may result in your SBE participation not being counted. PROJECT NUMBER: 2011904 PROJECT NAME: Garden Road Bridge – Culvert TO: Last Devenport, Inc. (Name of Prime Bidder) The undersigned is certified by Palm Beach County as a - (check one or more, as applicable): Small Business Enterprise X Minority Business Enterprise X __ Hispanic _____ Women ___ __ Caucasian _____ Other (Please Specify) ____ X (Asian) Date of Palm Beach County Certification: 2/16/2012 - 2/15/2015 The undersigned is prepared to perform the following described work in connection with the above project. Additional Sheets May Be Used As Line Item/ **Total Price/** Lot No. Item Description Qty/Units **Unit Price** Percentage Mobilization and Project Initiation \$350.00 Field Work \$550.00 Utility/Access Coordination, Layout & Reporting Results \$510.00 at the following price or percentage \$1,410.00 1.57% (Subcontractor's quote) and will enter into a formal agreement for work with you conditioned upon your execution of a contract with Palm Beach County. If undersigned intends to subcontract any portion of this job to a certified SBE or a non-SBE subcontractor, please list the name of the subcontractor and the amount below. Price and/or Percentage (Name of Subcontractor) The Prime affirms that it will monitor the SBE's listed to ensure the SBE's perform the work with its own forces. The undersigned subcontractor affirms that it has the resources necessary to perform the work listed without subcontracting to non-certified SBE or any other certified SBE subcontractors except as noted above. The undersigned subcontractor understands that the provision of this form to Prime Bidder does not prevent Subcontractor from providing quotations to other bidders. Last Devenport, Inc. Tierra South Florida, Inc. Print name of Prime Contractor M/WBE Subcontractor Signature Signature PESIDENT Raj Krishnasamy, P.E. / President Print name/title of person executing on behalf Print name/title of person executing on behalf

of SBE/M/WBE Subcontractor

Date: 7/19/2012

F:\ROADWAY\CCNA\Annuals\Civil\LDI\2011904\Supp2\OSBA Schedule 2-TSF.docx

Prime Contractor

Revised 10/11/2011

Client#: 10237

LASTDEV3

CERTIFICATE OF LIABILITY INSURANCE ACORD. 12/08/2011 THIS CERTIFICATE IS ISSUED AS A MATTER OF INFORMATION ONLY AND CONFERS NO RIGHTS UPON THE CERTIFICATE HOLDER. THIS CERTIFICATE DOES NOT AFFIRMATIVELY OR NEGATIVELY AMEND, EXTEND OR ALTER THE COVERAGE AFFORDED BY THE POLICIES BELOW. THIS CERTIFICATE OF INSURANCE DOES NOT CONSTITUTE A CONTRACT BETWEEN THE ISSUING INSURER(S), AUTHORIZED REPRESENTATIVE OR PRODUCER, AND THE CERTIFICATE HOLDER. IMPORTANT: If the certificate holder is an ADDITIONAL INSURED, the policy(ies) must be endorsed. If SUBROGATION is WAIVED, subject to the terms and conditions of the policy, certain policies may require an endorsement. A statement on this certificate does not confer rights to the certificate holder in lieu of such endorsement(s). CONTACT
NAME:
PHONE
[AC, No, Extl.: 813 289-5200
EMAIL
ADDRESS:
PRODUCER
CUSTOMER ID #: ISU Suncoast Insurance Assoc FAX (A/C, No): 8132894561 P.O. Box 22668 Tampa, FL 33622-2668 INSURER(S) AFFORDING COVERAGE
INSURER A : Phoenix Insurance Company
INSURER B : Travelers Casualty & Surety Co 813 289-5200 25623 INSURED Last Devenport, Inc. 31194 1860 Old Okeechobee Road Suite 504 INSURER C : XL Specialty Insurance Company 37885 West Palm Beach, FL 33409 INSURER D : INSURER E :

| INSURER F: | | | | | | | | | | |
|---|-----------------------------------|---|------------|---------------|----------------------------|----------------------------|--|---|--|--|
| COVERAGES CERTIFICATE NUMBER: REVISION NUMBER: | | | | | | | | | | |
| THIS IS TO CERTIFY THAT THE POUCIES OF INSURANCE LISTED BELOW HAVE BEEN ISSUED TO THE INSURED NAMED ABOVE FOR THE POLICY PERIOD INDICATED. NOTWITH STANDING ANY REQUIREMENT, TERM OR CONDITION OF ANY CONTRACT OR OTHER DOCUMENT WITH RESPECT TO WHICH THIS CERTIFICATE MAY BE ISSUED OR MAY PERTAIN, THE INSURANCE AFFORDED BY THE POLICIES DESCRIBED HEREIN IS SUBJECT TO ALL THE TERMS, EXCLUSIONS AND CONDITIONS OF SUCH POLICIES. LIMITS SHOWN MAY HAVE BEEN REDUCED BY PAID CLAIMS. | | | | | | | | | | |
| NSR LIR | | TYPE OF INSURANCE | ADDL SUBR | POLICY NUMBER | POLICY EFF | POLICY EXP (MM/DD/YYYY) | LOWITS | | | |
| A | | CLAIMS-MADE X OCCUR | | 6806691L178 | 12/01/2011 | 12/01/2012 | EACH OCCURRENCE DAMAGE TO RENTED PREMISES (Ea occurrence) MED EXP (Any one person) PERSONAL & ADV INJURY | \$1,000,000 \$1,000,000 \$10,000 \$1,000,000 | | |
| | | | | | | | GENERAL AGGREGATE | \$2,000,000 | | |
| | | AGGREGATE LIMIT APPLIES PER: POLICY PRO LOC | | | | | PRODUCTS - COMPYOP AGG | \$2,000,000 \$ | | |
| A | - | MOBILE LIABILITY | | 6806691L178 | 12/01/2011 | 12/01/2012 | COMBINED SINGLE LIMIT (Ea accident) | ⁸ 1,000,000 | | |
| 1 | | ANY AUTO | | | 1 | | BODILY INJURY (Per person) | \$ | | |
| • | Н. | ALL OWNED AUTOS | | | - | | BODILY INJURY (Per accident) | \$ | | |
| | 13 | SCHEDULED AUTOS HIRED AUTOS | | | Ì | | PROPERTY DAMAGE (Per accident) | \$ | | |
| l | | NON-OWNED AUTOS | | | | | | s | | |
| | П | | | | | | | S | | |
| Г | | UMBRELLA LIAB OCCUR | | | | | EACH OCCURRENCE | \$ | | |
| l | \Box | EXCESS LIAB CLAIMS-MADE | | | | | AGGREGATE | \$ | | |
| l | | DEDUCTIBLE |] | | | | | \$ | | |
| | | RETENTION \$ | | | | | | 5 | | |
| В | | KERS COMPENSATION EMPLOYERS' LIABILITY | | UB7872Y561 | 12/10/2011 | 12/10/2012 | X WC STATU- OTH- | | | |
| | ANY PROPRIETOR/PARTINER/EXECUTIVE | | | 1 | | | E.L. EACH ACCIDENT | \$1,000,000 | | |
| OFFICERMEMBER EXCLUDED? N/A (Mandatory in NH) | | | | ļ. | E.L. DISEASE - EA EMPLOYEE | \$1,000,000 | | | | |
| L | DESC | If yes, describe under DESCRIPTION OF OPERATIONS below | | | | 1 | EL DISEASE - POLICY LIMIT | | | |
| | | | DPR9698008 | 12/01/2011 | 11 12/01/2012 | | | | | |
| Liability | | | 1 1 | | | | \$1,000,000 anni aggr. | | | |
| DESCRIPTION OF OPERATIONS / LOCATIONS / VEHICLES (Attack ACORD 101, Additional Remarks Schedule, if more space is required) Professional Liability coverage is written on a claims-made and reported basis. | | | | | | | | | | |
| (Son Attached Paragistics) | | | | | | | | | | |

| 1(330 / Mazonad accompagns) | |
|---|--|
| CERTIFICATE HOLDER | CANCELLATION |
| Palm Beach County 2300 North Jog Road Suite 3W-33 | SHOULD ANY OF THE ABOVE DESCRIBED POLICIES BE CANCELLED BEFORE THE EXPIRATION DATE THEREOF, NOTICE WILL BE DELIVERED IN ACCORDANCE WITH THE POLICY PROVISIONS. |
| West Palm Beach, FL 33411 | AUTHORIZED REPRESENTATIVE |
| | de nose a |

@1988-2009 ACORD CORPORATION. All rights reserved.

DESCRIPTIONS (Continued from Page 1)

RE: FOR ALL PROJECTS WITH PALM BEACH COUNTY. Palm Beach County Board of County Commissioners, a political subdivision of the state of Florida, its officers, employees and agents are listed as additional insureds with respects to the General Liability and Auto Liability policy. Professional Liability Retroactive Date is 12/01/2003.

AMS 25.3 (2009/09) 2 of 2

#S354075/M354058



July 12, 2012

Palm Beach County Roadway Production Division 2300 N. Jog Road, Suite 3W-33 West Palm Beach, FL 33411-2745

To Whom It May Concern:

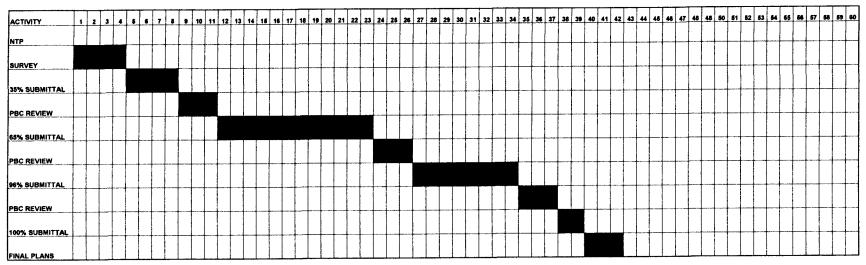
Last Devenport, Inc. (LDi) does not have any corporate vehicles.

Sincerely

Bonald W. Last, P.E., LEED AP

President

GARDEN ROAD IMPROVEMENTS INTERSTATE PARK ROAD NORTH TO BLUE HERON BOULEVARD PBC PROJ. NO. 2011904



Note: Schedule to begin upon Notice to Proceed from Palm Beach County Roadway Production Division and anticipated to last 42 weeks until completion.

Permitting to begin at the 65% submittal and anticipated to last 12 weeks. Permitting SFWMD for No Notice permit.



| 2012 | | | | | | P | age <u>1</u> of <u>1</u> | | |
|--|--------------|--------------------|---------------------------------|------------------|----------------|--------------------|--|----------------------|--|
| | | В | OARD OF COUNTY PALM BEAC BUDGET | H COUNTY | UNTY | | BGEX 073012-1793 | | |
| | | | FUND Road Imp | act Fee – Zone 1 | | | | | |
| ACCOUNT NUMBER | ACCOUNT NAME | ORIGINAL BUDGET | CURRENT BUDGET | INCREASE | DECREASE | ADJUSTED BUDGET | EXPENDED/ ENCUMBERED AS OF 07/30/12 | REMAINING BALANCE | |
| GARDEN ROAD CULVERT 3501-361-1347-6505 Design/Eng/Mgmt-CIP Admin | | 0 | 0 | 134,421 | 0 | 134,421 | 0 | 134,42 | |
| RESERVES 3501-361-9900-9912 Res-Fair Share Project | | 36,199,324 | 32,901,795 | 0 | 134,421 | 32,767,374 | | | |
| | | | | 134,421 | 134,421 | | | | |
| Engineering & Public Works Administration / Budget Approval | | signature Alice | Kovalainer | · | DATE -1/30/12- | | By Board of County Commissioners At Meeting of | | |
| | | | | | | | hment | | |

OFMB Department - Posted

Deputy Clerk to the Board of County Commissioners