Agenda Item # 3K-7

PALM BEACH COUNTY BOARD OF COUNTY COMMISSIONERS

AGENDA ITEM SUMMARY

 # = = = = = = = = = = = = = = = = = = =

Meeting Date:

August 15, 2006

Consent [X]

Public Hearing []

Regular []

Submitted By:

Water Utilities Department

Submitted For: Water Utilities Department

I. EXECUTIVE BRIEF

Motion and Title: Staff recommends motion to adopt: a Resolution amending Resolution No. R-2004-2615 for the Palm Beach Ranchettes Water Main Extension Improvement Project, reducing the individual assessment from \$7,366 per parcel to \$6,906.46 per parcel.

Summary: On December 21, 2004, the Board adopted Resolution R-2004-2615 confirming the Palm Beach Ranchettes Water Main Special Assessment Project. Pursuant to Section 9 of Ordinance No. 2001-0010, property owners are entitled to a reduction in their individual assessment if the final cost of the project falls below the original estimate. The assessment adopted by the Board was based upon an estimated cost of \$3,137,916, while the final assessable cost is \$2,942,151.96. Based on 426 parcels, the individual cost to the property owners is decreased from \$7,366 per parcel to \$6,906.46 per parcel.

(WUD Project No. 03-195)

District 6

(MJ)

Background and Justification: The Board awarded a construction contract (R2004-0657) to Foster Marine Contractors, Inc., for the Palm Beach Ranchettes Water Main Extension Improvement Project in the amount of \$2,497,971.48. The final construction cost was \$2,501,075.87, resulting with a total project assessable cost of \$2,942,151.96. This construction cost over-run \$3,104.39, combined with increase in inspection \$62.09 and administration \$156 fees, was off-set by a reduction in contingencies of \$199,086.52, resulting in a decrease in the total assessable cost by the net amount of \$195,764.04. All other portions of Resolution No. R2004-2615, remain in full force and effect.

Attachments:

- 1. One (1) Original Amending Resolution
- 2. Location Map
- 3. Special Assessment Roll Amended
- 4. Copy of Confirming Resolution No. R2004-2615
- 5. Report of cost Final
- 6. Final Contract Summary Approved

Recommended By:	Luste L Prin	7/24/06	
•	Department Director	Date	
Approved By:	Juli	8/2/06	
· · · · · · · · · · · · · · · · · · ·	Aşsiştant County Administrator	Date	

II. FISCAL IMPACT ANALYSIS

A. Five Year Summary of Fiscal Impact:

Fiscal Years	2006	2007	2008	2009	2010					
Capital Expenditures External Revenues Program Income (County) In-Kind Match County	<u>0</u> <u>0</u> <u>0</u> <u>0</u>	<u> </u>	<u> </u>	<u> </u>	<u>0</u> <u>0</u> <u>0</u> <u>0</u>					
NET FISCAL IMPACT	<u>0</u>	<u>0</u>	<u>0</u>	<u>0</u>	<u>0</u>					
# ADDITIONAL FTE POSITIONS (Cumulative)	<u>0</u>	<u>0</u>	<u>0</u>	<u>0</u>	<u>0</u>					
Budget Account No.: Fund	d	Dept	Unit	_ Object						
Is Item Included in Current Bu	Is Item Included in Current Budget? Yes No Reporting Category N/A									
B. Recommended Source	ces of F	unds/Summa	ry of Fiscal I	mpact:						
This item represents reduction in the asses cost of the project. Pu assessments plus accr	sable co rsuant to	st is based of Section 11 o	n a reduction f Ordinance N	in the final c lo. 2001-0010	onstructed) individual					
C. Department Fiscal Re	eview:	Delua	MWest							
III. REVIEW COMMENTS										
A. OFMB Fiscal and/or (Contract	t Developmer	nt and Contro	ol Comments	s:					

B. Legal Sufficiency

This amendment complies with our review requirements.

C. Other Department Review:

Assistant County

Department Director

This summary is not to be used as a basis for payment.

RESOLUTION NO. R-2006-

RESOLUTION OF THE BOARD OF COUNTY COMMISSIONERS OF PALM BEACH COUNTY, FLORIDA, AMENDING RESOLUTION R-2004-2615; PERTAINING TO THE SPECIAL ASSESSMENT PROCESS FOR THE PALM BEACH RANCHETTES WATER MAIN EXTENSION IMPROVEMENT PROJECT

WHEREAS, on December 21, 2004, in accordance with the Palm Beach County Ordinance 2001-0010, the Board of County Commissioners, Palm Beach County, Florida, adopted Resolution No. R-2004-2615, confirming the special assessment process for the Palm Beach Ranchettes Water Main Extension Improvement Project; and,

WHEREAS, pursuant to Section 9 of Ordinance 2001-0010, the Board of County Commissioners may credit to each assessment the difference between the original assessment made, approved and confirmed and the proportionate part of the actual cost of the improvement to be paid by special assessments as determined upon completion of the project; and,

WHEREAS, construction of the Palm Beach Ranchettes Water Main Extension Improvement Project is complete (see Attachment "6" - "Final Contract Summary"); and,

WHEREAS, the total assessable cost of the Palm Beach Ranchettes Water Main Extension Improvement Project has been reduced by \$195,764.04 from \$3,137,916.00 to \$2,942,151.96; and,

WHEREAS, pursuant to Section 9 of Ordinance 2001-0010 the Board of County Commissioners desires to amend Resolution No. R-2004-2615.

NOW, THEREFORE, BE IT RESOLVED BY THE BOARD OF COUNTY COMMISSIONERS OF PALM BEACH COUNTY, FLORIDA, that:

- 1. Attachment "3" (Special Assessment Roll) to Resolution No. R-2004-2615 is hereby amended by reducing the total assessable cost of the Palm Beach Ranchettes Water Main Extension Improvement Project from \$3,137,916.00 to \$2,942,151.96, and reducing the individual assessment from \$7,366.00 per parcel to \$6,906.46 per parcel based on 426 parcels. The Special Assessment Roll, as hereby amended, is attached hereto and incorporated herein as Attachment "4".
- 2. Paragraph Four (4) of Resolution No. R-2004-2615 is hereby amended by <u>deleting</u> "\$3,137,916.00" and <u>inserting</u> "\$2,942,151.96" in its place.
- 3. Attachment "5" (Report of Cost) to Resolution No. R-2004-2615 is hereby amended by changing the total assessable cost of the Palm Beach Ranchettes Water Main Extension Improvement Project to \$2,942,151.96. The Report of Cost as hereby amended, is attached hereto and incorporated as Attachment "5".
- 4. Each and every other paragraph of Resolution No. R-2004-2615 shall remain in full force and effect and said Resolution is reaffirmed as modified herein.


The foregoing Resolution was offered by Commissioner
who moved its adoption. The motion was seconded by Commissioner and upon being put to a vote; the vote was as follows:
Commissioner Tony Masilotti, Chairman Commissioner Addie L. Greene, Vice Chairperson Commissioner Karen T. Marcus Commissioner Jeff Koons Commissioner Warren H. Newell Commissioner Mary McCarty Commissioner Burt Aaronson
The Chair thereupon declared the Resolution duly passed and adopted this day of, 2006.
PALM BEACH COUNTY, FLORIDA, BY ITS BOARD OF COUNTY COMMISSIONERS
By: Sharon R. Bock Clerk and Comptroller
APPROVED AS TO FORM AND LEGAL SUFFICIENCY
By



PALM BEACH RANCHETTES SPECIAL ASSESSMENT PROGRAM WATER MAIN EXTENSION PROJECT

F		ORG	COMMISSION DISTRICT	SECTION	TOWNSH	P RANGE
4013	721	W021	6 TONY MASILOTTI	19	44S	42E
				20	448	42E

No.	Homeowner/Mailing Address	PCN/Legal Description	Parcel	Cost/Per Parcel	Total Assessment	Annual Cost/Per Parcel	Annual Cost/Per Year	Notes
1 RICI	E JOSEPH R &	00-42-43-27-05-024-013.1	1	\$6,906.46	\$6,906.46	626.8054118	\$626.81	
	8 85TH AVE S E WORTH, FL 33467-1160	PALM BEACH FARMS CO PL 3 S 1/2 OF TR 13 BLK 24						
2 SPR	ROUL, WILLIAM R. & CLAUDIA C.	00-42-43-27-05-024-015.1	1	\$6,906.46	\$6,906.46	626.8054118	\$626.81	
	7 PALOMINO DR Œ WORTH, FL 33467-1158	PALM BEACH FARMS CO PLAT NO 3 E 215.6 FT OF TR 15 & TR 16 /LESS TURNPIKE & CNL R/WS/ BLK 24						
3 TAV	/ARES, VICTOR M. & MARIA	00-42-44-19-01-001.0	1	\$6,906.46	\$6,906.46	626.8054118	\$626.81	
	1 PALLOMINO DR ST PALM BEACH, FL 33413	PALM BEACH RANCHETTES UNIT A LOT 1 SEC A						
	RRARA, FRANK & YOLANDA NETTI-FERRARA (H/W)	00-42-44-19-01-001-002.0	1	\$6,906.46	\$6,906.46	626.8054118	\$626.81	
	5 CUSTER AVE E WORTH, FL 33467-1001	PALM BEACH RANCHETTES UNIT A LOT 2 SEC A						
5 AMA	ATO, GEORGE S. & PIRJO R.	00-42-44-19-01-001-003.0	1	\$6,906.46	\$6,906.46	626.8054118	\$626.81	
	7 CUSTER AVE E WORTH, FL 33467-1001	PALM BEACH RANCHETTS UNIT A LT 3 SEC A						



PALM BEACH RANCHETTES SPECIAL ASSESSMENT PROGRAM WATER MAIN EXTENSION PROJECT

FUND	AGENCY	ORG	COMMISSION DISTRICT	SECTION	TOWNSHI	P RANGE	ĺ
4013	721	W021	6 TONY MASILOTTI	19	44S	42E	
				20	448	42E	

No.	Homeowner/Mailing Address	PCN/Legal Description	Parcel	Cost/Per Parcel	Total Assessment	Annual Cost/Per Parcel	Annual Cost/Per Year	Notes
6 AA	NONSEN, ERIC & LINDA DELBEEK	00-42-44-19-01-001-004.0	1	\$6,906.46	\$6,906.46	626.8054118	\$626.81	
	85 PALAMINO DR KE WORTH, FL 33467-1000	PALM BEACH RANCHETTES UNIT A LOT 4 SEC A						
7 AA	NONSEN, ERIC	00-42-44-19-01-001-005.0	1	\$6,906.46	\$6,906.46	626.8054118	\$626.81	
	85 PALOMINO DR KE WORTH, FL 33467-1000	PALM BEACH RANCHETTES UNIT A LOT 5 SEC A						
8 SH	IEELEY, TARA & LABEAU BRETT ALAN	00-42-44-19-01-001-006.0	1	\$6,906.46	\$6,906.46	626.8054118	\$626.81	
	23 CUSTER AVE KE WORTH, FL 33467-1001	PALM BEACH RANCHETTES UNIT A LOT 6 SEC A						,
9 SM	1ITH, SCOTT O. & NADINE P.	00-42-44-19-01-002-001.0	1	\$6,906.46	\$6,906.46	626.8054118	\$626.81	
	22 CUSTER AVE KE WORTH, FL 33467-1059	PALM BEACH RANCHETTES UNIT A LOT 1 SEC B						
	LEY, TERENCE O. & SUSAN (ET AL TR DRS)	00-42-44-19-01-002-002.0	1	\$6,906.46	\$6,906.46	626.8054118	\$626.81	
	32 CLUSTER AVE KE WORTH, FL 33467-1002	PALM BEACH RANCHETTES UNIT A LOT 2 SEC B						



PALM BEACH RANCHETTES SPECIAL ASSESSMENT PROGRAM WATER MAIN EXTENSION PROJECT

FUND	AGENCY	ORG	COMMISSION DISTRICT	SECTION	TOWNSH	IP RANGE	
4013	721	W021	6 TONY MASILOTTI	19	44S	42E	
				20	448	42E	

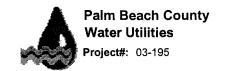
No.	Homeowner/Mailing Address	PCN/Legal Description	Parcel	Cost/Per Parcel	Total Assessment	Annual Cost/Per Parcel	Annual Cost/Per Year	Notes
11 B	ROWN, JACK A. JR & GERALDINE M. (H/W)	00-42-44-19-01-002-003.0	1	\$6,906.46	\$6,906.46	626.8054118	\$626.81	Hotes
_	144 CUSTER AVE AKE WORTH, FL 33467-1002	PALM BEACH RANCHETTES UNIT A LOT 3 SEC B						
12 G	GOWGIL, ANTHONY L. & LYNN A.	00-42-44-19-01-002-004.0	1	\$6,906.46	\$6,906.46	626.8054118	\$626.81	
_	108 CUSTER AVE AKE WORTH, FL 33467-1002	PALM BEACH RANCHETTES UNIT A LOT 4 SEC B						
13 J	EREMIAS, LUCIANO C.	00-42-44-19-01-002-005.0	1	\$6,906.46	\$6,906.46	626.8054118	\$626.81	
	066 CUSTER AVE AKE WORTH, FL 33467-1002	PALM BEACH RANCHETTES UNIT A LT 5 SEC B						
14 G	ONZALEZ, JOSE M. & MARY C.	00-42-44-19-01-002-006.0	1	\$6,906.46	\$6,906.46	626.8054118	\$626.81	
	024 CUSTER AVE AKE WORTH, FL 33467-1002	PALM BEACH RANCHETTES UNIT A LOT 6 SEC B						
15 W	/ATERBURY, RICHARD N.	00.42.44.40.04.000.007.0						
15 W	MATERBURY, RICHARD N.	00-42-44-19-01-002-007.0	1	\$6,906.46	\$6,906.46	626.8054118	\$626.81	
_	520 ARROWHEAD DR AKE WORTH, FL 33467-1062	PALM BEACH RANCHETTES UNIT A LOT 7 SEC B						



PALM BEACH RANCHETTES SPECIAL ASSESSMENT PROGRAM WATER MAIN EXTENSION PROJECT

FUND /	AGENCY	ORG	COMMISSION DISTRICT	SECTION	TOWNSH	P RANGE	ĺ
4013	721	W021	6 TONY MASILOTTI	19	44S	42E	and the same
				20	448	42E	

No.	Homeowner/Mailing Address	PCN/Legal Description	Parcel	Cost/Per Parcel	Total Assessment	Annual Cost/Per Parcel	Annual Cost/Per Year	Notes
16	BARATTA FRANK &	00-42-44-19-01-002-008.0	1	\$6,906.46	\$6,906.46	626.8054118	\$626.81	
	6728 FOREST HILLBLV WEST PALM BEACH, FL 33413-3335	PALM BEACH RANCHETTES UNIT A LOT 8 SEC B						
17	PEEDE, THOMAS A. & TERRIANN M.	00-42-44-19-01-002-009.0	1	\$6,906.46	\$6,906.46	626.8054118	\$626.81	
	3105 FARGO AVE LAKE WORTH, FL 33467-1011	PALM BEACH RANCHETTES UNIT A LT 9 SEC B						
18	HERRMANN, EDUARD G. JR.	00-42-44-19-01-002-010.0	1	\$6,906.46	\$6,906.46	626.8054118	\$626.81	
	3147 FARGO AVE LAKE WORTH, FL 33467-1011	PALM BEACH RANCHETTES UNIT A LOT 10 SEC B		•				
19	COLYER, MICHAEL W.	00-42-44-19-01-002-011.0	1	\$6,906.46	\$6,906.46	626.8054118	\$626.81	
	3185 FARGO AVE LAKE WORTH, FL 33467-1011	PALM BEACH RANCHETTES UNIT A LOT 11 SEC B						
20	MORALES PEDRO L	00-42-44-19-01-002-012.0	1	\$6,906.46	\$6,906.46	626.8054118	\$626.81	
	9641 PALOMINO DR LAKE WORTH, FL 33467-1049	PALM BEACH RANCHETTES UNIT A LOT 12 SEC B						



PALM BEACH RANCHETTES SPECIAL ASSESSMENT PROGRAM WATER MAIN EXTENSION PROJECT

FUND .	AGENCY	ORG	COMMISSION DISTRICT	SECTION	TOWNSHI	P RANGE
4013	721	W021	6 TONY MASILOTTI	19	44S	42E
				20	448	42E

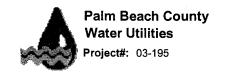
No.	Homeowner/Mailing Address	PCN/Legal Description	Parcel	Cost/Per Parcel	Total Assessment	Annual Cost/Per Parcel	Annual Cost/Per Year	Notes
21 R	IENDEAU, CHARLES L. JR.	00-42-44-19-01-003-001.0	1	\$6,906.46	\$6,906.46	626.8054118	\$626.81	
	038 FARGO AVE AKE WORTH, FL 33467-1012	PALM BEACH RANCHETTES UNIT A LT 1 SEC C						
22 S	EGUIN, PAUL R. & CAROL J.	00-42-44-19-01-003-002.0	1	\$6,906.46	\$6,906.46	626.8054118	\$626.81	
	436 ARROWHEAD DR AKE WORTH, FL 33467-1046	PALM BEACH RANCHETTES UNIT A LOT 2 SEC C						
23 R	OETHER, SCOTT & KIMBERLY	00-42-44-19-01-003-003.0	1	\$6,906.46	\$6,906.46	626.8054118	\$626.81	
_	396 ARROWHEAD DR AKE WORTH, FL 33467-1046	PALM BEACH RANCHETTES UNIT A LOT 3 SEC C						
24 L	AUFERSWEILER, JOHN R. & SHERRY	00-42-44-19-01-003-004.0	1	\$6,906.46	\$6,906.46	626.8054118	\$626.81	
	354 ARROWHEAD DR AKE WORTH, FL 33467-1046	PALM BEACH RANCHETTES UNIT A LOT 4 SEC C						
25 H	IUGH, SAM PHILLIP G. (TR)	00-42-44-19-01-003-005.0	1	\$6,906.46	\$6,906.46	626.8054118	\$626.81	
	800 SW 57TH AVE STE 126 IIAMI, FL 33143-5543	PALM BEACH RANCHETTES UNIT A LOT 5 SEC C						



PALM BEACH RANCHETTES SPECIAL ASSESSMENT PROGRAM WATER MAIN EXTENSION PROJECT

FUND	AGENCY	ORG	COMMISSION DISTRICT:	SECTION	TOWNSHI	P RANGE
4013	721	W021	6 TONY MASILOTTI	19	448	42E
				20	448	42E


No.	Homeowner/Mailing Address	PCN/Legal Description	Parcel	Cost/Per Parcel	Total Assessment	Annual Cost/Per Parcel	Annual Cost/Per Year	Notes
26 H	HAMALAINEN, AIMO J. & SOINTU	00-42-44-19-01-003-006.0	1	\$6,906.46	\$6,906.46	626.8054118	\$626.81	
	0270 ARROWHEAD DR LAKE WORTH, FL 33467-1060	PALM BEACH RANCHETTES UNIT A LOT 6 SEC C						
27 N	MCLELLAN, SEAN & JACQUELINE	00-42-44-19-01-003-007.0	1	\$6,906.46	\$6,906.46	626.8054118	\$626.81	
_	0230 ARROW HEAD DR LAKE WORTH, FL 33467-1060	PALM BEACH RANCHETTES UNIT A LOT 7 SEC C						
28 K	KUEHN, SONIA R. (TR)	00-42-44-19-01-003-008.0	1	\$6,906.46	\$6,906.46	626.8054118	\$626.81	
_	9188 ARROWHEAD DR LAKE WORTH, FL 33467-1060	PALM BEACH RANCHETTES UNIT A LOT 8 SEC C						
29 L	INDLEY, RICHARD & SARAH	00-42-44-19-01-003-009.0	1	\$6,906.46	\$6,906.46	626.8054118	\$626.81	
	1094 MANOR DR LAKE WORTH, FL 33461-2951	PALM BEACH RANCHETTES UNIT A LOT 9 SEC C						
30 C	CASTRO MARIA I &	00-42-44-19-01-003-010.0	1	\$6,906.46	\$6,906.46	626.8054118	\$626.81	
-	9110 ARROWHEAD DR AKE WORTH, FL 33467-1060	PALM BEACH RANCHETTES UNIT A LOT 10 SEC C						



PALM BEACH RANCHETTES SPECIAL ASSESSMENT PROGRAM WATER MAIN EXTENSION PROJECT

FUND	AGENC	Y ORG	COMMISSION DISTRICT	SECTION	TOWNSH	P RANGE	
4013	721	W021	6 TONY MASILOTTI	19	44S	42E	
			·	20	448	42E	

No.	Homeowner/Mailing Address	PCN/Legal Description	Parcel	Cost/Per Parcel	Total Assessment	Annual Cost/Per Parcel	Annual Cost/Per Year	Notes
31 T	OWNSEND, SANDRA L.	00-42-44-19-01-003-011.0	1	\$6,906.46	\$6,906.46	626.8054118	\$626.81	
	1511 TOWSEND LN BOYNTON BEACH, FL 33437-4572	PALM BEACH RANCHETTES UNIT A LOT 11 SEC C						
32 S	SMITH, DAVID J. & JUDITH K.	00-42-44-19-01-003-012.0	1	\$6,906.46	\$6,906.46	626.8054118	\$626.81	
	025 FRONTIER AVE AKE WORTH, FL 33467-1017	PALM BEACH RANCHETTES UNIT A LOT 12 SEC C						
33 T	UBBS, MARIE A.	00-42-44-19-01-003-013.0	1	\$6,906.46	\$6,906.46	626.8054118	\$626.81	
_	1090 FARGO AVE AKE WORTH, FL 33467-1012	PALM BEACH RANCHETTES UNIT A LOT 13 SEC C						
34 H	IUGH, SAM PHILLIP G. (TR)	00-42-44-19-01-003-014.0	1 .	\$6,906.46	\$6,906.46	626.8054118	\$626.81	
-	800 SW 57TH AVE STE 126 NAMI, FL 33143-5543	RALM BEACH RANCHETTES UNIT A LOT 14 SEC C		, ,,	¥-1,		V 020.01	
35 M	ICCANN, JAMES A.	00-42-44-19-01-003-015.0	1	\$6,906.46	\$6,906.46	626.8054118	\$626.81	
	395 PINNON DR AKE WORTH, FL 33467-1031	PALM BEACH RANCHETTES UNIT A LT 15 SEC C						



PALM BEACH RANCHETTES SPECIAL ASSESSMENT PROGRAM WATER MAIN EXTENSION PROJECT

FUND	AGENC'	Y ORG	COMMISSION DISTRICT	SECTION	TOWNSHI	P RANGE
4013	721	W021	6 TONY MASILOTTI	19	448	42E
				20	448	42E

No.	Homeowner/Mailing Address	PCN/Legal Description	Parcel	Cost/Per Parcel	Total Assessment	Annual Cost/Per Parcel	Annual Cost/Per Year	Notes
36 CI	HAPMAN GARY M &	00-42-44-19-01-003-016.0	1	\$6,906.46	\$6,906.46	626.8054118	\$626.81	
	860 CYPRESS LAKE DR AKE WORTH, FL 33467-2208	PALM BEACH RANCHETTES UNIT A LOT 16 SEC C						
37 DI	JNFORD BRIDGE SUSAN J	00-42-44-19-01-003-017.0	· 1	\$6,906.46	\$6,906.46	626.8054118	\$626.81	
	309 PINION DR AKE WORTH, FL 33467-1031	PALM BEACH RANCHETTES UNIT A LOT 17 SEC C						
38 BC	DUGHNER, GORDON L. & LYNN M.	00-42-44-19-01-003-018.0	1	\$6,906.46	\$6,906.46	626.8054118	\$626.81	
	267 PINION DR AKE WORTH, FL 33467-1065	PALM BEACH RANCHETTES UNIT A LT 18 SEC C						
39 CH	HIN, ROBERT & CHING S.	00-42-44-19-01-003-019.0	1	\$6,906.46	\$6,906.46	626.8054118	\$626.81	
	111 SW 108TH ST CIR IAMI, FL 33186-3420	PALM BEACH RANCHETTES UNIT A LOT 19 SEC C						
40 DA	ANIEL GREGORY	00-42-44-19-01-003-020.0	1	\$6,906.46	\$6,906.46	626.8054118	\$626.81	
	87 PINION DR KE WORTH, FL 33467-1029	PALM BEACH RANCHETTES UNIT A LOT 20 SEC C					•	



PALM BEACH RANCHETTES SPECIAL ASSESSMENT PROGRAM WATER MAIN EXTENSION PROJECT

FUND	AGENCY	ORG	COMMISSION DISTRICT	SECTION	TOWNSHI	P RANGE)
4013	721	W021	6 TONY MASILOTTI	19	44S	42E	
				20	448	42E	

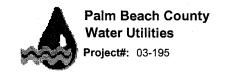
No.	Homeowner/Mailing Address	PCN/Legal Description	Parcel	Cost/Per Parcel	Total Assessment	Annual Cost/Per Parcel	Annual Cost/Per Year	Notes
41 E	BROCIOUS, KEVIN G. & ELIZABETH	00-42-44-19-01-003-021.0	1	\$6,906.46	\$6,906.46	626.8054118	\$626.81	
-	9143 PINION DR AKE WORTH, FL 33467-1029	PALM BEACH RANCHETTES UNIT A LOT 21 SEC C						
42 h	KRAFT, DONNA S.	00-42-44-19-01-003-022.0	1	\$6,906.46	\$6,906.46	626.8054118	\$626.81	
_	0107 PINION DR LAKE WORTH, FL 33467-1029	PALM BEACH RANCHETTES UNIT A LOT 22 SEC C						
43 L	.UPO, GEORGE SR. & CARMENZA	00-42-44-19-01-003-023.0	1	\$6,906.46	\$6,906.46	626.8054118	\$626.81	
	148 CAMEO CIR VEST PALM BCH, FL 33417-5418	PALM BEACH RANCHETTES UNIT A LOT 23 SEC C						
44 (CURCIO, ERNEST & LOIS	00-42-44-19-01-003-024.0	1	\$6,906.46	\$6,906.46	626.8054118	\$626.81	
-	913 CYPRESS LAKE DR AKE WORTH, FL 33467-2210	PALM BEACH RANCHETTES UNIT A LOT 24 SEC C						
45 N	MAGNER, JOEL E.	00-42-44-19-01-004-001.0	1	\$6,906.46	\$6,906.46	626.8054118	\$626.81	
_	472 PINION DR AKE WORTH, FL 33467-1032	PALM BEACH RANCHETTES UNIT A LOT 1 SEC D						



PALM BEACH RANCHETTES SPECIAL ASSESSMENT PROGRAM WATER MAIN EXTENSION PROJECT

FUND	AGENCY	ORG	COMMISSION DISTRICT	SECTION	TOWNSH	P RANGE	
4013	721	W021	6 TONY MASILOTTI	19	448	42E	
				20	448	42E	

No.	Homeowner/Mailing Address	PCN/Legal Description	Parcel	Cost/Per Parcel	Total Assessment	Annual Cost/Per Parcel	Annual Cost/Per Year	Notes
46 PA	SSMAN, JEFFREY	00-42-44-19-01-004-002.0	1	\$6,906.46	\$6,906.46	626.8054118	\$626.81	
	32 PINION DR KE WORTH, FL 33467-1032	PALM BEACH RANCHETTES UNIT A LOT 2 SEC D						
47 WII	LSON, PATRICK SR.	00-42-44-19-01-004-003.0	1	\$6,906.46	\$6,906.46	626.8054118	\$626.81	
	96 PINION DR KE WORTH, FL 33467-1032	PALM BEACH RANCHETTES UNIT A LOT 3 SEC D						
48 CH	ASE, STEVEN M.	00-42-44-19-01-004-004.0	1	\$6,906.46	\$6,906.46	626.8054118	\$626.81	
	54 PINION DR KE WORTH, FL 33467-1032	PALM BEACH RANCHETTES UNIT A LOT 4 SEC D						
49 AD	AMS, BRYAN F.	00-42-44-19-01-004-005.0	1	\$6,906.46	\$6,906.46	626.8054118	\$626.81	
	12 PINION DR KE WORTH, FL 33467-1032	PALM BEACH RANCHETTES UNIT A LT 5 SEC D						
50 VAI	NDERLAAN, DAVID L. & DEBRA J.	00-42-44-19-01-004-006.0	1	\$6,906.46	\$6,906.46	626.8054118	\$626.81	
	66 PINION DR KE WORTH, FL 33467-1067	PALM BEACH RANCHETTES UNIT A LOT 6 SEC D						



PALM BEACH RANCHETTES SPECIAL ASSESSMENT PROGRAM WATER MAIN EXTENSION PROJECT

FUND	AGENC'	Y ORG	COMMISSION DISTRICT	SECTION	TOWNSHI	P RANGE	
4013	721	W021	6 TONY MASILOTTI	19	448	42E	
				20	448	42E	

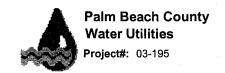
No.	Homeowner/Mailing Address	PCN/Legal Description	Parcel	Cost/Per Parcel	Total Assessment	Annual Cost/Per Parcel	Annual Cost/Per Year	Notes
51	NEIRA, ANDRES	00-42-44-19-01-004-007.0	1	\$6,906.46	\$6,906.46	626.8054118	\$626.81	
	9228 PINION DR LAKE WORTH, FL 33467-1067	PALM BEACH RANCHETTES UNIT A LOT 7 SEC D						
52	PEACOCK, LOIS J.	00-42-44-19-01-004-008.0	1	\$6,906.46	\$6,906.46	626.8054118	\$626.81	
	9186 PINION DR LAKE WORTH, FL 33467-1066	PALM BEACH RANCHETTES UNIT A LOT 8 SEC D						
53	VALLADARES, ERNESTO & BELKYS	00-42-44-19-01-004-009.0	1	\$6,906.46	\$6,906.46	626.8054118	\$626.81	
	9146 PINION DR LAKE WORTH, FL 33467-1066	PALM BEACH RANCHETTES UNIT A LOT 9 SEC D						
54	DIAZ, GUILLERMO	00-42-44-19-01-004-010.0	1	\$6,906.46	\$6,906.46	626.8054118	\$626.81	
	9110 PINION DR LAKE WORTH, FL 33467-1066	RALM BEACH RANCHETTES UNIT A LOT 10 SEC D						
55 l	DUNN, SEAN M.	00-42-44-19-01-004-011.0	1	\$6,906.46	\$6,906.46	626.8054118	\$626.81	
	9068 PINION DR LAKE WORTH, FL 33467-1030	PALM BEACH RANCHETTES UNIT A LOT 11 SEC D						



PALM BEACH RANCHETTES SPECIAL ASSESSMENT PROGRAM WATER MAIN EXTENSION PROJECT

FUND .	AGENCY	ORG	COMMISSION DISTRICT	SECTION	TOWNSHI	P RANGE	
4013	721	W021	6 TONY MASILOTTI	19	44S	42E	
				20	448	42E	

No.	Homeowner/Mailing Address	PCN/Legal Description	Parcel	Cost/Per Parcel	Total Assessment	Annual Cost/Per Parcel	Annual Cost/Per Year	Notes
56 HA	ART, GLENN S.	00-42-44-19-01-004-012.0	1	\$6,906.46	\$6,906.46	626.8054118	\$626.81	
	24 PINION DR KE WORTH, FL 33467-1030	PALM BEACH RANCHETTES UNIT A LT 12 SEC D						
57 M/	ASCHIN, JOHN & ALLISON	00-42-44-19-01-004-013.0	1	\$6,906.46	\$6,906.46	626.8054118	\$626.81	
	77 YEARLING DR AKE WORTH, FL 33467-1043	PALM BEACH RANCHETTES UNIT A LOT 13 SEC D						
58 CL	LAYTON, THOMAS J. & LINDA	00-42-44-19-01-004-014.0	1	\$6,906.46	\$6,906.46	626.8054118	\$626.81	
	31 YEARLING DR KE WORTH, FL 33467-1043	PALM BEACH RANCHETTS UNIT A LOT 14 SEC D						
59 RE	EID, BYRON V.	00-42-44-19-01-004-015.0	1	\$6,906.46	\$6,906.46	626.8054118	\$626.81	
	93 YEARLING DR IKE WORTH, FL 33467-1043	RALM BEACH RANCHETTES UNIT A LT 15 SEC D						
60 PE	ENA, MOSES	00-42-44-19-01-004-016.0	1	\$6,906.46	\$6,906.46	626.8054118	\$626.81	
	55 YEARLING DR KE WORTH, FL 33467-1043	PALM BEACH RANCHETTES UNIT A LOT 16 SEC D						



PALM BEACH RANCHETTES SPECIAL ASSESSMENT PROGRAM WATER MAIN EXTENSION PROJECT

FUND AGENCY ORG	COMMISSION DISTRICT	SECTION	TOWNSH	P RANGE
4013 721 W021	6 TONY MASILOTTI	19	44S	42E
		20	448	42E

No.	Homeowner/Mailing Address	PCN/Legal Description	Parcel	Cost/Per Parcel	Total Assessment	Annual Cost/Per Parcel	Annual Cost/Per Year	Notes
61 BF	REZNEN, MICHAEL & DIANNE	00-42-44-19-01-004-017.0	1	\$6,906.46	\$6,906.46	626.8054118	\$626.81	
	11 YEARLING DR KE WORTH, FL 33467-1043	PALM BEACH RANCHETTES UNIT A LOT 17 SEC D						
62 AL	LEN, DAVID	00-42-44-19-01-004-018.0	1	\$6,906.46	\$6,906.46	626.8054118	\$626.81	
	69 YEARLING DR KE WORTH, FL 33467-1041	PALM BEACH RANCHETTES UNIT A LOT 18 SEC D						
63 W	ATKINS, GREG S. & MARILYN A.	00-42-44-19-01-004-019.0	1	\$6,906.46	\$6,906.46	626.8054118	\$626.81	
	29 YEARLING DR KE WORTH, FL 33467-1041	PALM BEACH RANCHETTES UNIT A LOT 19 SEC D						
64 KC	DNG, K. W. & CELINE	00-42-44-19-01-004-020.0	. 1	\$6,906.46	\$6,906.46	626.8054118	\$626.81	
	348 SW 67TH TER AMI, FL 33193-5590	PALM BEACH RANCHETTES UNIT A LOT 20 SEC D						
65 KC	DNG, K. W. & CELINE	00-42-44-19-01-004-021.0	. 1	\$6,906.46	\$6,906.46	626.8054118	\$626.81	
	348 SW 67TH TER AMI, FL 33193-5590	PALM BEACH RANCHETTES UNIT A LOT 21 SEC D						



PALM BEACH RANCHETTES SPECIAL ASSESSMENT PROGRAM WATER MAIN EXTENSION PROJECT

FUND	AGENC'	/ ORG	COMMISSION DISTRICT	SECTION	TOWNSHI	P RANGE	
4013	721	W021	6 TONY MASILOTTI	19	44S	42E	"
				20	44S	42E	

No.	Homeowner/Mailing Address	PCN/Legal Description	Parcel	Cost/Per Parcel	Total Assessment	Annual Cost/Per Parcel	Annual Cost/Per Year	Notes
66 KC	DNG, K. W. & CELINE	00-42-44-19-01-004-022.0	1	\$6,906.46	\$6,906.46	626.8054118	\$626.81	
	3348 SW 67TH TER IAMI, FL 33193-5590	PALM BEACH RANCHETTES UNIT A LOT 22 SEC D						
67 BE	EATY, DINA ANN	00-42-44-19-01-004-023.0	1	\$6,906.46	\$6,906.46	626.8054118	\$626.81	
	065 YEARLING DR AKE WORTH, FL 33467-1041	PALM BEACH RANCHETTES UNIT A LOT 23 SEC D						
68 ST	TOREY, CHRISTOPHER S. & TAMI C.	00-42-44-19-01-004-024.0	Í	\$6,906.46	\$6,906.46	626.8054118	\$626.81	
	021 YEARLING DR AKE WORTH, FL 33467-1041	PALM BEACH RANCHETTES UNIT A LOT 24 SEC D						
69 FI	SHEL, BRAD	00-42-44-19-01-005-001.0	1	\$6,906.46	\$6,906.46	626.8054118	\$626.81	
	978 YEARLING DR AKE WORTH, FL 33467-1044	PALM BEACH RANCHETTES UNIT A LOT 1 SEC E						
70 PA	ADICH, THEODORE	00-42-44-19-01-005-002.0	1	\$6,906.46	\$6,906.46	626.8054118	\$626.81	
	32 YEARLING DR KE WORTH, FL 33467-1044	PALM BEACH RANCHETTES UNIT A LOT 2 SEC E						



PALM BEACH RANCHETTES SPECIAL ASSESSMENT PROGRAM WATER MAIN EXTENSION PROJECT

FUND AGENCY ORG	COMMISSION DISTRICT	SECTION	TOWNSHI	P RANGE	
4013 721 W021	6 TONY MASILOTTI	19	44S	42E	
		20	448	42E	

No.	Homeowner/Mailing Address	PCN/Legal Description	Parcel	Cost/Per Parcel	Total Assessment	Annual Cost/Per Parcel	Annual Cost/Per Year	Notes
71 F	PERLONGO, ROBERT F. & BARBARA J.	00-42-44-19-01-005-003.0	1	\$6,906.46	\$6,906.46	626.8054118	\$626.81	
	9394 YEARLING DR LAKE WORTH, FL 33467-1044	PALM BEACH RANCHETTES UNIT A LOT 3 SEC E						
72 E	BAGLIETTO, ELIZABETH A.	00-42-44-19-01-005-004.0	1	\$6,906.46	\$6,906.46	626.8054118	\$626.81	
•	* * Confidential Record * *	PALM BEACH RANCHETTES UNIT A LT 4 SEC E						
Ş	WADE, LARRY B. & BRENDA E. 9312 YEARLING DR LAKE WORTH, FL 33467-1044	00-42-44-19-01-005-005.0 PALM BEACH RANCHETTES UNIT A LOT 5 SEC E	1	\$6,906.46	\$6,906.46	626.8054118	\$626.81	
9	PADICH CHRISTOPHER & 9270 YEARLING DR LAKE WORTH, FL 33467-1042	00-42-44-19-01-005-006.0 PALM BEACH RANCHETTES UNIT A LT 6 SEC E	1	\$6,906.46	\$6,906.46	626.8054118	\$626.81	
9	FERNANDEZ, ROBERT III 0230 YEARLING DR LAKE WORTH, FL 33467-1042	00-42-44-19-01-005-007.0 PALM BEACH RANCHETTES UNIT A LOT 7 SEC E	1	\$6,906.46	\$6,906.46	626.8054118	\$626.81	



PALM BEACH RANCHETTES SPECIAL ASSESSMENT PROGRAM WATER MAIN EXTENSION PROJECT

FUND	AGENCY	ORG	COMMISSION DISTRICT	SECTION	TOWNSHI	P RANGE
4013	721	W021	6 TONY MASILOTTI	19	44S	42E
		J		20	448	42E

<u>No.</u>	Homeowner/Mailing Address	PCN/Legal Description	Parcel	Cost/Per Parcel	Total Assessment	Annual Cost/Per Parcel	Annual Cost/Per Year	Notes
76 D	DE OLIVEIRA, VIRGIL J. & MARILEE	00-42-44-19-01-005-008.0	1	\$6,906.46	\$6,906.46	626.8054118	\$626.81	
	185 PALOMINO DR AKE WORTH, FL 33467-1023	PALM BEACH RANCHETTES UNIT A LOT 8 SEC E						
77 S	SHIM, MARJORIE (TR)	00-42-44-19-01-005-009.0	1	\$6,906.46	\$6,906.46	626.8054118	\$626.81	
	38 NE 16TH CT ORT LAUDERDALE, FL 33305-3012	PALM BEACH RANCHETTES UNIT A LOT 9 SEC E						
78 S	SHIM, MARJORIE E. (TR)	00-42-44-19-01-005-010.0	. 1	\$6,906.46	\$6,906.46	626.8054118	\$626.81	
-	112 YEARLING DR AKE WORTH, FL 33467-1042	PALM BEACH RANCHETTES UNIT A LOT 10 SEC E						
79 P	POWERS, G. FRED	00-42-44-19-01-005-011.0	1	\$6,906.46	\$6,906.46	626.8054118	\$626.81	
_	066 YEARLING DR AKE WORTH, FL 33467-1042	PALM BEACH RANCHETTES UNIT A LOT 11 SEC E						
80 B	ROWN JANICE &	00-42-44-19-01-005-012.0	1	\$6,906.46	\$6,906.46	626.8054118	\$626.81	
_	181 FRONTIER AVE AKE WORTH, FL 33467-1053	PALM BEACH RANCHETTES UNIT A LOT 12 SEC E						



PALM BEACH RANCHETTES SPECIAL ASSESSMENT PROGRAM WATER MAIN EXTENSION PROJECT

r	AGENCY	r ORG	COMMISSION DISTRICT	SECTION	TOWNSHI	P RANGE
4013	721	W021	6 TONY MASILOTTI	19	448	42E
			·	20	448	42E

No.	Homeowner/Mailing Address	PCN/Legal Description	Parcel	Cost/Per Parcel	Total Assessment	Annual Cost/Per Parcel	Annual Cost/Per Year	Notes
81 (GALEANO, MIGUEL & ZAYDA	00-42-44-19-01-005-013.0	1	\$6,906.46	\$6,906.46	626.8054118	\$626.81	Notes
	9479 PALOMINO DR LAKE WORTH, FL 33467-1025	PALM BEACH RANCHETTES UNIT A LOT 13 SEC E						~
82 (CORTES, STEVEN J.	00-42-44-19-01-005-014.0	1	\$6,906.46	\$6,906.46	626.8054118	\$626.81	
	9433 PALOMINO DR LAKE WORTH, FL 33467-1025	PALM BEACH RANCHETTES UNIT A LOT 14 SEC E						
83 \$	SHERROD, DEMETRIUS	00-42-44-19-01-005-015.0	1	\$6,906.46	\$6,906.46	626.8054118	\$626.81	
	9395 PALOMINO DR LAKE WORTH, FL 33467-1025	PALM BEACH RANCHETTES UNIT A LOT 15 SEC E						
84 7	TANSINI, PEDRO & JENNIFER	00-42-44-19-01-005-016.0	1	\$6,906.46	\$6,906.46	626.8054118	\$626.81	
	9351 PALOMINO DR LAKE WORTH, FL 33467-1025	PALM BEACH RANCHETTES UNIT A LOT 16 SEC E						
85 L	JNGER WENDY S	00-42-44-19-01-005-017.0	1	\$6,906.46	\$6,906.46	626.8054118	\$626.81	
	9313 PALOMINO DR LAKE WORTH, FL 33467-1025	PALM BEACH RANCHETTES UNIT A LT 17 SEC E						



PALM BEACH RANCHETTES SPECIAL ASSESSMENT PROGRAM WATER MAIN EXTENSION PROJECT

FUND AGENCY ORG	COMMISSION DISTRICT	SECTION	TOWNSHI	P RANGE
4013 721 W021	6 TONY MASILOTTI	19	44S	42E
		20	448	42E

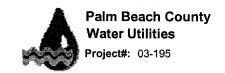
No.	Homeowner/Mailing Address	PCN/Legal Description	Parcel	Cost/Per Parcel	Total Assessment	Annual Cost/Per Parcel	Annual Cost/Per Year	Notes
86 CA	ASTANEDA, MIGUEL A.	00-42-44-19-01-005-018.0	. 1	\$6,906.46	\$6,906.46	626.8054118	\$626.81	
	166 SW 25TH AVE #C DYNTON BEACH, FL 33426-7476	PALM BEACH RANCHETTES UNIT A LOT 18 SEC E						
87 PH	HAM LUAN H	00-42-44-19-01-005-019.0	1	\$6,906.46	\$6,906.46	626.8054118	\$626.81	
	227 PALOMINO DR AKE WORTH, FL 33467-1023	PALM BEACH RANCHETTES UNIT A LOT 19 SEC E						
88 DE	E OLIVEIRA, VIRGIL J. & MARILEE	00-42-44-19-01-005-020.0	1	\$6,906.46	\$6,906.46	626.8054118	\$626.81	
	85 PALOMINO DR KKE WORTH, FL 33467-1023	PALM BEACH RANCHETTES UNIT A LOT 20 SEC E						
89 MC	ORGAN, MARION G.	00-42-44-19-01-005-021.0	. 1	\$6,906.46	\$6,906.46	626.8054118	\$626.81	
	160 PINE HOLLOW RD RAFFORD, PA 15085	RALM BEACH RANCHETTES UNIT A LOT 21 SEC E						
90 FU	JCHSLOCHER STEVEN	00-42-44-19-01-005-022.0	1	\$6,906.46	\$6,906.46	626.8054118	\$626.81	
	09 PALOMINO DR KE WORTH, FL 33467-1023	PALM BEACH RANCHETTES UNIT A LOT 22 SEC E						



PALM BEACH RANCHETTES SPECIAL ASSESSMENT PROGRAM WATER MAIN EXTENSION PROJECT

FUND	AGENCY	ORG	COMMISSION DISTRICT	SECTION	TOWNSHI	P RANGE
4013	721	W021	6 TONY MASILOTTI	19	44S	42E
		j		20	448	42E

No.	Homeowner/Mailing Address	PCN/Legal Description	Parcel	Cost/Per Parcel	Total Assessment	Annual Cost/Per Parcel	Annual Cost/Per Year	Notes
91 D	OUGHERTY, PAUL R. & NANETTE C.	00-42-44-19-01-005-023.0	1	\$6,906.46	\$6,906.46	626.8054118	\$626.81	
	063 PALOMINO DR AKE WORTH, FL 33467-1023	PALM BEACH RANCHETTES UNIT A LT 23 SEC E						
92 SI	MITH, JAMES M. & TERESA A.	00-42-44-19-01-005-024.0	1	\$6,906.46	\$6,906.46	626.8054118	\$626.81	
	229 FRONTIER AVE AKE WORTH, FL 33467-1054	PALM BEACH RANCHETTES UNIT A LOT 24 SEC E						
93 BI	LOODWORTH, RICHARD & HELEN J.	00-42-44-19-01-006-001.0	1	\$6,906.46	\$6,906.46	626.8054118	\$626.81	
-	475 CUSTER AVE AKE WORTH, FL 33467-1005	PALM BEACH RANCHETTES UNIT A LOT 1 SEC F						
94 D	UNFORD, LINDA B.	00-42-44-19-01-006-002.0	1	\$6,906.46	\$6,906.46	626.8054118	\$626.81	
_	431 CUSTER AVE AKE WORTH, FL 33467-1005	RALM BEACH RANCHETTES UNIT A LOT 2 SEC F						
95 B	ATOR, CHRISTOPHER G.	00-42-44-19-01-006-003.0	1	\$6,906.46	\$6,906.46	626.8054118	\$626.81	
	891 CUSTER AVE AKE WORTH, FL 33467-1003	PALM BEACH RANCHETTES UNIT A LOT 3 SEC F		4				



PALM BEACH RANCHETTES SPECIAL ASSESSMENT PROGRAM WATER MAIN EXTENSION PROJECT

FUND AGENCY ORG	COMMISSION DISTRICT	SECTION	TOWNSHI	P RANGE
4013 721 W021	6 TONY MASILOTTI	19	448	42E
		20	44S	42E

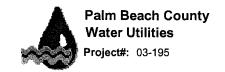
No.	Homeowner/Mailing Address	PCN/Legal Description	Parcel	Cost/Per Parcel	Total Assessment	Annual Cost/Per Parcel	Annual Cost/Per Year	Notes
96 C	ONNOR, DANIEL R. & JANET C.	00-42-44-19-01-006-004.0	1	\$6,906.46	\$6,906.46	626.8054118	\$626.81	
	349 CUSTER AVE AKE WORTH, FL 33467-1003	PALM BEACH RANCHETTES UNIT A LOT 4 SEC F						
97 B	ALCH, JACK R. & KATHLEEN	00-42-44-19-01-006-005.0	1	\$6,906.46	\$6,906.46	626.8054118	\$626.81	
	303 CUSTER AVE AKE WORTH, FL 33467-1003	PALM BEACH RANCHETTES UNIT A LOT 5 SEC F						
98 A	ANONSEN, ERIC K.	00-42-44-19-01-006-006.0	1	\$6,906.46	\$6,906.46	626.8054118	\$626.81	
	720 PALOMINO DR AKE WORTH, FL 33467-1019	PALM BEACH RANCHETTES UNIT A LOT 6 SEC F						
99 S	TOUGHTON, JOHN H. & AVA K.	00-42-44-19-01-007-001.0	1	\$6,906.46	\$6,906.46	626.8054118	\$626.81	
_	470 CUSTER AVE AKE WORTH, FL 33467-1006	PALM BEACH RANCHETTES UNIT A LOT 1 SEC G						
100 B	ACHMAN, CHARLES H. JR. & CECILIA	00-42-44-19-01-007-002.0	1	\$6,906.46	\$6,906.46	626.8054118	\$626.81	
	434 CUSTER AVE AKE WORTH, FL 33467-1006	PALM BEACH RANCHETTES UNIT A LOT 2 SEC G						



PALM BEACH RANCHETTES SPECIAL ASSESSMENT PROGRAM WATER MAIN EXTENSION PROJECT

F	AGENCY	ORG	COMMISSION DISTRICT	SECTION	TOWNSHI	P RANGE	
4013	721	W021	6 TONY MASILOTTI	19	44S	42E	
				20	448	42E	

No.	Homeowner/Mailing Address	PCN/Legal Description	Parcel	Cost/Per Parcel	Total Assessment	Annual Cost/Per Parcel	Annual Cost/Per Year	Notes
101 (OPALACZ DEBORAH A	00-42-44-19-01-007-003.0	1	\$6,906.46	\$6,906.46	626.8054118	\$626.81	
	3392 CUSTER AVE LAKE WORTH, FL 33467-1004	PALM BEACH RANCHETTES UNIT A LOT 3 SEC G						
102	GONZALEZ LUIS JR	00-42-44-19-01-007-004.0	1	\$6,906.46	\$6,906.46	626.8054118	\$626.81	
	3344 CUSTER AVE LAKE WORTH, FL 33467-1004	PALM BEACH RANCHETTES UNIT A LOT 4 SEC G						
103 [DARR, THOMAS J. & STACEY G.	00-42-44-19-01-007-005.0	1	\$6,906.46	\$6,906.46	626.8054118	\$626.81	
	3302 CUSTER AVE LAKE WORTH, FL 33467-1004	PALM BEACH RANCHETTES UNIT A LOT 5 SEC G						
104 (GONZALEZ, MANUEL & JOYCE S.	00-42-44-19-01-007-006.0	1	\$6,906.46	\$6,906.46	626.8054118	\$626.81	
	3262 CUSTER AVE LAKE WORTH, FL 33467-1004	PALM BEACH RANCHETTES UNIT A LOT 6 SEC G						
105 [DAVIS, BRIAN H. (TR) & PATRICIA A. (TR)	00-42-44-19-01-007-007.0	1	\$6,906.46	\$6,906.46	626.8054118	\$626.81	
	3267 FARGO AVE LAKE WORTH, FL 33467-1013	PALM BEACH RANCHETTES UNIT A LOT 7 SEC G						



PALM BEACH RANCHETTES SPECIAL ASSESSMENT PROGRAM WATER MAIN EXTENSION PROJECT

FUND	AGENCY	r org	COMMISSION DISTRICT	SECTION	TOWNSH	P RANGE
4013	721	W021	6 TONY MASILOTTI	19	44S	42E
				20	448	42E

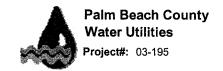
No.	Homeowner/Mailing Address	PCN/Legal Description	Parcel	Cost/Per Parcel	Total Assessment	Annual Cost/Per Parcel	Annual Cost/Per Year	Notes
106 D	AVIDSON, ROBERT M. & GLORIA J.	00-42-44-19-01-007-008.0	1	\$6,906.46	\$6,906.46	626.8054118	\$626.81	
	309 FARGO AVE AKE WORTH, FL 33467-1013	PALM BEACH RANCHETTES UNIT A LOT 8 SEC G						
107 CI	HAPMAN, DAVID A.	00-42-44-19-01-007-009.0	1	\$6,906.46	\$6,906.46	626.8054118	\$626.81	
	349 FARGO AVE AKE WORTH, FL 33467-1013	PALM BEACH RANCHETTES UNIT A LOT 9 SEC G					*	
108 NI	ICHOLS, RAYMOND C. & CATHIE	00-42-44-19-01-007-010.0	1	\$6,906.46	\$6,906.46	626.8054118	\$626.81	
	391 FARGO AVE AKE WORTH, FL 33467-1013	PALM BEACH RANCHETTES UNIT A LOT 10 SEC G						
109 ST	TINNETT, ROSEMARIE	00-42-44-19-01-007-011.0	1	\$6,906.46	\$6,906.46	626.8054118	\$626.81	
	133 FARGO AVE AKE WORTH, FL 33467-1015	PALM BEACH RANCHETTES UNIT A LOT 11 SEC G						
110 BI	ERNAT, DEAN A. & PATRICIA M.	00-42-44-19-01-007-012.0	1	\$6,906.46	\$6,906.46	626.8054118	\$626.81	
	175 FARGO AVE AKE WORTH, FL 33467-1015	PALM BEACH RANCHETTES UNIT A LT 12 SEC G						



PALM BEACH RANCHETTES SPECIAL ASSESSMENT PROGRAM WATER MAIN EXTENSION PROJECT

FUND AGENCY ORG	COMMISSION DISTRICT	SECTION	TOWNSH	IP RANGE
4013 721 W021	6 TONY MASILOTTI	19	448	42E
		20	448	42E

No.	Homeowner/Mailing Address	PCN/Legal Description	Parcel	Cost/Per Parcel	Total Assessment	Annual Cost/Per Parcel	Annual Cost/Per Year	Notes
111	ROCHFORD, MICHAEL	00-42-44-19-01-008-001.0	1	\$6,906.46	\$6,906.46	626.8054118	\$626.81	
	9478 PALOMINO DR LAKE WORTH, FL 33467-1026	PALM BEACH RANCHETTES UNIT A LOT 1 SEC H						
112	2 DONATO, BASIL	00-42-44-19-01-008-002.0	1	\$6,906.46	\$6,906.46	626.8054118	\$626.81	
	9434 PALOMINO DR LAKE WORTH, FL 33467-1026	PALM BEACH RANCHETTES UNIT A LOT 2 SEC H						
113	BITGOOD, ROBERT D. & SANDRA L.	00-42-44-19-01-008-003.0	1	\$6,906.46	\$6,906.46	626.8054118	\$626.81	
	9396 PALOMINO DR LAKE WORTH, FL 33467-1026	PALM BEACH RANCHETTES UNIT A LT 3 SEC H					•	
114	SWEET, RAYMOND S. & PAMELA L.	00-42-44-19-01-008-004.0	1	\$6,906.46	\$6,906.46	626.8054118	\$626.81	
	9354 PALOMINO DR LAKE WORTH, FL 33467-1026	PALM BEACH RANCHETTES UNIT A LOT 4 SEC H						
115	5 MYERSCOUGH, DONALD L. & PATRICIA	00-42-44-19-01-008-005.0	1	\$6,906.46	\$6,906.46	626.8054118	\$626.81	
	9312 PALOMINO DR LAKE WORTH, FL 33467-1026	PALM BEACH RANCHETTES UNIT A LOT 5 SEC H						



PALM BEACH RANCHETTES SPECIAL ASSESSMENT PROGRAM WATER MAIN EXTENSION PROJECT

FUND .	AGENCY	ORG	COMMISSION DISTRICT	SECTION	TOWNSH	P RANGE	
4013	721	W021	6 TONY MASILOTTI	19	44S	42E	
				20	448	42E	

No.	Homeowner/Mailing Address	PCN/Legal Description	Parcel	Cost/Per Parcel	Total Assessment	Annual Cost/Per Parcel	Annual Cost/Per Year	Notes
116 SI	EGEL, ROY M.	00-42-44-19-01-008-006.0	1	\$6,906.46	\$6,906.46	626.8054118	\$626.81	
	68 PALOMINO DR KE WORTH, FL 33467-1024	PALM BEACH RANCHETTES UNIT A LOT 6 SEC H						
117 HC	DLSTON, SCOTT	00-42-44-19-01-008-007.0	1	\$6,906.46	\$6,906.46	626.8054118	\$626.81	
	30 PALOMINO DR KE WORTH, FL 33467-1024	PALM BEACH RANCHETTES UNIT A LOT 7 SEC H						
118 RA	YSIDE, LARRY E. & GAIL M.	00-42-44-19-01-008-008.0	1	\$6,906.46	\$6,906.46	626.8054118	\$626.81	
	84 PALOMINO DR KE WORTH, FL 33467-1024	PALM BEACH RANCHETTES UNIT A LOT 8 SEC H						
	ADLEY, JOHN W. & ELIZABETH (ET AL TR PLRS)	00-42-44-19-01-008-009.0	. 1	\$6,906.46	\$6,906.46	626.8054118	\$626.81	
	46 PALOMINO DR KE WORTH, FL 33467-1024	PALM BEACH RANCHETTES UNIT A LOT 9 SEC H						
120 TO	RO, JAIME A. & MAGDA L.	00-42-44-19-01-008-010.0	1	\$6,906.46	\$6,906.46	626.8054118	\$626.81	
	10 PALOMINO DR KE WORTH, FL 33467-1024	PALM BEACH RANCHETTES UNIT A LOT 10 SEC H						



PALM BEACH RANCHETTES SPECIAL ASSESSMENT PROGRAM WATER MAIN EXTENSION PROJECT

FUND AGENCY ORG	COMMISSION DISTRICT	SECTION	TOWNSH	IP RANGE
4013 721 W021	6 TONY MASILOTTI	19	44S	42E
		20	448	42E

No.	Homeowner/Mailing Address	PCN/Legal Description	Parcel	Cost/Per Parcel	Total Assessment	Annual Cost/Per Parcel	Annual Cost/Per Year	Notes
121 RL	JBANO, DAVID & MIRIAM	00-42-44-19-01-008-011.0	. 1	\$6,906.46	\$6,906.46	626.8054118	\$626.81	
	64 PALOMINO DR KE WORTH, FL 33467-1024	PALM BEACH RANCHETTES UNIT A LT 11 SEC H						
122 M	ORALES, PETER & SUSAN L. MCKENNA	00-42-44-19-01-008-012.0	· 1	\$6,906.46	\$6,906.46	626.8054118	\$626.81	
	61 FRONTIER AVE IKE WORTH, FL 33467-1047	PALM BEACH RANCHETTES UNIT A LOT 12 SEC H						
123 M/	ALLARD, NEIL S. & CORNEILLE L.	00-42-44-19-01-008-013.0	1	\$6,906.46	\$6,906.46	626.8054118	\$626.81	
	06 FARGO AVE KE WORTH, FL 33467-1051	PALM BEACH RANCHETTES UNIT A LOT 13 SEC H						
124 KC	OSKAN, PATRICK D,	00-42-44-19-01-008-014.0	1	\$6,906.46	\$6,906.46	626.8054118	\$626.81	
	37 RODEO DR KE WORTH, FL 33467-1039	PALM BEACH RANCHETTES UNIT A LOT 14 SEC H						
125 SH	IARPE, LARRY D. & SUSAN C.	00-42-44-19-01-008-015.0	1	\$6,906.46	\$6,906.46	626.8054118	\$626.81	
	93 RODEO DR KE WORTH, FL 33467-1037	PALM BEACH RANCHETTES UNIT A LOT 15 SEC H						



PALM BEACH RANCHETTES SPECIAL ASSESSMENT PROGRAM WATER MAIN EXTENSION PROJECT

FUND	AGENC'	Y ORG	COMMISSION DISTRICT	SECTION	TOWNSHI	P RANGE	
4013	721	W021	6 TONY MASILOTTI	19	448	42E	1
				20	448	42E	

No.	Homeowner/Mailing Address	PCN/Legal Description	Parcel	Cost/Per Parcel	Total Assessment	Annual Cost/Per Parcel	Annual Cost/Per Year	Notes
126 V	ALERIO, THOMAS L. & MARIA	00-42-44-19-01-008-016.0	1	\$6,906.46	\$6,906.46	626.8054118	\$626.81	
	853 RODEO DR AKE WORTH, FL 33467-1037	PALM BEACH RANCHETTES UNIT A LOT 16 SEC H						
127 M	URDOCH, ROBERT T. SR. & JOAN P.	00-42-44-19-01-008-017.0	1	\$6,906.46	\$6,906.46	626.8054118	\$626.81	
	311 RODEO DR AKE WORTH, FL 33467-1037	PALM BEACH RANCHETTES UNIT A LOT 17 SEC H						
128 D	DUGHERTY, JOHN	00-42-44-19-01-008-018.0	1	\$6,906.46	\$6,906.46	626.8054118	\$626.81	
	269 RODEO DR AKE WORTH, FL 33467-1037	PALM BEACH RANCHETTES UNIT A LT 18 SEC H						
129 Bl	JRKE, JOHN F. JR. & DONNA L.	00-42-44-19-01-008-019.0	1	\$6,906.46	\$6,906.46	626.8054118	\$626.81	
	31 RODEO DR AKE WORTH, FL 33467-1037	PALM BEACH RANCHETTES UNIT A LOT 19 SEC H						
130 SC	DHN NATALIE &	00-42-44-19-01-008-020.0	1	\$6,906.46	\$6,906.46	626.8054118	\$626.81	
	85 RODEO DR KE WORTH, FL 33467-1037	PALM BEACH RANCHETTES UNIT A LOT 20 SEC H						



PALM BEACH RANCHETTES SPECIAL ASSESSMENT PROGRAM WATER MAIN EXTENSION PROJECT

FUND	AGENCY	ORG	COMMISSION DISTRICT	SECTION	LTOWNSH	P RANGE
4013	721	W021	6 TONY MASILOTTI	19	448	42E
				20	44S	42E

No.	Homeowner/Mailing Address	PCN/Legal Description	Parcel	Cost/Per Parcel	Total Assessment	Annual Cost/Per Parcel	Annual Cost/Per Year	Notes
131 (COOMBS, THOMAS E. & SHERI E.	00-42-44-19-01-008-021.0	1	\$6,906.46	\$6,906.46	626.8054118	\$626.81	
	9147 RODEO DR AKE WORTH, FL 33467-1037	PALM BEACH RANCHETTES UNIT A LT 21 SEC H						
132	MIELE, LORRAINE	00-42-44-19-01-008-022.0	1	\$6,906.46	\$6,906.46	626.8054118	\$626.81	
_	0107 RODEO DR AKE WORTH, FL 33467-1037	PALM BEACH RANCHETTES UNIT A LOT 22 SEC H						
133 F	PETREYE, DAVID R. & SHIRLEY D.	00-42-44-19-01-008-023.0	1	\$6,906.46	\$6,906.46	626.8054118	\$626.81	
_	065 RODEO DR AKE WORTH, FL 33467-1037	PALM BEACH RANCHETTES UNIT A LOT 23 SEC H						
134 J	ACKSON, SAMUEL JR. & CAROLYN	00-42-44-19-01-008-024.0	1	\$6,906.46	\$6,906.46	626.8054118	\$626.81	
	025 RODEO DR AKE WORTH, FL 33467-1037	PALM BEACH RANCHETTES UNIT A LOT 24 SEC H						
	CHALLER, ANDREW F. & W.F. JR. & F. D. CHALLER	00-42-44-19-01-009-001.0	1	\$6,906.46	\$6,906.46	626.8054118	\$626.81	
	4306 WELLINGTON TRC VELLINGTON, FL 33414-1003	PALM BEACH RANCHETTES UNIT A LOT 1 SEC J						



PALM BEACH RANCHETTES SPECIAL ASSESSMENT PROGRAM WATER MAIN EXTENSION PROJECT

FUND AGENCY ORG	COMMISSION DISTRICT	SECTION	TOWNSH	IP RANGE	
. 4013 721 W021	6 TONY MASILOTTI	19	448	42E	
		20	448	42E	

No.	Homeowner/Mailing Address	PCN/Legal Description	Parcel	Cost/Per Parcel	Total Assessment	Annual Cost/Per Parcel	Annual Cost/Per Year	Notes
136 N	IEVAD, JAMES D. & GERRI	00-42-44-19-01-009-002.0	1	\$6,906.46	\$6,906.46	626.8054118	\$626.81	
	1436 RODEO DR AKE WORTH, FL 33467-1040	PALM BEACH RANCHETTES UNIT A LOT 2 SEC J						
137 K	ENNAMER, WALTER & DENNIS R.	00-42-44-19-01-009-003.0	1	\$6,906.46	\$6,906.46	626.8054118	\$626.81	
_	394 RODEO DR AKE WORTH, FL 33467-1038	PALM BEACH RANCHETTES UNIT A LOT 3 SEC J						
138 F	PIEDRA, ORESTES A.	00-42-44-19-01-009-004.0	1	\$6,906.46	\$6,906.46	626.8054118	\$626.81	
	.792 DORCHESTER MEWS VEST PALM BEACH, FL 33415-1336	PALM BEACH RANCHETTES UNIT A LOT 4 SEC J						
139 S	SAVAGE, MICHAEL J. & INEZ	00-42-44-19-01-009-005.0	1	\$6,906.46	\$6,906.46	626.8054118	\$626.81	
	312 RODEO DR AKE WORTH, FL 33467-1038	PALM BEACH RANCHETTES UNIT A LOT 5 SEC J						
140 J	ORDAN, ALBERT & CAROLYN A.	00-42-44-19-01-009-006.0	1	\$6,906.46	\$6,906,46	626.8054118	\$626.81	
_	268 RODEO DR AKE WORTH, FL 33467-1038	PALM BEACH RANCHETTES UNIT A LT 6 SEC J		, .,	\$41000.TO	320.000 1110	Ψ020.01	



PALM BEACH RANCHETTES SPECIAL ASSESSMENT PROGRAM WATER MAIN EXTENSION PROJECT

FUND	AGENC'	Y ORG	COMMISSION DISTRICT	SECTION	TOWNSH	P RANGE
4013	721	W021	6 TONY MASILOTTI	19	44S	42E
				20	448	42E

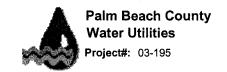
No.	Homeowner/Mailing Address	PCN/Legal Description	Parcel	Cost/Per Parcel	Total Assessment	Annual Cost/Per Parcel	Annual Cost/Per Year	Notes
141 /	ANDRE, LESLIE H.	00-42-44-19-01-009-007.0	1	\$6,906.46	\$6,906.46	626.8054118	\$626.81	
	9230 RODEO DR LAKE WORTH, FL 33467-1038	PALM BEACH RANCHETTES UNIT A LOT 7 SEC J						
142	KNAPP, KELLY	00-42-44-19-01-009-008.0	1	\$6,906.46	\$6,906.46	626.8054118	\$626.81	
	9190 RODEO DR LAKE WORTH, FL 33467	PALM BEACH RANCHETTES UNIT A LOT 8 SEC J						
143 l	. T. G. INCORPORATED	00-42-44-19-01-009-009.0	1	\$6,906.46	\$6,906.46	626.8054118	\$626.81	
	9148 RODEO DR LAKE WORTH, FL 33467-1038	PALM BEACH RANCHETTES UNIT A LOT 9 SEC J						
	ARIANNEJAD, HOSSEIN & ROYA T BEHBOUDI H/W)	00-42-44-19-01-009-010.0	. 1	\$6,906.46	\$6,906.46	626.8054118	\$626.81	
	9106 RODEO DR LAKE WORTH, FL 33467-1038	PALM BEACH RANCHETTES UNIT A LT 10 SEC J						
145 E	EINSTEDER, JEFFREY & CAROLYN	00-42-44-19-01-009-011.0	1	\$6,906.46	\$6,906.46	626.8054118	\$626.81	
	9064 RODEO DR LAKE WORTH, FL 33467-1038	PALM BEACH RANCHETTES UNIT A LOT 11 SEC J		·				



PALM BEACH RANCHETTES SPECIAL ASSESSMENT PROGRAM WATER MAIN EXTENSION PROJECT

FUND AGEN	CY ORG	COMMISSION DISTRICT	SECTION	TOWNSHI	P RANGE	
4013 721	W021	6 TONY MASILOTTI	19	448	42E	
			20	44S	42E	

No.	Homeowner/Mailing Address	PCN/Legal Description	Parcel	Cost/Per Parcel	Total Assessment	Annual Cost/Per Parcel	Annual Cost/Per Year	Notes
146 CH	IN, T. & WONG SUE	00-42-44-19-01-009-012.0	1	\$6,906.46	\$6,906.46	626.8054118	\$626.81	
	GREENACRES AVE ARSDALE, NY 10583-1414	PALM BEACH RANCHETTES UNIT A LOT 12 SEC J						
147 NAI	LEPA, JANUSZ	00-42-44-19-01-009-013.0	1	\$6,906.46	\$6,906.46	626.8054118	\$626.81	
	7 PINTO DR (E WORTH, FL 33467-1035	PALM BEACH RANCHETTES UNIT A LOT 13 SEC J						
•								
148 KAI	HL, KERRY R. & KELLIE.	00-42-44-19-01-009-014.0	1	\$6,906.46	\$6,906.46	626.8054118	\$626.81	
	5 PINTO DR KE WORTH, FL 33467-1035	PALM BEACH RANCHETTES UNIT A LOT 14 SEC J						
149 NO	RTH, TRECIA E.	00-42-44-19-01-009-015.0	1	\$6,906.46	\$6,906.46	626.8054118	\$626.81	
	3 PINTO DR (E WORTH, FL 33467-1035	PALM BEACH RANCHETTES UNIT A LOT 15 SEC J			, ,		,	
150 ES	COBAR LIA	00-42-44-19-01-009-016.0	1	\$6,906.46	\$6,906.46	626.8054118	\$626.81	
	1 PINTO DR (E WORTH, FL 33467-1035	PALM BEACH RANCHETTES UNIT A LOT 16 SEC J						



PALM BEACH RANCHETTES SPECIAL ASSESSMENT PROGRAM WATER MAIN EXTENSION PROJECT

FUND AGENCY ORG	COMMISSION DISTRICT	SECTION	TOWNSH	IP RANGE	
4013 721 W021	6 TONY MASILOTTI	19	448	42E	
		20	448	42E	

No.	Homeowner/Mailing Address	PCN/Legal Description	Parcel	Cost/Per Parcel	Total Assessment	Annual Cost/Per Parcel	Annual Cost/Per Year	Notes
151 F	PERRY, STUART W.	00-42-44-19-01-009-017.0	1	\$6,906.46	\$6,906.46	626.8054118	\$626.81	
	9315 PINTO DR LAKE WORTH, FL 33467-1035	PALM BEACH RANCHETTES UNIT A LOT 17 SEC J						
152 l	HORVATH, W. J. JR & REBECCA J.	00-42-44-19-01-009-018.0	1	\$6,906.46	\$6,906.46	626.8054118	\$626.81	
	9267 PINTO DR LAKE WORTH, FL 33467-1010	PALM BEACH RANCHETTES UNIT A LT 18 SEC J						
153(CIMA, ANDRE P. & SALLY G.	00-42-44-19-01-009-019.0	1	\$6,906.46	\$6,906.46	626.8054118	\$626.81	
	9227 PINTO DR LAKE WORTH, FL 33467-1010	PALM BEACH RANCHETTES UNIT A LOT 19 SEC J						
154 E	BRANNON, COY & SHEILA M.	00-42-44-19-01-009-020.0	1	\$6,906.46	\$6,906.46	626.8054118	\$626.81	
-	9185 PINTO DR .AKE WORTH, FL 33467-1033	RALM BEACH RANCHETTES UNIT A LOT 20 SEC J						
155 F	FASOLINO UMBERTO &	00-42-44-19-01-009-021.0	1	\$6,906.46	\$6,906.46	626.8054118	\$626.81	
	9145 PINTO DR LAKE WORTH, FL 33467-1033	PALM BEACH RANCHETTES UNIT A LOT 21 SEC J						

Assessments which have not been paid in full within thirty days after completion of the subject improvements for which said assessment was made, will be charged interest at a rate of six and a half (6.5) percent per annum from the date of the acceptance of said improvement by Palm Beach County and shall be payable in twenty equal annual installments of principal and interest.

Jun 29, 2006 13:09:45



PALM BEACH RANCHETTES SPECIAL ASSESSMENT PROGRAM WATER MAIN EXTENSION PROJECT

FUND	AGENCY	ORG	COMMISSION DISTRICT	SECTION	TOWNSHI	P RANGE
4013	721	W021	6 TONY MASILOTTI	19	448	42E
				20	44S	42E

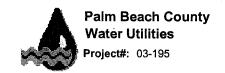
	•					Annual	Annual	
No.	Homeowner/Mailing Address	PCN/Legal Description	Parcel	Cost/Per Parcel	Total Assessment	Cost/Per Parcel	Cost/Per Year	Notes
156 T	ORRES, JUAN M. & MINERVA	00-42-44-19-01-009-022.0	1	\$6,906.46	\$6,906.46	626.8054118	\$626.81	
	593 SUTTON TER S VEST PALM BEACH, FL 33415-4652	PALM BEACH RANCHETTES UNIT A LOT 22 SEC J						
157 N	ACDONALD, GARY	00-42-44-19-01-009-023.0	1	\$6,906.46	\$6,906.46	626.8054118	\$626.81	
	067 PINTO DR AKE WORTH, FL 33467	PALM BEACH RANCHETTES UNIT A LOT 23 SEC J						
158 R	RIVERO JESSICA M &	00-42-44-19-01-009-024.0	1	\$6,906.46	\$6,906.46	626.8054118	\$626.81	
	943 BURLWOOD LN AKE WORTH, FL 33467-1837	PALM BEACH RANCHETTES UNIT A LOT 24 SEC J						
159 P	ATTEN, KEVIN	00-42-44-19-01-010-001.0	1	\$6,906.46	\$6,906.46	626.8054118	\$626.81	
_	478 PINTO DR AKE WORTH, FL 33467-1061	PALM BEACH RANCHETTES UNIT A LOT 1 SEC K						
160 B	ERGER, ROBERT L. & CAROL A.	00-42-44-19-01-010-002.0	1	\$6,906.46	\$6,906.46	626.8054118	\$626.81	
	434 PINTO DR AKE WORTH, FL 33467-1061	PALM BEACH RANCHETTES UNIT A LOT 2 SEC K						



PALM BEACH RANCHETTES SPECIAL ASSESSMENT PROGRAM WATER MAIN EXTENSION PROJECT

FUND	AGENC	r ORG	COMMISSION DISTRICT	SECTION	TOWNSH	P RANGE	
4013	721	W021	6 TONY MASILOTTI	19	448	42E	:
				20	448	42E	

No.	Homeowner/Mailing Address	PCN/Legal Description	Parcel	Cost/Per Parcel	Total Assessment	Annual Cost/Per Parcel	Annual Cost/Per Year	Notes
161	WACKER, BRENT J. & E. ANNETTE	00-42-44-19-01-010-003.0	1	\$6,906.46	\$6,906.46	626.8054118	\$626.81	
	9392 PINTO DR LAKE WORTH, FL 33467-1036	PALM BEACH RANCHETTES UNIT A LOT 3 SEC K						
162	MACHIELA, STEVEN H. & BELINDA C.	00-42-44-19-01-010-004.0	1	\$6,906.46	\$6,906.46	626.8054118	\$626.81	
	9350 PINTO DR LAKE WORTH, FL 33467-1036	PALM BEACH RANCHETTES UNIT A LOT 4 SEC K						
163	READY, WENDA	. 00-42-44-19-01-010-005.0	1	\$6,906.46	\$6,906.46	626.8054118	\$626.81	
	9314 PINTO DR LAKE WORTH, FL 33467-1036	PALM BEACH RANCHETTES UNIT A LOT 5 SEC K						
	THOMAS, BRIAN W. SR. & CAROL G. LENTZ (GRDNS)	00-42-44-19-01-010-006.0	1	\$6,906.46	\$6,906.46	626.8054118	\$626.81	
	9268 PINTO DR LAKE WORTH, FL 33467-1008	PALM BEACH RANCHETTES UNIT A LOT 6 SEC K						
165	DIPAOLA, CARMINE J. & DOROTHY	00-42-44-19-01-010-007.0	1	\$6,906.46	\$6,906.46	626.8054118	\$626.81	
	4524 SUBURBAN PINES DR LAKE WORTH, FL 33463-5211	PALM BEACH RANCHETTES UNIT A LOT 7 SEC K						



PALM BEACH RANCHETTES SPECIAL ASSESSMENT PROGRAM WATER MAIN EXTENSION PROJECT

FUND .	AGENCY	ORG	COMMISSION DISTRICT	SECTION	TOWNSHI	P RANGE
4013	721	W021	6 TONY MASILOTTI	19	448	42E
				20	448	42E

No.	Homeowner/Mailing Address	PCN/Legal Description	Parcel	Cost/Per Parcel	Total Assessment	Annual Cost/Per Parcel	Annual Cost/Per Year	Notes
166 D	DE CLERCQ, ROBERT V. & SUSAN M.	00-42-44-19-01-010-008.0	1	\$6,906.46	\$6,906.46	626.8054118	\$626.81	
	1186 PINTO DR AKE WORTH, FL 33467-1034	PALM BEACH RANCHETTES UNIT A LOT 8 SEC K						
167 L	INK, EDWARD & BEVERLY	00-42-44-19-01-010-009.0	1	\$6,906.46	\$6,906.46	626.8054118	\$626.81	
-	0146 PINTO DR AKE WORTH, FL 33467-1034	PALM BEACH RANCHETTES UNIT A LOT 9 SEC K						
168 B	BUONADONNA, MARK & JULIE	00-42-44-19-01-010-010.0	1	\$6,906.46	\$6,906.46	626.8054118	\$626.81	
-	110 PINTO DR AKE WORTH, FL 33467-1034	PALM BEACH RANCHETTES UNIT A LOT 10 SEC K						
169 E	ELSON, FRANCIS L. & ROSWITHA A. SAVOIE	00-42-44-19-01-010-011.0	1	\$6,906.46	\$6,906.46	626.8054118	\$626.81	
-	068 PINTO DR AKE WORTH, FL 33467-1034	PALM BEACH RANCHETTES UNIT A LOT 11 SEC K						
170 M	MOLZER, RICHARD F. & DEBORAH C.	00-42-44-19-01-010-012.0	1	\$6,906.46	\$6,906.46	626.8054118	\$626.81	
	443 FRONTIER AVE AKE WORTH, FL 33467-1021	PALM BEACH RANCHETTES UNIT A LT 12 SEC K						



PALM BEACH RANCHETTES SPECIAL ASSESSMENT PROGRAM WATER MAIN EXTENSION PROJECT

		Y ORG	COMMISSION DISTRICT	SECTION	TOWNSHI	P RANGE
4013	721	W021	6 TONY MASILOTTI	19	44S	42E
				20	448	42E

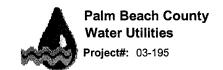
No.	Homeowner/Mailing Address	PCN/Legal Description	Parcel	Cost/Per Parcel	Total Assessment	Annual Cost/Per Parcel	Annual Cost/Per Year	Notes
171 .	JACOBSON, DONNA	00-42-44-19-01-010-013.0	1	\$6,906.46	\$6,906.46	626.8054118	\$626.81	
	9479 EL PASO DR LAKE WORTH, FL 33467-1009	PALM BEACH RANCHETTES UNIT A LOT 13 SEC K						
172	MINIX, SUSAN & LARRY MINIX	00-42-44-19-01-010-014.0	1	\$6,906.46	\$6,906.46	626.8054118	\$626.81	
	9435 EL PASO DR LAKE WORTH, FL 33467-1009	PALM BEACH RANCHETTES UNIT A LOT 14 SEC K						
173 i	BUCKLEY, JAMES R. & VALERIE L.	00-42-44-19-01-010-015.0	1	\$6,906.46	\$6,906.46	626.8054118	\$626.81	
	9395 EL PASO DR LAKE WORTH, FL 33467-1009	PALM BEACH RANCHETTES UNIT A LOT 15 SEC K						
174 E	BYERLY, PHILIP K. & MICHELLE R.	00-42-44-19-01-010-016.0	1	\$6,906.46	\$6,906.46	626.8054118	\$626.81	
	9355 EL PASO DR LAKE WORTH, FL 33467-1009	PALM BEACH RANCHETTES UNIT A LT 16 SEC K						
175(CLAPPI, JOHN	00-42-44-19-01-010-017.0	1	\$6,906.46	\$6,906.46	626.8054118	\$626.81	
	9309 EL PASO DR LAKE WORTH, FL 33467-1009	PALM BEACH RANCHETTES UNIT A LOT 17 SEC K						



PALM BEACH RANCHETTES SPECIAL ASSESSMENT PROGRAM WATER MAIN EXTENSION PROJECT

FUND	AGENCY	ORG	COMMISSION DISTRICT	SECTION	TOWNSHI	P RANGE	
4013	721	W021	6 TONY MASILOTTI	19	448	42E	
				20	448	42E	

No.	Homeowner/Mailing Address	PCN/Legal Description	Parcel	Cost/Per Parcel	Total Assessment	Annual Cost/Per Parcel	Annual Cost/Per Year	Notes
176	STEGALL, ERIC G. & PRISCILLA M.	00-42-44-19-01-010-018.0	1	\$6,906.46	\$6,906.46	626.8054118	\$626.81	
	9267 EL PASO DR LAKE WORTH, FL 33467-1007	PALM BEACH RANCHETTES UNIT A LOT 18 SEC K						
177	WEST, ALTON L. & GERALDINE M.	00-42-44-19-01-010-019.0	1	\$6,906.46	\$6,906.46	626.8054118	\$626.81	
	9229 EL PASO DR LAKE WORTH, FL 33467-1007	PALM BEACH RANCHETTES UNIT A LOT 19 SEC K	•					
178	WONG, YUN SINN & TONY WONG	00-42-44-19-01-010-020.0	1	\$6,906.46	\$6,906.46	626.8054118	\$626.81	
	43 HARVEST MOON DR MARKHAM, ON L3R-3N5	PALM BEACH RANCHETTES UNIT A LOT 20 SEC K						
179	WILLIAMS, ISRAEL & EDDA M.	00-42-44-19-01-010-021.0	1	\$6,906.46	\$6,906.46	626.8054118	\$626.81	
	132 BONIS AVE	RALM BEACH RANCHETTES UNIT A LOT 21 SEC K						
180	KOLSHAK, L. M. JR. & BEATRICE L.	00-42-44-19-01-010-022.0	. 1	\$6,906.46	\$6,906.46	626.8054118	\$626.81	
	9111 EL PASO DR LAKE WORTH, FL 33467-1007	PALM BEACH RANCHETTES UNIT A LOT 22 SEC K						



PALM BEACH RANCHETTES SPECIAL ASSESSMENT PROGRAM WATER MAIN EXTENSION PROJECT

FUND	AGENCY	ORG	COMMISSION DISTRICT	SECTION	TOWNSH	P RANGE
4013	721	W021	6 TONY MASILOTTI	19	44S	42E
				20	448	42E


No.	Homeowner/Mailing Address	PCN/Legal Description	Parcel	Cost/Per Parcel	Total Assessment	Annual Cost/Per Parcel	Annual Cost/Per Year	Notes
181	VIDELA WALTER O &	00-42-44-19-01-010-023.0	1	\$6,906.46	\$6,906.46	626.8054118	\$626.81	
	9069 EL PASO DR LAKE WORTH, FL 33467-1007	PALM BEACH RANCHETTES UNIT A LT 23 SEC K						
182	SHIVCHARRAN, HAIMATTIE	00-42-44-19-01-010-024.0	1	\$6,906.46	\$6,906.46	626.8054118	\$626.81	
	9023 EL PASO DR LAKE WORTH, FL 33467-1007	PALM BEACH RANCHETTES UNIT A LOT 24 SEC K						
183	HUGH, SAM J. L. & ROSE	00-42-44-19-01-011-001.0	1	\$6,906.46	\$6,906.46	626.8054118	\$626.81	
	11103 SW 128TH PL MIAMI, FL 33186-4709	PALM BEACH RANCHETTES UNIT A LOT 1 SEC L						
184	EBERSOLD, RICHARD R. & LAURA L.	00-42-44-19-01-011-002.0	1	\$6,906.46	\$6,906.46	626.8054118	\$626.81	
	8942 ARROWHEAD DR LAKE WORTH, FL 33467-1152	PALM BEACH RANCHETTES UNIT A LOT 2 SEC L						
185	YATHALI, DEYANATH & JENNIFAH	00-42-44-19-01-011-003.0	1	\$6,906.46	\$6,906.46	626.8054118	\$626.81	
	8896 ARROWHEAD DR LAKE WORTH, FL 33467-1152	PALM BEACH RANCHETTES UNIT A LOT 3 SEC L						



PALM BEACH RANCHETTES SPECIAL ASSESSMENT PROGRAM WATER MAIN EXTENSION PROJECT

FUND AGENCY ORG	COMMISSION DISTRICT	SECTION	TOWNSHI	P RANGE
4013 721 W021	6 TONY MASILOTTI	19	44S	42E
		20	448	42E

No.	Homeowner/Mailing Address	PCN/Legal Description	Parcel	Cost/Per Parcel	Total Assessment	Annual Cost/Per Parcel	Annual Cost/Per Year	Notes
186 EA	ARL, ROGER A.	00-42-44-19-01-011-004.0	1	\$6,906.46	\$6,906.46	626.8054118	\$626.81	
	66 ARROWHEAD DR KE WORTH, FL 33467-1152	PALM BEACH RANCHETTES UNIT A LOT 4 SEC L						
187 SA	ALLENBACH, GARY B. & ROBIN J.	00-42-44-19-01-011-005.0	1	\$6,906.46	\$6,906.46	626.8054118	\$626.81	
**	Confidential Record * *	PALM BEACH RANCHETTES UNIT A LOT 5 SEC L						
		-						
188 HO	DRNE, DALE E.	00-42-44-19-01-011-006.0	1	\$6,906.46	\$6,906.46	626.8054118	\$626.81	
	64 ARROWHEAD DR KE WORTH, FL 33467-1152	PALM BEACH RANCHETTES UNIT A LOT 6 SEC L						
189 BR	ROWN, EDWARD B. & ELIZABETH M.	00-42-44-19-01-011-007.0	1	\$6,906.46	\$6,906.46	626.8054118	\$626.81	
	30 ARROWHEAD DR KE WORTH, FL 33467-1152	PALM BEACH RANCHETTES UNIT A LOT 7 SEC L						
190 GR	RACIA, FELIPE J. & BARBARA A.	00-42-44-19-01-011-008.0		#C 00C 4C	#0.000.40	000 005 4440		
,50 51		00-72-77-13-01-000.0	1	\$6,906.46	\$6,906.46	626.8054118	\$626.81	6
	88 ARROWHEAD DR KE WORTH, FL 33467-1173	PALM BEACH RANCHETTES UNIT A LT 8 SEC L						



PALM BEACH RANCHETTES
SPECIAL ASSESSMENT PROGRAM
WATER MAIN EXTENSION PROJECT

FU	עם /	AGENCY	ORG	COMMISSION DISTRICT	SECTIO	N TOWNSH	IP RANGE
40	13	721	W021	6 TONY MASILOTTI	19	448	42E
					20	448	42E

No.	Homeowner/Mailing Address	PCN/Legal Description	Parcel	Cost/Per Parcel	Total Assessment	Annual Cost/Per Parcel	Annual Cost/Per Year	Notes
191	BEMBENEK, RUTH A.	00-42-44-19-01-011-009.0	1	\$6,906.46	\$6,906.46	626.8054118	\$626.81	
	8652 ARROWHEAD DR LAKE WORTH, FL 33467-1173	PALM BEACH RANCHETTES UNIT A LOT 9 SEC L						
192	SENTZ, EDWARD A. & JEANNE M.	00-42-44-19-01-011-010.0	1	\$6,906.46	\$6,906.46	626.8054118	\$626.81	
	8606 ARROWHEAD DR LAKE WORTH, FL 33467-1173	PALM BEACH RANCHETTES UNIT A LOT 10 SEC L						
193	CLAGGETT, CHARLES B. & SUSAN V.	00-42-44-19-01-011-011.0	1	\$6,906.46	\$6,906.46	626.8054118	\$626.81	
	8566 ARROWHEAD DR LAKE WORTH, FL 33467-1173	PAL'M BEACH RANCHETTES UNIT A LOT 11 SEC L						
194	KONG, K. W. & CELINE	00-42-44-19-01-011-012.0	1	\$6,906.46	\$6,906.46	626.8054118	\$626.81	
	16348 SW 67TH TER MIAMI, FL 33193-5590	PALM BEACH RANCHETTES UNIT A LOT 12 SEC L						
195 l	NFANTE, JOSE & ANNE	00-42-44-19-01-011-013.0	· 1	\$6,906.46	\$6,906.46	626.8054118	\$626.81	
	3070 FRONTIER AVE LAKE WORTH, FL 33467-1018	PALM BEACH RANCHETTES UNIT A LOT 13 SEC L						



PALM BEACH RANCHETTES SPECIAL ASSESSMENT PROGRAM WATER MAIN EXTENSION PROJECT

FUND AGENCY ORG	COMMISSION DISTRICT	SECTION	TOWNSHI	P RANGE	
4013 721 W021	6 TONY MASILOTTI	19	44S	42E	1
		20	44S	42E	


No.	Homeowner/Mailing Address	PCN/Legal Description	Parcel	Cost/Per Parcel	Total Assessment	Annual Cost/Per Parcel	Annual Cost/Per Year	Notes
196 H	HUTCHINS, BARRY S. & VIVIAN E.	00-42-44-19-01-011-014.0	1	\$6,906.46	\$6,906.46	626.8054118	\$626.81	
*	* Confidential Record * *	PALM BEACH RANCHETTES UNIT A LOT 14 SEC L						
197 V	WADDLE, ANTHONY	00-42-44-19-01-011-015.0	1	\$6,906.46	\$6,906.46	626.8054118	\$626.81	
_	3897 PINION DR LAKE WORTH, FL 33467-1126	PALM BEACH RANCHETTES UNIT A LOT 15 SEC L						
198 C	CIOFFOLETTI, RICHARD & DEBORAH	00-42-44-19-01-011-016.0	1	\$6,906.46	\$6,906.46	626.8054118	\$626.81	
_	8853 PINION DR .AKE WORTH, FL 33467-1126	PALM BEACH RANCHETTES UNIT A LOT 16 SEC L						
199 F	RASTAEDT, OLIVER	00-42-44-19-01-011-017.0	1	\$6,906.46	\$6,906.46	626.8054118	\$626.81	
	8811 PINION DR .AKE WORTH, FL 33467-1126	PALM BEACH RANCHETTES UNIT A LOT 17 SEC L						
200 K	(ANE, KEVIN A. & DOREEN D.	00-42-44-19-01-011-018.0	1	\$6,906.46	\$6,906.46	626.8054118	\$626.81	
	8763 PINION DR AKE WORTH, FL 33467-1126	PALM BEACH RANCHETTES UNIT A LOT 18 SEC L						



PALM BEACH RANCHETTES SPECIAL ASSESSMENT PROGRAM WATER MAIN EXTENSION PROJECT

FUND AGEN		COMMISSION DISTRICT	SECTION	TOWNSHI	P RANGE
4013 721	W021	6 TONY MASILOTTI	19	44S	42E
			20	448	42E

No.	Homeowner/Mailing Address	PCN/Legal Description	Parcel	Cost/Per Parcel	Total Assessment	Annual Cost/Per Parcel	Annual Cost/Per Year	Notes
201	LANGE, WALTER F.	00-42-44-19-01-011-019.0	1	\$6,906.46	\$6,906.46	626.8054118	\$626.81	
	8729 PINION DR LAKE WORTH, FL 33467-1126	PALM BEACH RANCHETTES UNIT A LOT 19 SEC L						
202	VAZQUEZ, EVELIO & NORMA	00-42-44-19-01-011-020.0	1	\$6,906.46	\$6,906.46	626.8054118	\$626.81	
	8687 PINION DR LAKE WORTH, FL 33467-1124	PALM BEACH RANCHETTES UNIT A LOT 20 SEC L						
203	YAU, CHEUNG C.	00-42-44-19-01-011-021.0	1 .	\$6,906.46	\$6,906.46	626.8054118	\$626.81	6
:	22 HILDENBORO SQUARE	PALM BEACH RANCHETTES UNIT A LOT 21 SEC L						
204	SIBRAVA, LONI L.	00-42-44-19-01-011-022.0	1	\$6,906.46	\$6,906.46	626.8054118	\$626.81	
	8603 PINION DR LAKE WORTH, FL 33467-1124	PALM BEACH RANCHETTES UNIT A LOT 22 SEC L					•	
205	CLAGGETT, CHARLES B. & SUSAN V.	00-42-44-19-01-011-023.0	1	\$6,906.46	\$6,906.46	626.8054118	\$626.81	
	3566 ARROWHEAD DR LAKE WORTH, FL 33467-1173	PALM BEACH RANCHETTES UNIT A LOT 23 SEC L						



PALM BEACH RANCHETTES SPECIAL ASSESSMENT PROGRAM WATER MAIN EXTENSION PROJECT

FUND AGENCY ORG	COMMISSION DISTRICT	SECTION	TOWNSH	P RANGE
4013 721 W021	6 TONY MASILOTTI	19	44S	42E
		20	44\$	42E

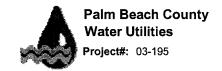
No.	Homeowner/Mailing Address	PCN/Legal Description	Parcel	Cost/Per Parcel	Total Assessment	Annual Cost/Per Parcel	Annual Cost/Per Year	Notes
206	KONG, K. W. & CELINE	00-42-44-19-01-011-024.0	1	\$6,906.46	\$6,906.46	626.8054118	\$626.81	
	16348 SW 67TH TER MIAMI, FL 33193-5590	PALM BEACH RANCHETTES UNIT A LOT 24 SEC L						
207	BATES, BURTON E. & DEBORAH J.	00-42-44-19-01-012-001.0	1	\$6,906.46	\$6,906.46	626.8054118	\$626.81	
	8968 PINION DR LAKE WORTH, FL 33467-1129	PALM BEACH RANCHETTES UNIT A LOT 1 SEC M						
208	LETH, BRYAN C. & BAUMWALD NONGLAK	00-42-44-19-01-012-002.0	1	\$6,906.46	\$6,906.46	626.8054118	\$626.81	
	8940 PINION DR LAKE WORTH, FL 33467-1129	PALM BEACH RANCHETTES UNIT A LOT 2 SEC M						
209	SPEAR, JOHN M. & CHARLOTTE F.	00-42-44-19-01-012-003.0	1	\$6,906.46	\$6,906.46	626.8054118	\$626.81	
	8606 RODEO DR LAKE WORTH, FL 33467-1140	PALM BEACH RANCHETTES UNIT A LOT 3 SEC M						
ا 210	LYRAS, KOULE T. & DEBORAH S.	00-42-44-19-01-012-004.0	1	\$6,906.46	\$6,906.46	626.8054118	\$626.81	
	3854 PINION DR LAKE WORTH, FL 33467-1186	PALM BEACH RANCHETTES UNIT A LOT 4 SEC M						



PALM BEACH RANCHETTES SPECIAL ASSESSMENT PROGRAM WATER MAIN EXTENSION PROJECT

FUND	AGENC'	Y ORG	COMMISSION DISTRICT	SECTION	TOWNSHI	P RANGE
4013	721	W021	6 TONY MASILOTTI	19	448	42E
				20	448	42E

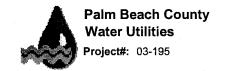
No.	Homeowner/Mailing Address	PCN/Legal Description	Parcel	Cost/Per Parcel	Total Assessment	Annual Cost/Per Parcel	Annual Cost/Per Year	Notes
211	SCAGGS, RICHARD R. & DARLENE	00-42-44-19-01-012-005.0	1	\$6,906.46	\$6,906.46	626.8054118	\$626.81	
	8812 PINION DR LAKE WORTH, FL 33467-1186	PALM BEACH RANCHETTES UNIT A LT 5 SEC M						
212	MARCELLO, JOHN J. & JODI M.	00-42-44-19-01-012-006.0	1	\$6,906.46	\$6,906.46	626.8054118	\$626.81	
	8762 PINION DR LAKE WORTH, FL 33467-1127	PALM BEACH RANCHETTES UNIT A LOT 6 SEC M						
213	LEMONS, ROBERT E. JR. & SHARON F.	00-42-44-19-01-012-007.0	1	\$6,906.46	\$6,906.46	626.8054118	\$626.81	
	8730 PINION DR LAKE WORTH, FL 33467-1127	PALM BEACH RANCHETTES UNIT A LOT 7 SEC M						
214	LOMASTRO, MICHAEL S. & SHELLEY R.	00-42-44-19-01-012-008.0	1	\$6,906.46	\$6,906.46	626.8054118	\$626.81	
	8686 PINION DR LAKE WORTH, FL 33467-1125	RALM BEACH RANCHETTES UNIT A LT 8 SEC M						
215	BRITT, STEPHEN & SANDRA J.	00-42-44-19-01-012-009.0	1	\$6,906.46	\$6,906.46	626.8054118	\$626.81	
	8654 PINION DR LAKE WORTH, FL 33467-1125	PALM BEACH RANCHETTES UNIT A LT 9 SEC M						



PALM BEACH RANCHETTES SPECIAL ASSESSMENT PROGRAM WATER MAIN EXTENSION PROJECT

FUND	AGENC'	Y ORG	COMMISSION DISTRICT	SECTION	TOWNSH	P RANGE
4013	721	W021	6 TONY MASILOTTI	19	448	42E
				20	448	42E

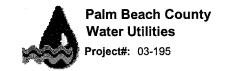
No.	Homeowner/Mailing Address	PCN/Legal Description	Parcel	Cost/Per Parcel	Total Assessment	Annual Cost/Per Parcel	Annual Cost/Per Year	Notes
216 M	OREIRA JOHN A &	00-42-44-19-01-012-010.0	1	\$6,906.46	\$6,906.46	626.8054118	\$626.81	
	604 PINION DR AKE WORTH, FL 33467-1125	PALM BEACH RANCHETTES UNIT A LOT 10 SEC M						
217 C	OCUZZO AARON	00-42-44-19-01-012-011.0	1	\$6,906.46	\$6,906.46	626.8054118	\$626.81	
	568 PINION DR AKE WORTH, FL 33467-1125	PALM BEACH RANCHETTES UNIT A LOT 11 SEC M						
218 LI	DDELL, DENNIS W. & KIM J.	00-42-44-19-01-012-012.0	1	\$6,906.46	\$6,906.46	626.8054118	\$626.81	
	526 PINION DR AKE WORTH, FL 33467-1125	PALM BEACH RANCHETTES UNIT A LOT 12 SEC M						
219 AL	LFONSO, JOSE I.	00-42-44-19-01-012-013.0	1	\$6,906.46	\$6,906.46	626.8054118	\$626.81	
	971 YEARLING DR AKE WORTH, FL 33467-1149	PALM BEACH RANCHETTES UNIT A LOT 13 SEC M						
220 BL	LAKE, SANDRA L. & EDWARD BLAKE (H/W)	00-42-44-19-01-012-014.0	1	\$6,906.46	\$6,906.46	626.8054118	\$626.81	
	941 YEARLING DR AKE WORTH, FL 33467-1149	PALM BEACH RANCHETTES UNIT A LOT 14 SEC M						



PALM BEACH RANCHETTES SPECIAL ASSESSMENT PROGRAM WATER MAIN EXTENSION PROJECT

FUND	AGENCY	ORG	COMMISSION DISTRICT	SECTION	TOWNSHI	P RANGE	
4013	721	W021	6 TONY MASILOTTI	19	44S	42E	
		J		20	44S	42E	

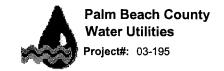
No.	Homeowner/Mailing Address	PCN/Legal Description	Parcel	Cost/Per Parcel	Total Assessment	Annual Cost/Per Parcel	Annual Cost/Per Year	Notes
221 K	ILE, RICHARD L. & BETH A.	00-42-44-19-01-012-015.0	1	\$6,906.46	\$6,906.46	626.8054118	\$626.81	
_	895 YEARLING DR AKE WORTH, FL 33467-1147	PALM BEACH RANCHETTES UNIT A LOT 15 SEC M						
222 N	IGUYEN, PHA & LINHDOA	00-42-44-19-01-012-016.0	1	\$6,906.46	\$6,906.46	626.8054118	\$626.81	
	853 YEARLING DR AKE WORTH, FL 33467-1147	PALM BEACH RANCHETTES UNIT A LOT 16 SEC M						
223 M	MARTIN, ARTURO	00-42-44-19-01-012-017.0	1	\$6,906.46	\$6,906.46	626.8054118	\$626.81	
	811 YEARLING DR AKE WORTH, FL 33467-1147	PALM BEACH RANCHETTES UNIT A LOT 17 SEC M						
224 N	MAINIERO, MARK	00-42-44-19-01-012-018.0	1	\$6,906.46	\$6,906.46	626.8054118	\$626.81	
	475 HUNTING TRL AKE WORTH, FL 33467-3532	PALM BEACH RANCHETTES UNIT A LOT 18 SEC M						
225 P	PIEDRA, PATRICIA M.	00-42-44-19-01-012-019.0	1	\$6,906.46	\$6,906.46	626.8054118	\$626.81	
	731 YEARLING DR AKE WORTH, FL 33467-1147	PALM BEACH RANCHETTES UNIT A LOT 19 SEC M						



PALM BEACH RANCHETTES SPECIAL ASSESSMENT PROGRAM WATER MAIN EXTENSION PROJECT

FUND	AGENCY	ÖRG	COMMISSION DISTRICT	SECTION	TOWNSHI	P RANGE
4013	721	W021	6 TONY MASILOTTI	19	44S	42E
				20	448	42E

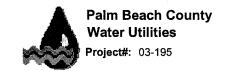
No.	Homeowner/Mailing Address	PCN/Legal Description	Parcel	Cost/Per Parcel	Total Assessment	Annual Cost/Per Parcel	Annual Cost/Per Year	Notes
226 P	AIGO, RANDOLPH W.	00-42-44-19-01-012-020.0	1	\$6,906.46	\$6,906.46	626.8054118	\$626.81	-
-	687 YEARLING DR AKE WORTH, FL 33467-1175	PALM BEACH RANCHETTES UNIT A LOT 20 SEC M						
227 K	LEINHENZ, ROBERT W. & KAREN	00-42-44-19-01-012-021.0	1	\$6,906.46	\$6,906.46	626.8054118	\$626.81	
	653 YEARLING DR AKE WORTH, FL 33467-1175	PALM BEACH RANCHETTES UNIT A LOT 21 SEC M						
228 M	IORAN, ROBERT & KATHY	00-42-44-19-01-012-022.0	1	\$6,906.46	\$6,906.46	626.8054118	\$626.81	
-	569 YEARLING DR AKE WORTH, FL 33467-1175	PALM BEACH RANCHETTES UNIT A LOT 22 SEC M						
229 N	IORAN, ROBERŤ & KATHY	00-42-44-19-01-012-023.0	1	\$6,906.46	\$6,906.46	626.8054118	\$626.81	
_	569 YEARLING DR AKE WORTH, FL 33467-1175	RALM BEACH RANCHETTES UNIT A LOT 23 SEC M						
230 N	OWAK, BRIAN J. & SINA M.	00-42-44-19-01-012-024.0	1,	\$6,906.46	\$6,906.46	626.8054118	\$626.81	
	527 YEARLING DR AKE WORTH, FL 33467-1175	PALM BEACH RANCHETTES UNIT A LOT 24 SEC M						



PALM BEACH RANCHETTES SPECIAL ASSESSMENT PROGRAM WATER MAIN EXTENSION PROJECT

FUND A	GENCY	ORG	COMMISSION DISTRICT	SECTION	TOWNSHI	P RANGE
4013	721	W021	6 TONY MASILOTTI	19	44S	42E
				20	448	42E

No.	Homeowner/Mailing Address	PCN/Legal Description	Parcel	Cost/Per Parcel	Total Assessment	Annual Cost/Per Parcel	Annual Cost/Per Year	Notes
231	PALMA, JOSEPH A. & LISA P.	00-42-44-19-01-013-001.0	1	\$6,906.46	\$6,906.46	626.8054118	\$626.81	
	8970 YEARLING DR LAKE WORTH, FL 33467-1150	PALM BEACH RANCHETTES UNIT A LOT 1 SEC N						
232	CRIDDLE, ROBERT	00-42-44-19-01-013-002.0	1	\$6,906.46	\$6,906.46	626.8054118	\$626.81	
	8940 YEARLING DR LAKE WORTH, FL 33467-1150	PALM BEACH RANCHETTES UNIT A LT 2 SEC N						
233	BRITT, BRUCE J. & KATHRYN A. HANNON	00-42-44-19-01-013-003.0	1	\$6,906.46	\$6,906.46	626.8054118	\$626.81	
	* * Confidential Record * *	PALM BEACH RANCHETTES UNIT A LOT 3 SEC N						
234	VENTURELLI, RICK J. & ELAINE P. (H/W)	00-42-44-19-01-013-004.0	1	\$6,906,46	#6.006.46	COC 0054440	# 000.04	
			1	Ф В,908.46	\$6,906.46	626.8054118	\$626.81	
	8852 YEARLING DR LAKE WORTH, FL 33467-1148	RALM BEACH RANCHETTES UNIT A LOT 4 SEC N						
235	RIENDEAU CHRISTOPHER S	00-42-44-19-01-013-005.0	1	\$6,906.46	\$6,906.46	626.8054118	\$626.81	
	8812 YEARLING DR LAKE WORTH, FL 33467-1148	PALM BEACH RANCHETTES UNIT A LT 5 SEC N						



PALM BEACH RANCHETTES SPECIAL ASSESSMENT PROGRAM WATER MAIN EXTENSION PROJECT

FUND	AGENCY	ORG	COMMISSION DISTRICT	SECTION	TOWNSHI	P RANGE
4013	721	W021	6 TONY MASILOTTI	19	44S	42E
				20	44S	42E

No.	Homeowner/Mailing Address	PCN/Legal Description	Parcel	Cost/Per Parcel	Total Assessment	Annual Cost/Per Parcel	Annual Cost/Per Year	Notes
236 THC	MAS, WILLIAM C. & DEBORAH M.	00-42-44-19-01-013-006.0	1	\$6,906.46	\$6,906.46	626.8054118	\$626.81	
	4 YEARLING DR E WORTH, FL 33467-1148	PALM BEACH RANCHETTES UNIT A LOT 6 SEC N						
237 SIM	ON, MICHAEL J. & TAMMY L.	00-42-44-19-01-013-007.0	1	\$6,906.46	\$6,906.46	626.8054118	\$626.81	
	2 YEARLING DR E WORTH, FL 33467-1148	PALM BEACH RANCHETTES UNIT A LT 7 SEC N						
238 CUN	ININGHAM, PAUL E.	00-42-44-19-01-013-008.0	1	\$6,906.46	\$6,906.46	626.8054118	\$626.81	
	3 YEARLING DR E WORTH, FL 33467-1174	PALM BEACH RANCHETTES UNIT A LOT 8 SEC N						
239 PRII	OGEN, DANIEL L. & HOLLY	00-42-44-19-01-013-009.0	1	\$6,906.46	\$6,906.46	626.8054118	\$626.81	
	2 YEARLING DR E WORTH, FL 33467-1174	RALM BEACH RANCHETTES UNIT A LOT 9 SEC N						
240 STE	WART, T. J. & CATHERINE M.	00-42-44-19-01-013-010.0	1	\$6,906.46	\$6,906.46	626.8054118	\$626.81	
	S YEARLING DR E WORTH, FL 33467-1174	PALM BEACH RANCHETTES UNIT A LOT 10 SEC N						



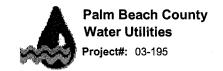
PALM BEACH RANCHETTES SPECIAL ASSESSMENT PROGRAM WATER MAIN EXTENSION PROJECT

FUND	AGENCY	ORG	COMMISSION DISTRICT	SECTION	TOWNSHI	P RANGE
4013	721	W021	6 TONY MASILOTTI	19	44S	42E
Ĺ				20	448	42E

No.	Homeowner/Mailing Address	PCN/Legal Description	Parcel	Cost/Per Parcel	Total Assessment	Annual Cost/Per Parcel	Annual Cost/Per Year	Notes
241	OUELLETTE, TOMMY & LYDIA	00-42-44-19-01-013-011.0	1	\$6,906.46	\$6,906.46	626.8054118	\$626.81	
	8570 YEARLING DR LAKE WORTH, FL 33467-1159	PALM BEACH RANCHETTES UNIT A LOT 11 SEC N						
242	GREENE, ANTHONY F. & JEAN M.	00-42-44-19-01-013-012.0	1	\$6,906.46	\$6,906.46	626.8054118	\$626.81	
	8528 YEARLING DR LAKE WORTH, FL 33467-1159	PALM BEACH RANCHETTES UNIT A LOT 12 SEC N						
243	TARAFA, ALBERT L.	00-42-44-19-01-013-013.0	1.	\$6,906.46	\$6,906.46	626.8054118	\$626.81	
	8967 PALOMINO DR LAKE WORTH, FL 33467-1120	PALM BEACH RANCHETTES UNIT A LOT 13 SEC N						
244	SPIRAZZA, HEIDI E	00-42-44-19-01-013-014.0	1	\$6,906.46	\$6,906.46	626.8054118	\$626.81	
	8939 PALOMINO DR LAKE WORTH, FL 33467-1120	PALM BEACH RANCHETTES UNIT A LT 14 SEC N						
245	DORR, JAMES C.	00-42-44-19-01-013-015.0	1	\$6,906.46	\$6,906.46	626.8054118	\$626.81	
	8895 PALOMINO DR LAKE WORTH, FL 33467-1154	PALM BEACH RANCHETTES UNIT A LT 15 SEC N						

Assessments which have not been paid in full within thirty days after completion of the subject improvements for which said assessment was made, will be charged interest at a rate of six and a half (6.5) percent per annum from the date of the acceptance of said improvement by Palm Beach County and shall be payable in twenty equal annual installments of principal and interest.

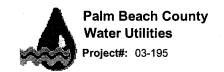
Jun 29, 2006 13:09:45



PALM BEACH RANCHETTES SPECIAL ASSESSMENT PROGRAM WATER MAIN EXTENSION PROJECT

FUND	AGENCY	ORG	COMMISSION DISTRICT	SECTION	TOWNSH	P RANGE
4013	721	W021	6 TONY MASILOTTI	19	44S	42E
				20	448	42E

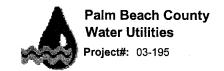
No.	Homeowner/Mailing Address	PCN/Legal Description	Parcel	Cost/Per Parcel	Total Assessment	Annual Cost/Per Parcel	Annual Cost/Per Year	Notes
246 C	CHRISTOPHEL, IDA K. & SCOTT L.	00-42-44-19-01-013-016.0	1	\$6,906.46	\$6,906.46	626.8054118	\$626.81	
	851 PALOMINO DR AKE WORTH, FL 33467-1154	PALM BEACH RANCHETTES UNIT A LOT 16 SEC N						
247 E	BESWICK, RICHARD A. & SHERRI J.	00-42-44-19-01-013-017.0	1	\$6,906.46	\$6,906.46	626.8054118	\$626.81	
	811 PALOMINO DR AKE WORTH, FL 33467-1154	PALM BEACH RANCHETTES UNIT A LOT 17 SEC N						
248 F	ELORES, MARTHA M. & JUSTINO	00-42-44-19-01-013-018.0	1	\$6,906.46	\$6,906.46	626.8054118	\$626.81	
-	1763 PALOMINO DR AKE WORTH, FL 33467-1154	PALM BEACH RANCHETTES UNIT A LOT 18 SEC N						
249 E	BARRETT, CLAY & MANON B.	00-42-44-19-01-013-019.0	1	\$6,906.46	\$6,906.46	626.8054118	\$626.81	
*	* Confidential Record * *	RALM BEACH RANCHETTES UNIT A LOT 19 SEC N						
	N/AN ANGUASI B							
250 F	RYAN, MICHAEL B.	00-42-44-19-01-013-020.0	1	\$6,906.46	\$6,906.46	626.8054118	\$626.81	
-	689 PALOMINO DR AKE WORTH, FL 33467-1117	PALM BEACH RANCHETTES UNIT A LOT 20 SEC N						



PALM BEACH RANCHETTES SPECIAL ASSESSMENT PROGRAM WATER MAIN EXTENSION PROJECT

FUND AGENCY ORG	COMMISSION DISTRICT	SECTION	TOWNSHI	P RANGE	
4013 721 W021	6 TONY MASILOTTI	19	44S	42E	
		20	448	42E	


No.	Homeowner/Mailing Address	PCN/Legal Description	Parcel	Cost/Per Parcel	Total Assessment	Annual Cost/Per Parcel	Annual Cost/Per Year	Notes
251	MCDONALD, SAMUEL B. & MERLE M.	00-42-44-19-01-013-021.0	1	\$6,906.46	\$6,906.46	626.8054118	\$626.81	
	585 NW 15TH CT BOCA RATON, FL 33486-3241	PALM BEACH RANCHETTES UNIT A LOT 21 SEC N						
252	OST, EDWIN L. SR.	00-42-44-19-01-013-022.0	1	\$6,906.46	\$6,906.46	626.8054118	\$626.81	
	8605 PALOMINO DR LAKE WORTH, FL 33467-1117	PALM BEACH RANCHETTES UNIT A LOT 22 SEC N						
253	BODWELL, DENNIS J. & JULIA A.	00-42-44-19-01-013-023.0	1	\$6,906.46	\$6,906.46	626.8054118	\$626.81	
	8567 PALOMINO DR LAKE WORTH, FL 33467-1117	PALM BEACH RANCHETTES UNIT A LT 23 SEC N						
254	BARTLETT, ANDREW T. & JANET M.	00-42-44-19-01-013-024.0	1	\$6,906.46	\$6,906.46	626.8054118	\$626.81	
	3229 BLANCHETTE TRL LAKE WORTH, FL 33467-1161	PALM BEACH RANCHETTES UNIT A LT 24 SEC N						
255	SHANAHAN, BRIAN & CYNTHIA K.	00-42-44-19-01-014-001.0	1	\$6,906.46	\$6,906.46	626.8054118	\$626.81	
	3270 FRONTIER AVE LAKE WORTH, FL 33467-1020	PALM BEACH RANCHETTES UNIT A LT 1 SEC O						



PALM BEACH RANCHETTES SPECIAL ASSESSMENT PROGRAM WATER MAIN EXTENSION PROJECT

	FUND	AGENC'	r ORG	COMMISSION DISTRICT	SECTION	TOWNSH	P RANGE	
١	4013	721	W021	6 TONY MASILOTTI	19	44S	42E	
l					20	448	42E	

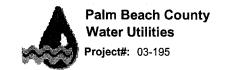
No.	Homeowner/Mailing Address	PCN/Legal Description	Parcel	Cost/Per Parcel	Total Assessment	Annual Cost/Per Parcel	Annual Cost/Per Year	Notes
256 BI	URNS, CHRISTIAN & KERRI	00-42-44-19-01-014-002.0	1	\$6,906.46	\$6,906.46	626.8054118	\$626.81	
	938 PALOMINO DR AKE WORTH, FL 33467-1121	PALM BEACH RANCHETTES UNIT A LOT 2 SEC O						
257 G	ONZALEZ, JOYCE A. & MANUEL	00-42-44-19-01-014-003.0	1	\$6,906.46	\$6,906.46	626.8054118	\$626.81	
	262 CUSTER AVE AKE WORTH, FL 33467-1004	PALM BEACH RANCHETTES UNIT A LOT 3 SEC O						
258 D	E BARTOLO, ADAMO & IDA	00-42-44-19-01-014-004.0	1	\$6,906.46	\$6,906.46	626.8054118	\$626.81	
-	WINANS ST ARCHMONT, NY 10538-2622	PALM BEACH RANCHETTES UNIT A LOT 4 SEC O						
259 CI	HUNG, KENNETH A. & PIK W.	00-42-44-19-01-014-005.0	1	\$6,906.46	\$6,906.46	626.8054118	\$626.81	
_	467 NW 56TH CT ORT LAUDERDALE, FL 33319-2518	PALM BEACH RANCHETTES UNIT A LOT 5 SEC O						
260 D	UCKWORTH, JANIS A.	00-42-44-19-01-014-006.0	1	\$6,906.46	\$6,906.46	626.8054118	\$626.81	
	764 PALAMINO DR AKE WORTH, FL 33467-1119	PALM BEACH RANCHETTES UNIT A LOT 6 SEC O						



PALM BEACH RANCHETTES SPECIAL ASSESSMENT PROGRAM WATER MAIN EXTENSION PROJECT

FUND	AGENCY	ORG	COMMISSION DISTRICT	SECTION	TOWNSH	IP RANGE
4013	721	W021	6 TONY MASILOTTI	19	448	42E
				20	448	42E

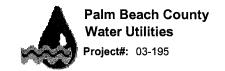
No.	Homeowner/Mailing Address	PCN/Legal Description	Parcel	Cost/Per Parcel	Total Assessment	Annual Cost/Per Parcel	Annual Cost/Per Year	Notes
261	BARRON ROBERT H	00-42-44-19-01-014-007.0	1	\$6,906.46	\$6,906.46	626.8054118	\$626.81	
	8732 PALOMINO DR LAKE WORTH, FL 33467-1119	PALM BEACH RANCHETTES UNIT A LOT 7 SEC O						
262	GUDMUNDSON, ROBERT & VIRGINIA A.	00-42-44-19-01-014-008.0	1	\$6,906.46	\$6,906.46	626.8054118	\$626.81	
	8688 PALOMINO DR LAKE WORTH, FL 33467-1118	PALM BEACH RANCHETTES UNIT A LOT 8 SEC O						
263	CANNON, MARY L.	00-42-44-19-01-014-009.0	1	\$6,906.46	\$6,906.46	626.8054118	\$626.81	
	8730 PALOMINO DR LAKE WORTH, FL 33467-1119	PALM BEACH RANCHETTES UNIT A LOT 9 SEC O						
264	BURGESS, RICHARD A. & MARGARET R.	00-42-44-19-01-014-010.0	1	\$6,906.46	\$6,906.46	626.8054118	\$626.81	
	8606 PALOMINO DR LAKE WORTH, FL 33467-1118	PALM BEACH RANCHETTES UNIT A LT 10 SEC O						
265	CAMPION, GUY T. & CAROL	00-42-44-19-01-014-011.0	1	\$6,906.46	\$6,906.46	626.8054118	\$626.81	
	8568 PALOMINO DR LAKE WORTH, FL 33467-1118	PALM BEACH RANCHETTES UNIT A LOT 11 SEC O						



PALM BEACH RANCHETTES SPECIAL ASSESSMENT PROGRAM WATER MAIN EXTENSION PROJECT

FUND	AGENCY	ÓRG	COMMISSION DISTRICT	SECTION	TOWNSHI	P RANGE
4013	721	W021	6 TONY MASILOTTI	19	448	42E
				20	448	42E

No.	Homeowner/Mailing Address	PCN/Legal Description	Parcel	Cost/Per Parcel	Total Assessment	Annual Cost/Per Parcel	Annual Cost/Per Year	Notes
266 GI	LBERT, SCOTT R. & KAREN L.	00-42-44-19-01-014-012.0	1	\$6,906.46	\$6,906.46	626.8054118	\$626.81	
	528 PALOMINO DR KE WORTH, FL 33467-1118	PALM BEACH RANCHETTES UNIT A LOT 12 SEC O						
267 FA	ARNEN, JASON D.	00-42-44-19-01-014-013.0	1	\$6,906.46	\$6,906.46	626.8054118	\$626.81	
	973 RODEO DR AKE WORTH, FL 33467-1143	PALM BEACH RANCHETTES UNIT A LOT 13 SEC O						
268 SH	HADE, DARRYL H. & NANCY J.	00-42-44-19-01-014-014.0	1	\$6,906.46	\$6,906.46	626.8054118	\$626.81	
	41 RODEO DR KE WORTH, FL 33467-1143	PALM BEACH RANCHETTES UNIT A LOT 14 SEC O						
269 RG	OTHERMEL, WARREN C. & PAULA A.	00-42-44-19-01-014-015.0	1	\$6,906.46	\$6,906.46	626.8054118	\$626.81	
	95 RODEO DR KE WORTH, FL 33467-1141	RALM BEACH RANCHETTES UNIT A LOT 15 SEC O						
270 DE	ELEON, MAYRA	00-42-44-19-01-014-016.0	1	\$6,906.46	\$6,906.46	626.8054118	\$626.81	
	67 RODEO DR KE WORTH, FL 33467-1141	PALM BEACH RANCHETTES UNIT A LOT 16 SEC O						



PALM BEACH RANCHETTES SPECIAL ASSESSMENT PROGRAM WATER MAIN EXTENSION PROJECT

FUND /	AGENCY	ORG	COMMISSION DISTRICT	SECTION	TOWNSHI	P RANGE	
4013	721	W021	6 TONY MASILOTTI	19	448	42E	į ;
				20	448	42E	

No.	Homeowner/Mailing Address	PCN/Legal Description	Parcel	Cost/Per Parcel	Total Assessment	Annual Cost/Per Parcel	Annual Cost/Per Year	Notes
271	GAGLIARDI, PETER H. & QUIMBERLY	00-42-44-19-01-014-017.0	1	\$6,906.46	\$6,906.46	626.8054118	\$626.81	
	8813 RODEO DR LAKE WORTH, FL 33467-1141	PALM BEACH RANCHETTES UNIT A LOT 17 SEC O						
272	HERNANDEZ, ANGEL A. & DEE D. WALTERS	00-42-44-19-01-014-018.0	1	\$6,906.46	\$6,906.46	626.8054118	\$626.81	
	8763 RODEO DR LAKE WORTH, FL 33467-1141	PALM BEACH RANCHETTES UNIT A LOT 18 SEC O						
273	BUDNER, RUSSELL & SANDRA	00-42-44-19-01-014-019.0	1	\$6,906.46	\$6,906.46	626.8054118	\$626.81	
	8733 RODEO DR LAKE WORTH, FL 33467-1141	PALM BEACH RANCHETTES UNIT A LOT 19 SEC O						
274	YUN CHEW, P. & CHEW Y. PING	00-42-44-19-01-014-020.0	1	\$6,906.46	\$6,906.46	626.8054118	\$626.81	
	13111 SW 108TH ST CIR MIAMI, FL 33186-3420	RALM BEACH RANCHETTES UNIT A LOT 20 SEC O						
275	TORRES, RONMEL A. & FLORIDALMA	00-42-44-19-01-014-021.0	1	\$6,906.46	\$6,906.46	626.8054118	\$626.81	
	8645 RODEO DR LAKE WORTH, FL 33467-1139	PALM BEACH RANCHETTES UNIT A LOT 21 SEC O						

Assessments which have not been paid in full within thirty days after completion of the subject improvements for which said assessment was made, will be charged interest at a rate of six and a half (6.5) percent per annum from the date of the acceptance of said improvement by Palm Beach County and shall be payable in twenty equal annual installments of principal and interest.

Jun 29, 2006 13:09:45



PALM BEACH RANCHETTES SPECIAL ASSESSMENT PROGRAM WATER MAIN EXTENSION PROJECT

FUND	AGENCY	/ ORG	COMMISSION DISTRICT	SECTION	TOWNSHI	P RANGE	
4013	721	W021	6 TONY MASILOTTI	19	44S	42E	
				20	448	42E	

No.	Homeowner/Mailing Address	PCN/Legal Description	Parcel	Cost/Per Parcel	Total Assessment	Annual Cost/Per Parcel	Annual Cost/Per Year	Notes
276 H	HENRY, JOHN M. & LORETTA	00-42-44-19-01-014-022.0	1	\$6,906.46	\$6,906.46	626.8054118	\$626.81	
	8605 RODEO DR LAKE WORTH, FL 33467-1139	PALM BEACH RANCHETTES UNIT A LOT 22 SEC O						
277 2	ZUPRUK, MARGERY J.	00-42-44-19-01-014-023.0	1	\$6,906.46	\$6,906.46	626.8054118	\$626.81	
	8565 RODEO DR LAKE WORTH, FL 33467-1139	PALM BEACH RANCHETTES UNIT A LOT 23 SEC O						
278	MOLLOY, MICHAEL F. & PAMELLA J.	00-42-44-19-01-014-024.0	1	\$6,906.46	\$6,906.46	626.8054118	\$626.81	
-	3319 BLANCHETTE TRL LAKE WORTH, FL 33467-1179	PALM BEACH RANCHETTES UNIT A LOT 24 SEC O						
279 (CASTRONOVA, FRANK P. & PATRICIA	00-42-44-19-01-015-001.0	1	\$6,906.46	\$6,906.46	626.8054118	\$626.81	
	3356 FRONTIER AVE LAKE WORTH, FL 33467-1055	PALM BEACH RANCHETTES UNIT A LOT 1 SEC P						
280 \$	SOUSA, JAMES & CHARLENE	00-42-44-19-01-015-002.0	1	\$6,906.46	\$6,906.46	626.8054118	\$626.81	
	1815 WILTSHIRE VILLAGE DR WELLINGTON, FL 33414-8977	PALM BEACH RANCHETTES UNIT A LOT 2 SEC P						



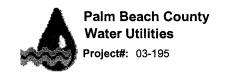
PALM BEACH RANCHETTES SPECIAL ASSESSMENT PROGRAM WATER MAIN EXTENSION PROJECT

4013 721 W021 6 TONY MASILOTTI 19 44S 42E	FUND	AGENO	CY ORG	COMMISSION DISTRICT	SECTION	TOWNSH	IP RANGE	
\mathbf{I}	4013	721	W021	6 TONY MASILOTTI	19	44S	42E	
					20	44S	42E	

No.	Homeowner/Mailing Address	PCN/Legal Description	Parcel	Cost/Per Parcel	Total Assessment	Annual Cost/Per Parcel	Annual Cost/Per Year	Notes
281 F	PERALTA, JUAN & ZOILA	00-42-44-19-01-015-003.0	1	\$6,906.46	\$6,906.46	626.8054118	\$626.81	
	3896 RODEO DR LAKE WORTH, FL 33467-1142	PALM BEACH RANCHETTES UNIT A LOT 3 SEC P						
282 E	BRESSETTE, YOLANDA (TR)	00-42-44-19-01-015-004.0	1	\$6,906.46	\$6,906.46	626.8054118	\$626.81	
	3854 RODEO DR LAKE WORTH, FL 33467-1142	PALM BEACH RANCHETTES UNIT A LOT 4 SEC P						
283 [DOBSON, JOHN P. & ELSA M.	00-42-44-19-01-015-005.0	1	\$6,906.46	\$6,906.46	626.8054118	\$626.81	
	8812 RODEO DR LAKE WORTH, FL 33467-1142	PALM BEACH RANCHETTES UNIT A LOT 5 SEC P						
284 1	LEGAKIS SPYRIDON I	00-42-44-19-01-015-006.0	1	\$6,906.46	\$6,906.46	626.8054118	\$626.81	
204 1	LEGARIO OF TRIBORY		'	ψ0,900.40	ψ0,900.40	020.0034110	φ020.01	
	4924 ALFRESCO ST BOCA RATON, FL 33428-4006	PALM BEACH RANCHETTES UNIT A LOT 6 SEC P						
285	PANTER, GORDON	00-42-44-19-01-015-007.0	1	\$6,906.46	\$6,906.46	626.8054118	\$626.81	
	3732 RODEO DR LAKE WORTH, FL 33467-1142	PALM BEACH RANCHETTES UNIT A LOT 7 SEC P						

Assessments which have not been paid in full within thirty days after completion of the subject improvements for which said assessment was made, will be charged interest at a rate of six and a half (6.5) percent per annum from the date of the acceptance of said improvement by Palm Beach County and shall be payable in twenty equal annual installments of principal and interest.

Jun 29, 2006 13:09:45



PALM BEACH RANCHETTES SPECIAL ASSESSMENT PROGRAM WATER MAIN EXTENSION PROJECT

FUND A	GENCY	' ORG	COMMISSION DISTRICT	SECTION	TOWNSH	IP RANGE	
4013	721	W021	6 TONY MASILOTTI	19	448	42E	i
				20	448	42E	

No.	Homeowner/Mailing Address	PCN/Legal Description	Parcel	Cost/Per Parcel	Total Assessment	Annual Cost/Per Parcel	Annual Cost/Per Year	Notes
286	COSTA, JOSEPH JR.	00-42-44-19-01-015-008.0	1	\$6,906.46	\$6,906.46	626.8054118	\$626.81	
	8688 RODEO DR LAKE WORTH, FL 33467-1140	PALM BEACH RANCHETTES UNIT A LOT 8 SEC P						
287	FLOYD, ELLEN M.	00-42-44-19-01-015-009.0	1	\$6,906.46	\$6,906.46	626.8054118	\$626.81	
	8646 RODEO DR LAKE WORTH, FL 33467-1140	PALM BEACH RANCHETTES UNIT A LOT 9 SEC P						
288	SPEAR, JOHN M. & CHARLOTTE F.	00-42-44-19-01-015-010.0	1	\$6,906.46	\$6,906.46	626.8054118	\$626.81	
	8606 RODEO DR LAKE WORTH, FL 33467-1140	PALM BEACH RANCHETTES UNIT A LT 10 SEC P						
289	FERNANDEZ, ROBERTO & GEORGINA	00-42-44-19-01-015-011.0	1	\$6,906.46	\$6,906.46	626.8054118	\$626.81	
	8566 RODEO DR LAKE WORTH, FL 33467-1140	RALM BEACH RANCHETTES UNIT A LOT 11 SEC P						
290	KRAUSS, LARRY G. & ELSA V.	00-42-44-19-01-015-012.0	1	\$6,906.46	\$6,906.46	626.8054118	\$626.81	
	3355 BLANCHETTE TRL LAKE WORTH, FL 33467-1103	PALM BEACH RANCHETTES UNIT A LOT 12 SEC P						



PALM BEACH RANCHETTES SPECIAL ASSESSMENT PROGRAM WATER MAIN EXTENSION PROJECT

FUND	AGENCY	ORG	COMMISSION DISTRICT	SECTION	TOWNSHI	P RANGE	
4013	721	W021	6 TONY MASILOTTI	19	44S	42E	
				20	448	42E	

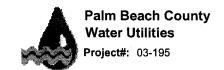
No.	Homeowner/Mailing Address	PCN/Legal Description	Parcel	Cost/Per Parcel	Total Assessment	Annual Cost/Per Parcel	Annual Cost/Per Year	Notes
291	ROBINSON, MICHAEL W. & JEANETTE	00-42-44-19-01-015-013.0	1	\$6,906.46	\$6,906.46	626.8054118	\$626.81	
	3394 FRONTIER AVE LAKE WORTH, FL 33467-1055	PALM BEACH RANCHETTES UNIT A LOT 13 SEC P						
292	ESPOSITO CONCETTA &	00-42-44-19-01-015-014.0	1	\$6,906.46	\$6,906.46	626.8054118	\$626.81	
	8943 PINTO DR LAKE WORTH, FL 33467-1135	PALM BEACH RANCHETTES UNIT A LOT 14 SEC P						
293	PHILLIPS, DAVID A. & CYNTHIA R.	00-42-44-19-01-015-015.0	1	\$6,906.46	\$6,906.46	626.8054118	\$626.81	
	8897 PINTO DR LAKE WORTH, FL 33467-1189	PALM BEACH RANCHETTES UNIT A LOT 15 SEC P						
294	MOLINA, EMMA L. & NERI R.	00-42-44-19-01-015-016.0	1	\$6,906.46	\$6,906.46	626.8054118	\$626.81	
	8865 PINTO DR LAKE WORTH, FL 33467-1189	PALM BEACH RANCHETTES UNIT A LOT 16 SEC P						
295	SANFORD, RON	00-42-44-19-01-015-017.0	1	\$6,906.46	\$6,906.46	626.8054118	\$626.81	
	8813 PINTO DR LAKE WORTH, FL 33467-1189	PALM BEACH RANCHETTES UNIT A LOT 17 SEC P						



PALM BEACH RANCHETTES SPECIAL ASSESSMENT PROGRAM WATER MAIN EXTENSION PROJECT

FUND	AGENCY	org)	COMMISSION DISTRICT	SECTION	TOWNSHI	P RANGE	i
4013	721	W021	6 TONY MASILOTTI	19	448	42E	
		J		20	448	42E	

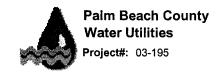
No.	Homeowner/Mailing Address	PCN/Legal Description	Parcel	Cost/Per Parcel	Total Assessment	Annual Cost/Per Parcel	Annual Cost/Per Year	Notes
296 N	MILLIGAN, SHARON M.	00-42-44-19-01-015-018.0	1	\$6,906.46	\$6,906.46	626.8054118	\$626.81	
	3765 PINTO DR LAKE WORTH, FL 33467-1133	PALM BEACH RANCHETTES UNIT A LOT 18 SEC P						
297 (CHIN, KIM & EDISON	00-42-44-19-01-015-019.0	1	\$6,906.46	\$6,906.46	626.8054118	\$626.81	
	5801 SW 93RD PL MIAMI, FL 33173-1562	PALM BEACH RANCHETTES UNIT A LOT 19 SEC P						
298 h	KUNF, FRANK JR. & JANE A.	00-42-44-19-01-015-020.0	1	\$6,906.46	\$6,906.46	626.8054118	\$626.81	
-	8689 PINTO DR LAKE WORTH, FL 33467-1131	PALM BEACH RANCHETTES UNIT A LOT 20 SEC P						
299 F	FAY, PENNY J.	00-42-44-19-01-015-021.0	1	\$6,906.46	\$6,906.46	626.8054118	\$626.81	
_	8645 PINTO DR LAKE WORTH, FL 33467-1131	RALM BEACH RANCHETTES UNIT A LOT 21 SEC P						
300 J	JACKSON, R. A. JR. & MARGARET E.	00-42-44-19-01-015-022.0	1	\$6,906.46	\$6,906.46	626.8054118	\$626.81	
	3605 PINTO DR LAKE WORTH, FL 33467-1131	PALM BEACH RANCHETTES UNIT A LOT 22 SEC P						



PALM BEACH RANCHETTES SPECIAL ASSESSMENT PROGRAM WATER MAIN EXTENSION PROJECT

FUND AGENCY ORG	COMMISSION DISTRICT	SECTION	TOWNSHI	P RANGE
4013 721 W021	6 TONY MASILOTTI	19	44S	42E
J		20	448	42E

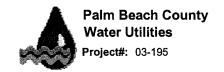
No.	Homeowner/Mailing Address	PCN/Legal Description	Parcel	Cost/Per Parcel	Total Assessment	Annual Cost/Per Parcel	Annual Cost/Per Year	Notes
301	RAMDEHOLL, JAMWANT & PRAMELLA D.	00-42-44-19-01-015-023.0	1	\$6,906.46	\$6,906.46	626.8054118	\$626.81	
	8567 PINTO DR LAKE WORTH, FL 33467-1131	PALM BEACH RANCHETTES UNIT A LOT 23 SEC P						
302	STAFFORD, GEORGE D. & PATRICIA J.	00-42-44-19-01-015-024.0	1	\$6,906.46	\$6,906.46	626.8054118	\$626.81	
	8525 PINTO DR LAKE WORTH, FL 33467-1131	PALM BEACH RANCHETTES UNIT A LOT 24 SEC P						
303	FERNANDEZ MICHELLE	00-42-44-19-01-016-001.0	1	\$6,906.46	\$6,906.46	626.8054118	\$626.81	
	3438 FRONTIER AVE LAKE WORTH, FL 33467-1022	PALM BEACH RANCHETTES UNIT A LOT 1 SEC Q						
304	ILLSLEY, RICHARD R. & MARGARET	00-42-44-19-01-016-002.0	1	\$6,906.46	\$6,906.46	626.8054118	\$626.81	
	8898 PINTO DR LAKE WORTH, FL 33467-1134	RALM BEACH RANCHETTES UNIT A LOT 2 SEC Q						
305	ILLSLEY, RICHARD R.	00-42-44-19-01-016-003.0	1	\$6,906.46	\$6,906.46	626.8054118	\$626.81	
	8898 PINTO DR LAKE WORTH, FL 33467-1134	PALM BEACH RANCHETTES UNIT A LOT 3 SEC Q						



PALM BEACH RANCHETTES SPECIAL ASSESSMENT PROGRAM WATER MAIN EXTENSION PROJECT

FUND	AGENCY	ORG	COMMISSION DISTRICT	SECTION	TOWNSHI	P RANGE	
4013	721	W021	6 TONY MASILOTTI	19	44S	42E	
				20	44 S	42E	

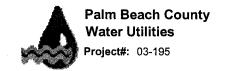
No.	Homeowner/Mailing Address	PCN/Legal Description	Parcel	Cost/Per Parcel	Total Assessment	Annual Cost/Per Parcel	Annual Cost/Per Year	Notes
306 l	HANNA, KRISTINA	00-42-44-19-01-016-004.0	1	\$6,906.46	\$6,906.46	626.8054118	\$626.81	6
	520 NW 7TH ST BOYNTON BEACH, FL 33426-3614	PALM BEACH RANCHETTES UNIT A LOT 4 SEC Q						
307	SALADINO, SUSAN	00-42-44-19-01-016-005.0	1	\$6,906.46	\$6,906.46	626.8054118	\$626.81	
	8814 PINTO DR LAKE WORTH, FL 33467	PALM BEACH RANCHETTES UNIT A LOT 5 SEC Q						
308	VALERIO, PAUL V. & ELIANE G.	00-42-44-19-01-016-006.0	1	\$6,906.46	\$6,906.46	626.8054118	\$626.81	
,	* * Confidential Record * *	PALM BEACH RANCHETTES UNIT A LOT 6 SEC Q						
309	TIBCKEN, HELMUTH & NICOLE	00-42-44-19-01-016-007.0	1	\$6,906.46	\$6,906.46	626.8054118	\$626.81	
	8730 PINTO DR LAKE WORTH, FL 33467-1134	PALM BEACH RANCHETTES UNIT A LOT 7 SEC Q	·	\$0,000.10	φο,οσο. το	020.0004110	Ψ020.01	
310 \$	SOUKENIK, STEPHANIE & ANTHONY L. HALE	00-42-44-19-01-016-008.0	1	\$6,906.46	\$6,906.46	626.8054118	\$626.81	
	8764 ARROWHEAD DR LAKE WORTH, FL 33467-1152	PALM BEACH RANCHETTES UNIT A LOT 8 SEC Q						



PALM BEACH RANCHETTES SPECIAL ASSESSMENT PROGRAM WATER MAIN EXTENSION PROJECT

FUND AGENCY ORG	COMMISSION DISTRICT	SECTION	TOWNSHI	PRANGE	
4013 721 W021	6 TONY MASILOTTI	19	448	42E	
}		20	448	42E	

No.	Homeowner/Mailing Address	PCN/Legal Description	Parcel	Cost/Per Parcel	Total Assessment	Annual Cost/Per Parcel	Annual Cost/Per Year	Notes
311 F	RUBY, KENNETH M.	00-42-44-19-01-016-009.0	1	\$6,906.46	\$6,906.46	626.8054118	\$626.81	
	3644 PINTO DR LAKE WORTH, FL 33467-1132	PALM BEACH RANCHETTES UNIT A LT 9 SEC Q						
312	COLLINS, DANE R. & JAYNE M.	00-42-44-19-01-016-010.0	1	\$6,906.46	\$6,906.46	626.8054118	\$626.81	
	3606 PINTO DR LAKE WORTH, FL 33467-1132	PALM BEACH RANCHETTES UNIT A LOT 10 SEC Q						
313	CROSBY, JAMES E. & DEBORAH A.	00-42-44-19-01-016-011.0	1	\$6,906.46	\$6,906.46	626.8054118	\$626.81	
	3566 PINTO DR LAKE WORTH, FL 33467-1132	PALM BEACH RANCHETTES UNIT A LOT 11 SEC Q						
314 /	ADKINS, JAMES P. & PAMELA	00-42-44-19-01-016-012.0	1	\$6,906.46	\$6,906.46	626.8054118	\$626.81	
	8526 PLATO DR LAKE WORTH, FL 33467	RALM BEACH RANCHETTES UNIT A LOT 12 SEC Q						
315	GRULLON, VICTOR	00-42-44-19-01-016-013.0	1	\$6,906.46	\$6,906.46	626.8054118	\$626.81	
	3474 FRONTIER AVE LAKE WORTH, FL 33467-1022	PALM BEACH RANCHETTES UNIT A LOT 13 SEC Q						



PALM BEACH RANCHETTES SPECIAL ASSESSMENT PROGRAM WATER MAIN EXTENSION PROJECT

FUND /	AGENCY	ORG	COMMISSION DISTRICT	SECTION	TOWNSH	P RANGE
4013	721	W021	6 TONY MASILOTTI	19	448	42E
				20	448	42E

No.	Homeowner/Mailing Address	PCN/Legal Description	Parc	cel	Cost/Per Parcel	Total Assessment	Annual Cost/Per Parcel	Annual Cost/Per Year	Notes
316 [DOUGLAS, GRANT W.	00-42-44-19-01-016-014.0	1		\$6,906.46	\$6,906.46	626.8054118	\$626.81	
	8945 EL PASO DR LAKE WORTH, FL 33467-1113	PALM BEACH RANCHETTES UNIT A LOT 14 SEC Q							
	LEAR, ROBERT D. & SARA LEAR (ET AL TR HLDRS)	00-42-44-19-01-016-015.0	1		\$6,906.46	\$6,906.46	626.8054118	\$626.81	
	8897 EL PASO DR LAKE WORTH, FL 33467-1111	PALM BEACH RANCHETTES UNIT A LOT 15 SEC Q							
318	HEDRICK, PAUL D. & DANIELLE		1		\$6,906.46	\$6,906.46	626.8054118	\$626.81	
	8853 EL PASO DR LAKE WORTH, FL 33467	PALM BEACH RANCHETTES UNIT A LOT 16 SEC Q							
319 ⁻	TATE, ROBERT & PATRICIA	00-42-44-19-01-016-017.0	. 1		\$6,906.46	\$6,906.46	626.8054118	\$626.81	
	8815 EL PASO DR LAKE WORTH, FL 33467-1111	RALM BEACH RANCHETTES UNIT A LOT 17 SEC Q							
320	GERDES, KARL	00-42-44-19-01-016-018.0	1		\$6,906.46	\$6,906.46	626.8054118	\$626.81	
	8763 EL PASO DR LAKE WORTH, FL 33467-1111	PALM BEACH RANCHETTES UNIT A LOT 18 SEC Q							

Assessments which have not been paid in full within thirty days after completion of the subject improvements for which said assessment was made, will be charged interest at a rate of six and a half (6.5) percent per annum from the date of the acceptance of said improvement by Palm Beach County and shall be payable in twenty equal annual installments of principal and interest.

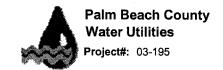
Jun 29, 2006 13:09:45 Page 64 of 86



PALM BEACH RANCHETTES SPECIAL ASSESSMENT PROGRAM WATER MAIN EXTENSION PROJECT

FUND (AGENCY	ORG	COMMISSION DISTRICT	SECTION	TOWNSHI	P RANGE	
4013	721	W021	6 TONY MASILOTTI	19	44S	42E	
				20	448	42E	

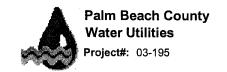
No.	Homeowner/Mailing Address	PCN/Legal Description	Parcel	Cost/Per Parcel	Total Assessment	Annual Cost/Per Parcel	Annual Cost/Per Year	Notes
321	SABIA, FRANK	00-42-44-19-01-016-019.0	1	\$6,906.46	\$6,906.46	626.8054118	\$626.81	
	8731 EL PASO DR LAKE WORTH, FL 33467-1111	PALM BEACH RANCHETTES UNIT A LOT 19 SEC Q						
322	CIOFFOLETTI, R. M. & VINCENZA M.	00-42-44-19-01-016-020.0	1	\$6,906.46	\$6,906.46	626.8054118	\$626.81	
	8687 EL PASO DR LAKE WORTH, FL 33467-1109	PALM BEACH RANCHETTES UNIT A LOT 20 SEC Q .						
323	PATTEN, LOUIS F.	00-42-44-19-01-016-021.0	1	\$6,906.46	\$6,906.46	626.8054118	\$626.81	
	8643 EL PASO DR LAKE WORTH, FL 33467-1109	PALM BEACH RANCHETTES UNIT A LOT 21 SEC Q						
324	LIGHT, DAISY G.	00-42-44-19-01-016-022.0	1	\$6,906.46	\$6,906.46	626.8054118	\$626.81	
	8607 EL PASO DR LAKE WORTH, FL 33467-1109	RALM BEACH RANCHETTES UNIT A LOT 22 SEC Q						
325	JAQUET JOHN L	00-42-44-19-01-016-023.0	1	\$6,906.46	\$6,906.46	626.8054118	\$626.81	
	8563 EL PASO DR LAKE WORTH, FL 33467-1109	PALM BEACH RANCHETTES UNIT A LOT 23 SEC Q						



PALM BEACH RANCHETTES SPECIAL ASSESSMENT PROGRAM WATER MAIN EXTENSION PROJECT

FUND AGENCY ORG	COMMISSION DISTRICT	SECTION	TOWNSHI	P RANGE
4013 721 W021	6 TONY MASILOTTI	19	44S	42E
		20	448	42E

No.	Homeowner/Mailing Address	PCN/Legal Description	Parcel	Cost/Per Parcel	Total Assessment	Annual Cost/Per Parcel	Annual Cost/Per Year	Notes
326 F	LEMING, ROGER T.	00-42-44-19-01-016-024.0	1	\$6,906.46	\$6,906.46	626.8054118	\$626.81	
	525 EL PASO DR AKE WORTH, FL 33467-1109	PALM BEACH RANCHETTES UNIT A LOT 24 SEC Q						
327 F	RODRIGUEZ, SALVADOR	00-42-44-19-01-017-001.0	1	\$6,906.46	\$6,906.46	626.8054118	\$626.81	
	024 BLANCHETTE TRL AKE WORTH, FL 33467-1102	PALM BEACH RANCHETTES UNIT A LOT 1 SEC R						
328 E	BARLOW, THOMAS E. & KELLY	00-42-44-19-01-017-002.0	1	\$6,906.46	\$6,906.46	626.8054118	\$626.81	
	434 ARROWHEAD DR AKE WORTH, FL 33467-1177	PALM BEACH RANCHETTES UNIT A LOT 2 SEC R						
329 H	HUGH, SAM PAUL F.	00-42-44-19-01-017-003.0	1	\$6,906.46	\$6,906.46	626.8054118	\$626.81	
	603 WHITE CLOUD CT VINTER SPRINGS, FL 32708-5507	RALM BEACH RANCHETTES UNIT A LOT 3 SEC R						
330 T	OVIN, RANDY N. & PATRICIA A.	00-42-44-19-01-017-004.0	1	\$6,906.46	\$6,906.46	626.8054118	\$626.81	
_	360 ARROWHEAD DR AKE WORTH, FL 33467-1177	PALM BEACH RANCHETTES UNIT A LOT 4 SEC R						



PALM BEACH RANCHETTES SPECIAL ASSESSMENT PROGRAM WATER MAIN EXTENSION PROJECT

FUND A	AGENCY	ORG	COMMISSION DISTRICT	SECTION	TOWNSHI	P RANGE	
4013	721	W021	6 TONY MASILOTTI	19	448	42E	
				20	448	42E	

No.	Homeowner/Mailing Address	PCN/Legal Description	Parcel	Cost/Per Parcel	Total Assessment	Annual Cost/Per Parcel	Annual Cost/Per Year	Notes
331	BOBER, RONALD & SHELLY	00-42-44-19-01-017-005.0	1	\$6,906.46	\$6,906.46	626.8054118	\$626.81	
	8294 ARROWHEAD DR LAKE WORTH, FL 33467-1177	PALM BEACH RANCHETTES UNIT A LOT 5 SEC R						
332	SHEEHAN, H. G. & JOAN C.	00-42-44-19-01-017-006.0	1	\$6,906.46	\$6,906.46	626.8054118	\$626.81	
	8272 ARROWHEAD DR LAKE WORTH, FL 33467-1177	PALM BEACH RANCHETTES UNIT A LOT 6 SEC R						
	PARLAMENTO, DOUGLAS J. & MELODY R. HUGES	00-42-44-19-01-017-007.0	1	\$6,906.46	\$6,906.46	626.8054118	\$626.81	
	8222 ARROWHEAD DR LAKE WORTH, FL 33467-1177	PALM BEACH RANCHETTES UNIT A LT 7 SEC R						
334	MAEHLMANN, GEORGE III & DONNA	00-42-44-19-01-017-008.0	1	\$6,906.46	\$6,906.46	626.8054118	\$626.81	
	3068 BLANCHETTE TRL LAKE WORTH, FL 33467-1102	RALM BEACH RANCHETTES UNIT A LOT 8 SEC R						
335	DIAZ, MARISELA & JOSE A.	00-42-44-19-01-017-009.0	1	\$6,906.46	\$6,906.46	626.8054118	\$626.81	
	8431 PINION DR LAKE WORTH, FL 33467-1188	PALM BEACH RANCHETTES UNIT A LOT 9 SEC R						



PALM BEACH RANCHETTES SPECIAL ASSESSMENT PROGRAM WATER MAIN EXTENSION PROJECT

FUND	AGENCY	ORG	COMMISSION DISTRICT	SECTION	TOWNSHI	P RANGE)
4013	721	W021	6 TONY MASILOTTI	19	44S	42E	1
				20	448	42E	

No.	Homeowner/Mailing Address	PCN/Legal Description	Parcel	Cost/Per Parcel	Total Assessment	Annual Cost/Per Parcel	Annual Cost/Per Year	Notes
336	GYSBERTSEN, GLORIA H.	00-42-44-19-01-017-010.0	1	\$6,906.46	\$6,906.46	626.8054118	\$626.81	6
	8401 PINION DR BOYNTON BEACH, FL 33437	PALM BEACH RANCHETTES UNIT A LOT 10 SEC R						
337	ROSADO ADAM R &	00-42-44-19-01-017-011.0	1	\$6,906.46	\$6,906.46	626.8054118	\$626.81	
	8359 PINION DR LAKE WORTH, FL 33467-1122	PALM BEACH RANCHETTES UNIT A LOT 11 SEC R						
338	SERKIN, MICHAEL S. & JOAN T.	00-42-44-19-01-017-012.0	1	\$6,906.46	\$6,906.46	626.8054118	\$626.81	
	8295 PINION DR LAKE WORTH, FL 33467-1122	PALM BEACH RANCHETTES UNIT A LOT 12 SEC R						
339	MIRANDA, RAUL	00-42-44-19-01-017-013.0	· 1	\$6,906.46	\$6,906.46	626.8054118	\$626.81	
	8271 PINION DR LAKE WORTH, FL 33467-1122	PALM BEACH RANCHETTES UNIT A LOT 13 SEC R						
340	NILSEN, PAULA	00-42-44-19-01-017-014.0	1	\$6,906.46	\$6,906.46	626.8054118	\$626.81	
	8221 PINION DR LAKE WORTH, FL 33467-1122	PALM BEACH RANCHETTES UNIT A LOT 14 SEC R						



PALM BEACH RANCHETTES SPECIAL ASSESSMENT PROGRAM WATER MAIN EXTENSION PROJECT

FUND /	AGENCY	ÖRG	COMMISSION DISTRICT	SECTION	TOWNSHI	P RANGE	ĺ
4013	721	W021	6 TONY MASILOTTI	19	44S	42E	
				20	448	42E	

No.	Homeowner/Mailing Address	PCN/Legal Description	Parcel	Cost/Per Parcel	Total Assessment	Annual Cost/Per Parcel	Annual Cost/Per Year	Notes
341	KITCHING, TYLER D.	00-42-44-19-01-018-001.0	1	\$6,906.46	\$6,906.46	626.8054118	\$626.81	
	3028 CROCKETT WAY LAKE WORTH, FL 33467-1193	PALM BEACH RANCHETTES UNIT A LT 1 SEC S						
342	DE SANTIS, WILLIAM & DEBRA	00-42-44-19-01-018-002.0	1	\$6,906.46	\$6,906.46	626.8054118	\$626.81	
	3066 CROCKETT WAY LAKE WORTH, FL 33467-1114	PALM BEACH RANCHETTES UNIT A LT 2 SEC S						
343	SPROUL, WILLIAM R. & CLAUDIA C.	00-42-44-19-01-018-003.0	1	\$6,906.46	\$6,906.46	626.8054118	\$626.81	
	8087 PALOMINO DR LAKE WORTH, FL 33467-1158	PALM BEACH RANCHETTES UNIT A LOT 3 SEC S						
344	HENSON, RONALD W. & SHELLEY A.	00-42-44-19-01-018-004.0	1	\$6,906.46	\$6,906.46	626.8054118	\$626.81	
	8220 PINION DR LAKE WORTH, FL 33467-1123	RALM BEACH RANCHETTES UNIT A LOT 4 SEC S						
345	METZLER, LESTER J. JR. & MICHELLE	00-42-44-19-01-018-005.0	1	\$6,906.46	\$6,906.46	626.8054118	\$626.81	
	8252 PINION DR LAKE WORTH, FL 33467-1123	PALM BEACH RANCHETTES UNIT A LOT 5 SEC S						



PALM BEACH RANCHETTES SPECIAL ASSESSMENT PROGRAM WATER MAIN EXTENSION PROJECT

FUND	AGENCY	/ ORG	COMMISSION DISTRICT	SECTION	TOWNSH	P RANGE
4013	721	W021	6 TONY MASILOTTI	19	448	42E
				20	448	42E

No.	Homeowner/Mailing Address	PCN/Legal Description	Parcel	Cost/Per Parcel	Total Assessment	Annual Cost/Per Parcel	Annual Cost/Per Year	Notes
346	MACEDO, NOE	00-42-44-19-01-018-006.0	1	\$6,906.46	\$6,906.46	626.8054118	\$626.81	
	440 NE 29TH ST POMPANO BEACH, FL 33064-4517	PALM BEACH RANCHETTES UNIT A LOT 6 SEC S						
347	GARTNER, KAREN	00-42-44-19-01-018-007.0	1	\$6,906.46	\$6,906.46	626.8054118	\$626.81	
	8332 PINION DR LAKE WORTH, FL 33467-1123	PALM BEACH RANCHETTES UNIT A LOT 7 SEC S						
348	ONDERLINDE, SHANE	00-42-44-19-01-018-008.0	1	\$6,906.46	\$6,906.46	626.8054118	\$626.81	
	5200 TOPAZ LN SW VERO BEACH, FL 32968-5865	PALM BEACH RANCHETTES UNIT A LOT 8 SEC S						
349	BADENOCH, GORDON C. & JAMIE E.	00-42-44-19-01-018-009.0	1	\$6,906.46	\$6,906.46	626.8054118	\$626.81	
	8400 PINION DR LAKE WORTH, FL 33467-1187	PALM BEACH RANCHETTES UNIT A LOT 9 SEC S						
350	HOSPODAVIS, JOHN R.	00-42-44-19-01-018-010.0	1	\$6,906.46	\$6,906.46	626.8054118	\$626.81	
	* * Confidential Record * *	PALM BEACH RANCHETTES UNIT A LOT 10 SEC S						

Assessments which have not been paid in full within thirty days after completion of the subject improvements for which said assessment was made, will be charged interest at a rate of six and a half (6.5) percent per annum from the date of the acceptance of said improvement by Palm Beach County and shall be payable in twenty equal annual installments of principal and interest.

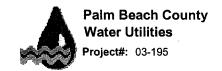
Jun 29, 2006 13:09:45



PALM BEACH RANCHETTES SPECIAL ASSESSMENT PROGRAM WATER MAIN EXTENSION PROJECT

FUND AGENCY ORG	COMMISSION DISTRICT	SECTION	TOWNSH	P RANGE
4013 721 W021	6 TONY MASILOTTI	19	44S	42E
		20	44S	42E

No.	Homeowner/Mailing Address	PCN/Legal Description	Parcel	Cost/Per Parcel	Total Assessment	Annual Cost/Per Parcel	Annual Cost/Per Year	Notes
351	LERMAN, MICHAEL R.	00-42-44-19-01-018-011.0	1	\$6,906.46	\$6,906.46	626.8054118	\$626.81	
	8470 PINION DR LAKE WORTH, FL 33467-1187	PALM BEACH RANCHETTES UNIT A LOT 11 SEC S				,		
352	BISCOTTI, BRENDA	00-42-44-19-01-018-012.0	1	\$6,906.46	\$6,906.46	626.8054118	\$626.81	
	3160 BLANCHETTE TRL LAKE WORTH, FL 33467-1156	PALM BEACH RANCHETTES UNIT A LOT 12 SEC S						
353	KRZANOWSKI, MATTHEW & SHAUNA	00-42-44-19-01-018-013.0	1	\$6,906.46	\$6,906.46	626.8054118	\$626.81	
	8441 BOWIE WAY LAKE WORTH, FL 33467-1176	PALM BEACH RANCHETTES UNIT A LOT 13 SEC S						
354	SCHRAGER, ALFRED G.	00-42-44-19-01-018-014.0	1	\$6,906.46	\$6,906.46	626.8054118	\$626.81	
	8405 BOWIE WAY LAKE WORTH, FL 33467-1176	RALM BEACH RANCHETTES UNIT A LOT 14 SEC S						
355	ROLFES, JOHN C. & KIMBERLY	00-42-44-19-01-018-015.0	1	\$6,906.46	\$6,906.46	626.8054118	\$626.81	
	8363 BOWIE WAY LAKE WORTH, FL 33467-1176	PALM BEACH RANCHETTES UNIT A LOT 15 SEC S						



PALM BEACH RANCHETTES SPECIAL ASSESSMENT PROGRAM WATER MAIN EXTENSION PROJECT

FUND	AGENCY	ORG	COMMISSION DISTRICT	SECTION	TOWNSHI	P RANGE	
4013	721	W021	6 TONY MASILOTTI	19	44S	42E	İ
		J		20	448	42E	

No.	Homeowner/Mailing Address	PCN/Legal Description	Parcel	Cost/Per Parcel	Total Assessment	Annual Cost/Per Parcel	Annual Cost/Per Year	Notes
356	WATRY, STEVEN & THERESA	00-42-44-19-01-018-016.0	1	\$6,906.46	\$6,906.46	626.8054118	\$626.81	
	8333 BOWIE WAY LAKE WORTH, FL 33467-1176	PALM BEACH RANCHETTES UNIT A LOT 16 SEC S						
357	HARTWIG, RICHARD F. JR. & DONNA J.	00-42-44-19-01-018-017.0	1	\$6,906.46	\$6,906.46	626.8054118	\$626.81	
	8293 BOWIE WAY LAKE WORTH, FL 33467-1176	PALM BEACH RANCHETTES UNIT A LOT 17 SEC S						
358	MARZILIANO, PETER	00-42-44-19-01-018-018.0	1	\$6,906.46	\$6,906.46	626.8054118	\$626.81	
	8251 BOWIE WAY LAKE WORTH, FL 33467-1176	PALM BEACH RANCHETTES UNIT A LOT 18 SEC S						
359	OLAZABAL, ENRIQUE	00-42-44-19-01-018-019.0	1	\$6,906.46	\$6,906.46	626.8054118	\$626.81	
	8239 BOWIE WAY LAKE WORTH, FL 33467-1176	PALM BEACH RANCHETTES UNIT A LOT 19 SEC S						
360	FERRER, WILSON & GLADYS M.	00-42-44-19-01-018-020.0	1	\$6,906.46	\$6,906.46	626.8054118	\$626.81	
	8225 BOWIE WAY LAKE WORTH, FL 33467-1176	PALM BEACH RANCHETTES UNIT A LOT 20 SEC S						



PALM BEACH RANCHETTES SPECIAL ASSESSMENT PROGRAM WATER MAIN EXTENSION PROJECT

FUND AGENCY ORG	COMMISSION DISTRICT:	SECTION	TOWNSH	P RANGE
4013 721 W021	6 TONY MASILOTTI	19	44S	42E
		20	44S	42E

No.	Homeowner/Mailing Address	PCN/Legal Description	Parcel	Cost/Per Parcel	Total Assessment	Annual Cost/Per Parcel	Annual Cost/Per Year	Notes
361	MAGNER, JOHN E. & JO ANNE M.	00-42-44-19-01-018-021.0	1	\$6,906.46	\$6,906.46	626.8054118	\$626.81	
	8211 BOWIE WAY LAKE WORTH, FL 33467-1181	PALM BEACH RANCHETTES UNIT A LOT 21 SEC S			/			
362	ABHAU, BARBARA J.	00-42-44-19-01-019-001.0	1	\$6,906.46	\$6,906.46	626.8054118	\$626.81	
	8360 BOWIE WAY LAKE WORTH, FL 33467-1164	PALM BEACH RANCHETTES UNIT A LOT 1 SEC T						
363	PAYMENT, RONALD E. & JANICE I.	00-42-44-19-01-019-002.0	1	\$6,906.46	\$6,906.46	626.8054118	\$626.81	
	8296 BOWIE WAY LAKE WORTH, FL 33467-1164	PALM BEACH RANCHETTES UNIT A LOT 2 SEC T						
364	FALCO, MARK A.	00-42-44-19-01-019-003.0	1	\$6,906.46	\$6,906.46	626.8054118	\$626.81	
	8252 BOWIE WAY LAKE WORTH, FL 33467-1164	PALM BEACH RANCHETTES UNIT A LOT 3 SEC T						
365	GRIFFIN, ROBERT M. JR. & PATRICIA	00-42-44-19-01-019-004.0	1	\$6,906.46	\$6,906.46	626.8054118	\$626.81	
	8353 PALOMINO DR LAKE WORTH, FL 33467-1185	PALM BEACH RANCHETTES UNIT A LT 4 SEC T						



PALM BEACH RANCHETTES SPECIAL ASSESSMENT PROGRAM WATER MAIN EXTENSION PROJECT

FUND /	AGENCY	ORG	COMMISSION DISTRICT	SECTION	TOWNSH	P RANGE	
4013	721	W021	6 TONY MASILOTTI	19	44S	42E	
L				20	448	42E	

No.	Homeowner/Mailing Address	PCN/Legal Description	Parcel	Cost/Per Parcel	Total Assessment	Annual Cost/Per Parcel	Annual Cost/Per Year	Notes
366 R	OBERTS THOMAS &	00-42-44-19-01-019-005.0	1	\$6,906.46	\$6,906.46	626.8054118	\$626.81	
_	295 PALOMINO DR AKE WORTH, FL 33467-1115	PALM BEACH RANCHETTES UNIT A LOT 5 SEC T						
367 M	IORRIS, ROBERT	00-42-44-19-01-019-006.0	1	\$6,906.46	\$6,906.46	626.8054118	\$626.81	
_	231 PALOMINO DR AKE WORTH, FL 33467-1115	PALM BEACH RANCHETTES UNIT A LOT 6 SEC T						
368 N	IIESPODZIANSK,I F. & MARCIE J.	00-42-44-19-01-020-001.0	1	\$6,906.46	\$6,906.46	626.8054118	\$626.81	
_	470 PALOMINO DR AKE WORTH, FL 33467-1184	PALM BEACH RANCHETTES UNIT A LOT 1 SEC U						
369 L	ANNON, FRANK A.	00-42-44-19-01-020-002.0	1	\$6,906.46	\$6,906.46	626.8054118	\$626.81	
	440 PALOMINO DR AKE WORTH, FL 33467-1184	RALM BEACH RANCHETTES UNIT A LT 2 SEC U						
370 C	EUNNINGHAM, JOHN D. & PATRICIA S.	00-42-44-19-01-020-003.0	1	\$6,906.46	\$6,906.46	626.8054118	\$626.81	
_	394 PALOMINO DR AKE WORTH, FL 33467-1116	PALM BEACH RANCHETTES UNIT A LOT 3 SEC U						

Palm Beach County Water Utilities Project#: 03-195

Assessment Roll - Final

PALM BEACH RANCHETTES SPECIAL ASSESSMENT PROGRAM WATER MAIN EXTENSION PROJECT

4013 721 W021 6 TONY MASILOTTI 19 44S 42E	FUND	AGENCY	ORG	COMMISSION DISTRICT	SECTION	TOWNSH	IP RANGE	
	4013	721	W021	6 TONY MASILOTTI	19	44S	42E	
					20	44S	42E	1

No.	Homeowner/Mailing Address	PCN/Legal Description	Parcel	Cost/Per Parcel	Total Assessment	Annual Cost/Per Parcel	Annual Cost/Per Year	Notes
371	ANDERSON, KENNETH D. & TRACY L. ROSS	00-42-44-19-01-020-004.0	1	\$6,906.46	\$6,906.46	626.8054118	\$626.81	
	8354 PALAMINO DR LAKE WORTH, FL 33467-1116	PALM BEACH RANCHETTES UNIT A LOT 4 SEC U						
372	MCLEOD, PATRICK & PAULA	00-42-44-19-01-020-005.0	1	\$6,906.46	\$6,906.46	626.8054118	\$626.81	
	8316 PALOMINO DR LAKE WORTH, FL 33467-1116	PALM BEACH RANCHETTES UNIT A LOT 5 SEC U						
373	GAUB, LINDA L.	00-42-44-19-01-020-006.0	1 .	\$6,906.46	\$6,906.46	626.8054118	\$626.81	6
	8264 PALOMINO DR LAKE WORTH, FL 33467-1183	PALM BEACH RANCHETTES UNIT A LOT 6 SEC U						
374	BAKER, LEON S. & JUNE J.	00-42-44-19-01-020-007.0	1	\$6,906.46	\$6,906.46	626.8054118	\$626.81	
	8230 PALOMINO DR LAKE WORTH, FL 33467-1183	RALM BEACH RANCHETTES UNIT A LOT 7 SEC U						
375	CAMPBELL THEODORE R &	00-42-44-19-01-020-008.0	1	\$6,906.46	\$6,906.46	626.8054118	\$626.81	
	8188 PALOMINO DR LAKE WORTH, FL 33467-1182	PALM BEACH RANCHETTES UNIT A LTS 8 & 20 SEC U						

Assessments which have not been paid in full within thirty days after completion of the subject improvements for which said assessment was made, will be charged interest at a rate of six and a half (6.5) percent per annum from the date of the acceptance of said improvement by Palm Beach County and shall be payable in twenty equal annual installments of principal and interest.

Jun 29, 2006 13:09:45 Page 75 of 86



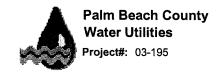
PALM BEACH RANCHETTES SPECIAL ASSESSMENT PROGRAM WATER MAIN EXTENSION PROJECT

FUND	AGENCY	/ ORG	COMMISSION DISTRICT	SECTION	TOWNSHI	RANGE	
4013	721	W021	6 TONY MASILOTTI	19	448	42E	
		J		20	448	42E	

No.	Homeowner/Mailing Address	PCN/Legal Description	Parcel	Cost/Per Parcel	Total Assessment	Annual Cost/Per Parcel	Annual Cost/Per Year	Notes
376 AV	ERY, MARY A.	00-42-44-19-01-020-009.0	1	\$6,906.46	\$6,906.46	626.8054118	\$626.81	
	86 COCONUT DR KE WORTH, FL 33467-6302	PALM BEACH RANCHETTES UNIT A LOT 9 SEC U						
377 AB	OUGANEM, AARON & SION E.	00-42-44-19-01-020-013.0	1,	\$6,906.46	\$6,906.46	626.8054118	\$626.81	
PO	BOX 1407 ZONA 9-A	PALM BEACH RANCHETTES UNIT A LOT 13 SEC U						
		•						
378 AB	OUGANEM HAIM &	00-42-44-19-01-020-014.0	1	\$6,906.46	\$6,906.46	626.8054118	\$626.81	
PC	BOX 0301 00318	PALM BEACH RANCHETTES UNIT A LOT 14 SEC U						
379 HC	OWELL, CAROL & CRAIG	00-42-44-19-01-020-015.0	1	\$6,906.46	\$6,906.46	626.8054118	\$626.81	
	01 PINETTA CIR ELLINGTON, FL 33414-6015	PALM BEACH RANCHETTES UNIT A LOT 15 SEC U						
380 GI	TZEN, NORMAN J. JR.	00-42-44-19-01-020-016.0	1	\$6,906.46	\$6,906.46	626.8054118	\$626.81	
	55 RODEO DR KE WORTH, FL 33467-1137	PALM BEACH RANCHETTES UNIT A LOT 16 SEC U						

Assessments which have not been paid in full within thirty days after completion of the subject improvements for which said assessment was made, will be charged interest at a rate of six and a half (6.5) percent per annum from the date of the acceptance of said improvement by Palm Beach County and shall be payable in twenty equal annual installments of principal and interest.


Jun 29, 2006 13:09:45



PALM BEACH RANCHETTES SPECIAL ASSESSMENT PROGRAM WATER MAIN EXTENSION PROJECT

FUND.	AGENCY	ORG	COMMISSION DISTRICT	SECTION	TOWNSHI	P RANGE
4013	721	W021	6 TONY MASILOTTI	19	44S	42E
				20	448	42E

No.	Homeowner/Mailing Address	PCN/Legal Description	Parcel	Cost/Per Parcel	Total Assessment	Annual Cost/Per Parcel	Annual Cost/Per Year	Notes
381	BENCHETRIT, MORDY & SIMCHA	00-42-44-19-01-020-017.0	1	\$6,906.46	\$6,906.46	626.8054118	\$626.81	
	8315 RODEO DR LAKE WORTH, FL 33467-1137	PALM BEACH RANCHETTES UNIT A LT 17 SEC U						
382	FRAKER, CLARK L. & MELINDA L.	00-42-44-19-01-020-018.0	1	\$6,906.46	\$6,906.46	626.8054118	\$626.81	
	8265 RODEO DR LAKE WORTH, FL 33467-1168	PALM BEACH RANCHETTES UNIT A LOT 18 SEC U						
383	CORLISS, ALFRED E.	00-42-44-19-01-020-019.0	1	\$6,906.46	\$6,906.46	626.8054118	\$626.81	
	8335 RODEO DR LAKE WORTH, FL 33467-1137	PALM BEACH RANCHETTES UNIT A LOT 19 SEC U						
384	CAMPBELL, THEODORE R. & LEILANI	00-42-44-19-01-020-020.0	1	\$6,906.46	\$6,906.46	626.8054118	\$626.81	
	P.O.BOX 20486 WEST PALM BEACH, FL 33416	PALM BEACH RANCHETTES UNIT A LT 20 SEC U						
385	BAKER, MICHAEL D. & ELLIE D.	00-42-44-19-01-020-021.0	1	\$6,906.46	\$6,906.46	626.8054118	\$626.81	
	8129 RODEO DR LAKE WORTH, FL 33467-1180	PALM BEACH RANCHETTES UNIT A LOT 21 SEC U						



PALM BEACH RANCHETTES SPECIAL ASSESSMENT PROGRAM WATER MAIN EXTENSION PROJECT

FUND	AGENCY	ORG	COMMISSION DISTRICT	SECTION	TOWNSHI	P RANGE
4013	721	W021	6 TONY MASILOTTI	19	448	42E
		j		20	448	42E

No.	Homeowner/Mailing Address	PCN/Legal Description	Parcel	Cost/Per Parcel	Total Assessment	Annual Cost/Per Parcel	Annual Cost/Per Year	Notes
386 H	AGLER, KURT S. & KATHY J.	00-42-44-19-01-021-001.0	1	\$6,906.46	\$6,906.46	626.8054118	\$626.81	
	260 MANCHO WAY AKE WORTH, FL 33467-1110	PALM BEACH RANCHETTES UNIT A LOT 1 SEC V						
387 O	DLSON, DANIEL R.	00-42-44-19-01-021-002.0	1	\$6,906.46	\$6,906.46	626.8054118	\$626.81	
	350 MANCHO WAY AKE WORTH, FL 33467-1190	PALM BEACH RANCHETTES UNIT A LOT 2 SEC V						
388 A	DAMS, JOHN H. & SHELLEY M.	00-42-44-19-01-021-003.0	1	\$6,906.46	\$6,906.46	626.8054118	\$626.81	
-	128 RODEO DR AKE WORTH, FL 33467-1167	PALM BEACH RANCHETTES UNIT A LOT 3 SEC V						
389 C	OPPOLA, FRED P. & MAUREEN R.	00-42-44-19-01-021-004.0	1	\$6,906.46	\$6,906.46	626.8054118	\$626.81	
_	188 RODEO DR AKE WORTH, FL 33467-1167	PALM BEACH RANCHETTES UNIT A LT 4 SEC V						
390 F	LUSHING, DENNIS W. & MARY K.	00-42-44-19-01-021-005.0	1	\$6,906.46	\$6,906.46	626.8054118	\$626.81	
	230 RODEO DR AKE WORTH, FL 33467-1167	PALM BEACH RANCHETTES UNIT A LOT 5 SEC V						



PALM BEACH RANCHETTES SPECIAL ASSESSMENT PROGRAM WATER MAIN EXTENSION PROJECT

FUND AGENCY ORG	COMMISSION DISTRICT	SECTION	TOWNSH	IP RANGE
4013 721 W021	6 TONY MASILOTTI	19	44 S	42E
		20	448	42E

No.	Homeowner/Mailing Address	PCN/Legal Description		Parcel	Cost/Per Parcel	Total Assessment	Annual Cost/Per Parcel	Annual Cost/Per Year	Notes
391 BAS	SSO, RENZO	00-42-44-19-01-021-006.0		1	\$6,906.46	\$6,906.46	626.8054118	\$626.81	
MAF	RACAIBO ZULIA	PALM BEACH RANCHETTES UNIT A LOT 6 SEC V							
392 SCH	HWARTZBERG, BARBARA	00-42-44-19-01-021-007.0		1	\$6,906.46	\$6,906.46	626.8054118	\$626.81	
	2 RODEO DR Œ WORTH, FL 33467-1138	PALM BEACH RANCHETTES UNIT A LOT 7 SEC V							
393 BAT	TEN, STEVEN M. & VETA A.	00-42-44-19-01-021-008.0		1	\$6,906.46	\$6,906.46	626.8054118	\$626.81	
	6 RODEO DR (E WORTH, FL 33467-1138	PALM BEACH RANCHETTES UNIT A LOT 8 SEC V							
394 HON	MER, HAL K. & PAMELA	00-42-44-19-01-021-009.0	·	1	\$6,906.46	\$6,906.46	626.8054118	\$626.81	
	2 RODEO DR E WORTH, FL 33467-1138	RALM BEACH RANCHETTES UNIT A LOT 9 SEC V							
395 WIC	HELE, BRIAN T. & JEAN A.	00-42-44-19-01-021-010.0		1	\$6,906.46	\$6,906.46	626.8054118	\$626.81	
	8 RODEO DR E WORTH, FL 33467-1138	PALM BEACH RANCHETTES UNIT A LOT 10 SEC V							



PALM BEACH RANCHETTES SPECIAL ASSESSMENT PROGRAM WATER MAIN EXTENSION PROJECT

FUN			ORG	COMMISSION DISTRICT	SECTION	TOWNSH	P RANGE
401	3	721	W021	6 TONY MASILOTTI	19	44S	42E
					20	448	42E

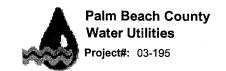
No.	Homeowner/Mailing Address	PCN/Legal Description	Parcel	Cost/Per Parcel	Total Assessment	Annual Cost/Per Parcel	Annual Cost/Per Year	Notes
396	TATUM, TIMOTHY & AVRIL R.	00-42-44-19-01-021-011.0	1	\$6,906.46	\$6,906.46	626.8054118	\$626.81	Hotes
	3356 BLANCHETTE TRL LAKE WORTH, FL 33467-1104	PALM BEACH RANCHETTES UNIT A LOT 11 SEC V						
397	CEVAAL, WILLIAM	00-42-44-19-01-021-012.0	1	\$6,906.46	\$6,906.46	626.8054118	\$626.81	
	3390 BLANCHETTE TRL LAKE WORTH, FL 33467-1104	PALM BEACH RANCHETTES UNIT A LOT 12 SEC V						
398	CARROLL, STEPHEN M. & PATTY A.	00-42-44-19-01-021-013.0	1	\$6,906.46	\$6,906.46	626.8054118	\$626.81	
	8441 PINTO DR LAKE WORTH, FL 33467-1130	PALM BEACH RANCHETTES UNIT A LOT 13 SEC V						
399	PEREZ, BARBARA Y. & RICARDO L.	00-42-44-19-01-021-014.0	1	\$6,906.46	\$6,906.46	626.8054118	\$626.81	
	8393 PINTO DR LAKE WORTH, FL 33467-1130	PALM BEACH RANCHETTES UNIT A LOT 14 SEC V						
400	BASSO, GIUSEPPE G. & ANNA M.	00-42-44-19-01-021-015.0	1	\$6,906.46	\$6,906.46	626.8054118	\$626.81	
	MARACAIBO ZULIA	PALM BEACH RANCHETTES UNIT A LOT 15 SEC V						



PALM BEACH RANCHETTES SPECIAL ASSESSMENT PROGRAM WATER MAIN EXTENSION PROJECT

FUND	AGENCY	ORG	COMMISSION DISTRICT	SECTION	TOWNSHI	P RANGE
4013	721	W021	6 TONY MASILOTTI	19	44S	42E
		J		20	44S	42E
				<u> </u>		<u></u>

No.	Homeowner/Mailing Address	PCN/Legal Description	Parcel	Cost/Per Parcel	Total Assessment	Annual Cost/Per Parcel	Annual Cost/Per Year	Notes
401	BASSO, GIUSEPPE G. & ANNA M.	00-42-44-19-01-021-016.0	1	\$6,906.46	\$6,906.46	626.8054118	\$626.81	
	MARACAIBO ZULIA	PALM BEACH RANCHETTES UNIT A LOT 16 SEC V						
402	BASSO, RENZO	00-42-44-19-01-021-017.0	1	\$6,906.46	\$6,906.46	626.8054118	\$626.81	
	MARACAIBO ZULIA	PALM BEACH RANCHETTES UNIT A LOT 17 SEC V				,		
403	MCGUIRE, EDWARD	00-42-44-19-01-021-018.0	1	\$6,906.46	\$6,906.46	626.8054118	\$626.81	
	8237 PINTO DR LAKE WORTH, FL 33467-1192	PALM BEACH RANCHETTES UNIT A LOT 18 SEC V						
404	BECK, KENNETH & COLLEEN	00-42-44-19-01-021-019.0	1	\$6,906.46	\$6,906.46	626.8054118	\$626.81	
	8187 PINTO DR LAKE WORTH, FL 33467-1170	PALM BEACH RANCHETTES UNIT A LOT 19 SEC V						
405	THAETER, RONALD & SORPHEA	00-42-44-19-01-021-020.0	1	\$6,906.46	\$6,906.46	626.8054118	\$626.81	
	1024 SALMON ISLE WEST PALM BEACH, FL 33413-3018	PALM BEACH RANCHETTES UNIT A LOT 20 SEC V						



PALM BEACH RANCHETTES SPECIAL ASSESSMENT PROGRAM WATER MAIN EXTENSION PROJECT

FUND	AGENC	/ ORG	COMMISSION DISTRICT	SECTION	TOWNSH	P RANGE
4013	721	W021	6 TONY MASILOTTI	19	44S	42E
		J		20	448	42E

No.	Homeowner/Mailing Address	PCN/Legal Description	Parcel	Cost/Per Parcel	Total Assessment	Annual Cost/Per Parcel	Annual Cost/Per Year	Notes
406 WC	DLOSH CORY L	00-42-44-19-01-021-021.0	1	\$6,906.46	\$6,906.46	626.8054118	\$626.81	
	08 PANCHO WAY KE WORTH, FL 33467-1162	PALM BEACH RANCHETTES UNIT A LOT 21 SEC V		·				
407 BO	YKIN, CHARLES D. & MARY G.	00-42-44-19-01-021-022.0	1	\$6,906.46	\$6,906.46	626.8054118	\$626.81	
	44 PANCHO WAY KE WORTH, FL 33467-1162	PALM BEACH RANCHETTES UNIT A LOT 22 SEC V						
408 PA	RKER, WINSLOW J. & SANDRA G.	00-42-44-19-01-021-023.0	1	\$6,906.46	\$6,906.46	626.8054118	\$626.81	
	73 PANCHO WAY KE WORTH, FL 33467-1100	PALM BEACH RANCHETTES UNIT A LOT 23 SEC V						
409 MIL	LLER, TOD D. & BEVERLY A.	00-42-44-19-01-022-001.0	1	\$6,906.46	\$6,906.46	626.8054118	\$626.81	
	72 PINTO DR KE WORTH, FL 33467-1155	PALM BEACH RANCHETTES UNIT A LOT 1 SEC W						
410 RO	MAN, CARLOS A.	00-42-44-19-01-022-002.0	1	\$6,906.46	\$6,906.46	626.8054118	\$626.81	
	12 PINTO DR KE WORTH, FL 33467-1155	PALM BEACH RANCHETTES UNIT A LOT 2 SEC W						



PALM BEACH RANCHETTES SPECIAL ASSESSMENT PROGRAM WATER MAIN EXTENSION PROJECT

FUND A	AGENC	Y ORG	COMMISSION DISTRICT	SECTION	TOWNSH	P RANGE	
4013	721	W021	6 TONY MASILOTTI	19	448	42E	
				20	448	42E	

No.	Homeowner/Mailing Address	PCN/Legal Description	Parcel	Cost/Per Parcel	Total Assessment	Annual Cost/Per Parcel	Annual Cost/Per Year	Notes
411	VANREIL CORBIN PATRICIA E	00-42-44-19-01-022-003.0	1	\$6,906.46	\$6,906.46	626.8054118	\$626.81	
	8392 PINTO DR LAKE WORTH, FL 33467-1155	PALM BEACH RANCHETTES UNIT A LOT 3 SEC W						
412	ROBERTS, ROSE MARIE	00-42-44-19-01-022-004.0	1	\$6,906.46	\$6,906.46	626.8054118	\$626.81	
	8356 PINTO DR LAKE WORTH, FL 33467-1155	PALM BEACH RANCHETTES UNIT A LOT 4 SEC W						
413	ROBERTS, ROSE MARIE (TR) & MELISSA (TR)	00-42-44-19-01-022-005.0	1	\$6,906.46	\$6,906.46	626.8054118	\$626.81	
	8356 PINTO DR LAKE WORTH, FL 33467-1155	PALM BEACH RANCHETTES UNIT A LOT 5 SEC W						
414	FULCHER, RICHARD & ANDREA	00-42-44-19-01-022-006.0	1	\$6,906.46	\$6,906.46	626.8054118	\$626.81	
	8266 PINTO LN LAKE WORTH, FL 33467-1155	PALM BEACH RANCHETTES UNIT A LOT 6 SEC W						
415	FIELDING, SHERON	00-42-44-19-01-022-007.0	1	\$6,906.46	\$6,906.46	626.8054118	\$626.81	
	8228 PINTO DR LAKE WORTH, FL 33467-1155	PALM BEACH RANCHETTES UNIT A LT 7 SEC W						



PALM BEACH RANCHETTES SPECIAL ASSESSMENT PROGRAM WATER MAIN EXTENSION PROJECT

FUND AGENCY ORG	COMMISSION DISTRICT	SECTION	TOWNSH	P RANGE
4013 721 W021	6 TONY MASILOTTI	19	448	42E
		20	448	42E

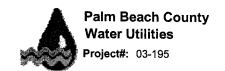
No.	Homeowner/Mailing Address	PCN/Legal Description	Parcei	Cost/Per Parcel	Total Assessment	Annual Cost/Per Parcel	Annual Cost/Per Year	Notes
416	BERRA DANIEL &	00-42-44-19-01-022-008.0	1	\$6,906.46	\$6,906.46	626.8054118	\$626.81	
	8186 PINTO DR LAKE WORTH, FL 33467-1169	PALM BEACH RANCHETTES UNIT A LOT 8 SEC W						
417	COLLIER, EARL H. JR & JUDITH A.	00-42-44-19-01-022-009.0	1	\$6,906.46	\$6,906.46	626.8054118	\$626.81	
	3439 PANCHO WAY LAKE WORTH, FL 33467-1163	PALM BEACH RANCHETTES UNIT A LOT 9 SEC W						
418	BOYLE, DONN J. & JOYCE	00-42-44-19-01-022-010.0	1	\$6,906.46	\$6,906.46	626.8054118	\$626.81	
	3472 BLANCHETTE TRL LAKE WORTH, FL 33467-1106	PALM BEACH RANCHETTES UNIT A LT 10 SEC W						
419	AVNER, MARK H.	00-42-44-19-01-022-011.0	, 1	\$6,906.46	\$6,906.46	626.8054118	\$626.81	
	8439 EL PASO DR LAKE WORTH, FL 33467	PALM BEACH RANCHETTES UNIT A LOT 11 SEC W						
420 l	LIBERTO JASON W &	00-42-44-19-01-022-012.0	1	\$6,906.46	\$6,906.46	626.8054118	\$626.81	
	82 PLANTATIONBLV LAKE WORTH, FL 33467-6547	PALM BEACH RANCHETTES UNIT A LOT 12 SEC W						



PALM BEACH RANCHETTES SPECIAL ASSESSMENT PROGRAM WATER MAIN EXTENSION PROJECT

FUND AGENCY ORG	COMMISSION DISTRICT	SECTION	TOWNSH	P RANGE
4013 721 W021	6 TONY MASILOTTI	19	448	42E
		20	448	42E

No.	Homeowner/Mailing Address	PCN/Legal Description	Parcel	Cost/Per Parcel	Total Assessment	Annual Cost/Per Parcel	Annual Cost/Per Year	Notes
421	ERICHSEN, PATRICIA A. & JOAN L. ENSINK	00-42-44-19-01-022-013.0	1	\$6,906.46	\$6,906.46	626.8054118	\$626.81	
	8357 EL PASO DR LAKE WORTH, FL 33467-1107	PALM BEACH RANCHETTES UNIT A LOT 13 SEC W						
422	METTS, DANNY R. & MARIE	00-42-44-19-01-022-014.0	1	\$6,906.46	\$6,906.46	626.8054118	\$626.81	
	8311 EL PASO DR LAKE WORTH, FL 33467-1107	PALM BEACH RANCHETTES UNIT A LOT 14 SEC W						
423	GREGORY, MARK A. & FLAVIA T. PENSO	00-42-44-19-01-022-015.0	1	\$6,906.46	\$6,906.46	626.8054118	\$626.81	
	8263 EL PASO DR LAKE WORTH, FL 33467-1166	PALM BEACH RANCHETTES UNIT A LOT 15 SEC W					*	
424	CHEN, WILFRED G. & RAJANOAYER	00-42-44-19-01-022-016.0	1	\$6,906.46	\$6,906.46	626.8054118	\$626.81	
	9200 SW 59TH ST MIAMI, FL 33173-1660	PALM BEACH RANCHETTES UNIT A LOT 16 SEC W						
425	CRAWFORD, GLENN H. III	00-42-44-19-01-022-017.0	1	\$6,906.46	\$6,906.46	626.8054118	\$626.81	
	8188 EL PASO DR LAKE WORTH, FL 33467-1165	PALM BEACH RANCHETTES UNIT A LOT 17 SEC W						



PALM BEACH RANCHETTES SPECIAL ASSESSMENT PROGRAM WATER MAIN EXTENSION PROJECT

FUND	AGENCY	ORG	COMMISSION DISTRICT	SECTION	TOWNSHI	P RANGE	
4013	721	W021	6 TONY MASILOTTI	19	44S	42E	
· · /// · · · · · · · · · · · · · · · ·	*			20	448	42E	

						Annual	Annual	
<u>No.</u>	Homeowner/Mailing Address	PCN/Legal Descript	ion Parcel	Cost/Per Parcel	Total Assessment	Cost/Per Parcel	Cost/Per Year	Notes
426 BREFFLE	, VICTOR A. & KELLY L.	00-42-44-19-01-022-018.0	1	\$6,906,46	\$6,906,46	626.8054118	\$626.81	

3475 PANCHO WAY LAKE WORTH, FL 33467-1163 PALM BEACH RANCHETTES UNIT A LOT 18 SEC W

Total: 426 Total: \$2,942,151.96

	Note Description/Totals	
1	MODIFIED ASSIGNED FRONTAGE	0
2	CONFIDENTIAL RECORD	0
3	UNITY OF TITLE	0
4	TAX MAP FRONTAGE	0
5	SCALED FRONTAGE	0
6	SURVEY	5
7	PAPA FRONTAGE	0
8	VERIFY LEGAL, OWNER CONTESTING TAXES	0

RESOLUTION NO. R-2004-2615

RESOLUTION OF THE BOARD OF COUNTY COMMISSIONERS OF PALM BEACH COUNTY, FLORIDA, CONFIRMING THE SPECIAL ASSESSMENT ROLL FOR PALM BEACH RANCHETTES WATER MAIN IMPROVEMENT PROJECT

WHEREAS, pursuant to Section 8 of Ordinance 2001-0010, the Board of County Commissioners held a public hearing at 9:30 A.M. on the 21th day of December 2004, at the Commission Chambers of the Board of County Commissioners of Palm Beach County; Florida, so as to satisfy the requirements of Ordinance 2001-0010; and

WHEREAS, the Board of County Commissioners finds that the public notification and public hearing requirements of Ordinance 2001-0010 have been complied with; and

WHEREAS, the Board of County Commissioners intends to levy special assessment(s) upon the properties located in the Palm Beach Ranchettes for the purpose of funding a water main extension; and

WHEREAS, the total assessable costs of the improvement project shall not exceed \$3,137,916.00; and

WHEREAS, the method of apportioning the assessable costs of the improvement project among the parcels of property located within the boundaries of the improvement project shall be by parcel method; and

WHEREAS, the maximum dollar amount of each assessment unit shall be \$7,366 per parcel based on 426 parcels; and

WHEREAS, the Board of County Commissioners finds that each parcel listed in the Special Assessment Roll, which is attached hereto and incorporated herein as Attachment "3", will obtain a special benefit, that is at least equal to the amount of special assessment made against each such parcel; and

NOW, THEREFORE, BE IT RESOLVED BY THE BOARD OF COUNTY COMMISSIONERS OF PALM BEACH COUNTY, FLORIDA, that:

- 1. The Special Assessment Roll for the Palm Beach Ranchettes Water Main Improvement Project is hereby approved and confirmed, and the special assessments set forth therein shall be collected in accordance with the provisions of the Uniform Assessment Collection Act and Ordinance 2001-0010.
- 2. The special assessment(s) set forth in the Special Assessment Roll shall constitute a lien(s) against the assessed property equal in rank and dignity with the liens of all state, county, district or municipal taxes and other non-ad valorem assessments. Except as otherwise provided by law, such lien(s) shall be superior in dignity to all other liens, titles and claims, until paid.
- 3. Any and all special assessments made pursuant to this Resolution, which have not been paid in full within thirty (30) days after completion of the improvement project for which the assessments were made, shall be subject to interest at the rate of six and one half percent (6 $\frac{1}{2}$ %) per year and shall be payable in twenty (20) equal installments of principal and interest.

- 4. If any special assessment made under this Resolution shall be either in whole or in part vacated or set aside by the judgment of any court, or if the Board of County Commissioners shall be satisfied that any such assessment is so irregular or defective that same cannot be enforced or collected, or if the Board shall have omitted to make such assessment when it might have done so, the Board of County Commissioners shall take all necessary steps to cause a new assessment to be made for any improvement and against any property specially benefited by such improvement, following the provisions of Ordinance 2001-0010. In case the second assessment shall also be invalid, the Board of County Commissioners may obtain and make other assessments until a valid assessment is made.
- 5. The Clerk of this Board shall cause this Resolution to be recorded in the Official Records of Palm Beach County, Florida, in the Office of the Clerk of the Circuit Court.

The foregoing Resolution was offered by Commissioner <u>Aaronson</u> who moved its adoption. The motion was seconded by Commissioner <u>Marcus</u> and upon being put to a vote; the vote was as follows:

Commissioner Tony Masilotti, Chairman - Aye
Commissioner Addie L. Greene, Vice Chairperson
Commissioner Karen T. Marcus - Aye
Commissioner Jeff Koons - Aye
Commissioner Warren H. Newell - Absent
Commissioner Mary McCarty - Aye
Commissioner Burt Aaronson - Aye

The Chair thereupon declared the Resolution duly passed and adopted this day of ________, 2004.

PALM BEACH COUNTY, FLORIDA, BY ITS BOARD OF COUNTY COMMISSIONERS

Dorothy H. Will

APPROVED AS TO FORM AND

LEGAL SUFFICIENCY

REPORT OF COST - FINAL PALM BEACH RANCHETTES WATER MAIN IMPROVEMENT SPECIAL ASSESSMENT PROJECT PROJECT NO. WUD 03-195 COMMISSION DISTRICT 6 SECTION 19, 20, TOWNSHIP 44S, RANGE 42E FUND 4013 DEPT 721 UNIT W021 OBJECT 6543

	ESTIMATED	<u>ACTUAL</u>	<u>DIFFERENCE</u>
Construction Bid Price	\$2,497,971.48	\$2,497,971.48	\$0.00
Cost Over-run/Under-run	<u>\$0.00</u>	<u>\$3,104.39</u>	<u>\$3,104.39</u>
Assessable Construction Cost ·	\$2,497,971.48	\$2,501,075.87	\$3,104.39
Construction Contingency	\$199,086.52	\$0.00	(\$199,086.52)
Engineering Fee (1)	\$266,000.00	\$266,000.00	\$0.00
Inspection Fee (2%) (2)	\$49,959.43	\$50,021.52	\$62.09
Administration Fee (5%) (3)	\$124,898.57	\$125,053.79	\$155.22
Administrative Adjustment (4)	<u>\$0.00</u>	<u>\$0.78</u>	<u>\$0.78</u>
Total Assessable Cost	\$3,137,916.00	\$2,942,151.96	(\$195,764.04)
Per Parcel	426.00	426.00	0
Cost per Parcel	\$7,366.00	\$6,906.46	(\$459.54)

Notes:

- 1. Engineering Fee is for the cost of survey, design and drafting from Heller, Weaver and Sheremeta, Inc.
- 2. Inspection Fee is 2% of the Assessable Construction Cost.
- 3. Administrative Fee is 5% of the Assessable Construction Cost.
- 4. Adjustment to administrative cost to round the cost per parcel to the nearest cent.

FINAL AUTHORIZATION SUMMARY

Attachment 6

abmitted by: WATER UTILITIES DEPARTMENT (Engineering Division)

Final Acceptance and Final Payment in the amount of \$158,849.69 to Foster Marine Contractors, Inc. for construction of water mains in Palm Beach Ranchettes Area. Project No. WUD 03-195; Document R2004-0657 (Work Authorization No. 12, R2004-2617) Account No. 4013-721-W021-6543

District: 6

SUMMARY: On December 21, 2004 the BCC approved Work Authorization # 12 to Contract No. R2004-0657 with Foster Marine Contractors for construction of the Water Mains in Palm Beach Ranchettes Area. The project consisted of installation of approximately 60,700 L.F. of 6" Water Mains and 5,500 L. F. of 8" water mains. The project was bid with an 15.0% overall M/WBE participation goal. Foster Marine originally proposed M/WBE participation for this authorization of 15.24% overall. Actual M/WBE participation achieved was 22.67 % overall. Other, based upon the final contract amount. Foster Marine has satisfactorily completed the work required under the contract documents. The Office of Small Business Assistance has recommended approval of the final payment.

Background and Justification: The Water Utilities Department compiled the documentation necessary for Final Acceptance and Final Payment of the contract with Foster Marine.

\$ 2,497,971.48- Original Authorization Amount

\$ 3,104.39 - Previous Supplements

2,501,075.87 - Final Authorization Amount

\$2,342,226.18 - Previous Payments

\$ 158,849.69 - Final Payment

APPROVED BY THE CONTRACT REVIEW COMMITTEE

Attachments for Committee:

- 1. Project Location Map
- 2. Payment Application No.11, Final
- 3. Final Warranty of Title
- 4. M/WBE Construction Activity Report, Payment Certifications and Approval
- 5. Contractor's Certification of Final Completion
- 6. Consent of Surety to Final Payment
- 7. Release of Liens
- 8. Land Development Approval
- 9. Health Department Approval
- 10.Approved Supplements

Recommended By:	()	612	مادار	
Director of Engineer	ring/WUD		Date	
Recommended By: Director of Water U	Bulg Bean	n 61	23/06	
Director of Water U	Mities Department	11.	Date	
Approved By:	H/~ «	Je Halt	- 715/OK	<u></u>
Contract Review Co	ommittee V		Date	