Agenda Item #: 3-C-6

PALM BEACH COUNTY BOARD OF COUNTY COMMISSIONERS

AGENDA ITEM SUMMARY

	August 15, 2006	[X]	Consent Workshop]] Regula		
Department: Submitted By Submitted Fo	: Engineering ar r: Right-of-Way	nd Pu	hlic Works	•] Public	nearing	
Project No. 199	========)3901	===:		====			====
	1	. EXE	CUTIVE BR	<u>IEF</u>			
Motion and Titl parcel of County	e: Staff recommowned land at La	ends wrend	motion to a se Road and l	dop Lanta	t: A Resolutiana Road a	ution re-designa as County right-of	ting a f-way.
Summary: As a property (R-2006 (PREM) is required to the control of the control	a condition of zor 3-0005), the Count red to re-designate and Lantana Roa	ning a ty's P	approval for roperty and R	the I	Lawrence	Road Branch Li	ibrary
District: 3(PK)							
currently under th	a condition of a zootion has been a per jurisdiction of P	REM	and PREM	ount nas r	y Survey (requested t	Section. The lar the re-designation	nd is on.
Attachments:				•			
. Location Map . Resolution with	Fabilities an		•				
resolution with	EXUIDIT "A"						
	=======================================		** ** ** ** ** ** ** ** ** ** ** ** **		•		
ecommended b)_	£.	-	======	6/3c/c4	=== JUL
	Division Director					Date	
oproved by:	3,1,6	<u>J.b</u>	L		_	7/24/01	
	Coudty Engineer	r				Data	

II. FISCAL IMPACT ANALYSIS

A. Five Year Summary of Fiscal Impact:

Fiscal Years Capital Expenditures Operating Costs External Revenues Program Income (County) In-Kind Match (County) NET FISCAL IMPACT	2006 \$ -0- -0- -0- -0- \$ -0-	2007 -0- -0- -0- -0- -0-	2008 -0- -0- -0- -0- -0- -0-	2009 -0- -0- -0- -0- -0-	2010 -0- -0- -0- -0- -0- -0-
# ADDITIONAL FTE POSITIONS (Cumulative)	· ·	·			
Is Item Included in Current Budget Acct No.: Fund Progr	Dept	Yes Unit Obj	ect	No	

B. Recommended Sources of Funds/Summary of Fiscal Impact:

This item has no additional fiscal impact.

C.	Departmental Fiscal Review:	. RD Wand 7/5/06
----	-----------------------------	------------------

	III. REVIEW CO	MMENTS
A.	OFMB Fiscal and/or Contract Dev. and Co	ontrol Comments:
-	0FMB - 18 66 MM N.	Contract Dev. and Control
В.	Approved as to Form and Legal Sufficiency:	This item complies with current


County policies.

C. Other Department Review:

Department Director

This summary is not to be used as a basis for payment.

I:\WP\AgendaPage2\Agnpgtwo2006\No Impact



RESOLUTION NO. R-2006-

RESOLUTION OF THE BOARD OF COUNTY COMMISSIONERS OF PALM BEACH COUNTY, FLORIDA, RE-DESIGNATING COUNTY OWNED PROPERTY ON LAWRENCE ROAD AND LANTANA ROAD IN LANTANA, FLORIDA AS ROAD RIGHT-OF-WAY TO SATISFY THE ZONING APPROVAL REQUIREMENTS OF THE PALM BEACH COUNTY PLANNING, ZONING AND BUILDING DEPARTMENT FOR THE LAWRENCE ROAD BRANCH LIBRARY IN SECTION 01, TOWNSHIP 44, RANGE 42

WHEREAS, Palm Beach County is the owner of certain property on Lawrence Road and Lantana Road in Lantana, Florida, identified in Exhibit "A"; and,

WHEREAS, the Palm Beach County, Planning, Zoning and Building Department has required that the property identified in Exhibit "A" be declared as Road Right-of-Way; and,

WHEREAS, the parcel of County owned land identified in Exhibit "A" is currently under the administration of PREM which has reviewed and approved Exhibit "A" and requested that the property identified therein be re-designated a Road Right-of-Way; and,

WHEREAS, a Resolution is required to record such re-designation in the Public Record; and,

WHEREAS, it is therefore appropriate to approve a Resolution declaring those sections of Lawrence Road and Lantana Road identified in Exhibit "A" for the following public purpose; as Road Right-of-Way;

NOW THEREFORE, BE IT RESOLVED BY THE BOARD OF COUNTY COMMISSIONERS OF PALM BEACH COUNTY, FLORIDA, THAT:

- 1. This Board adopts and ratifies those matters set forth in the foregoing recitals.
- That the Chairman of the Board and the Clerk are hereby authorized to redesignate the County-owned property identified in Exhibit "A" as Road Right-of-Way.

The foregoing Resolution w	as offered by Commissioner
	who moved its adoption. The motion was seconded by
Commissioner	, and upon being put to a vote, the vote was
as follows:	
TONY MASILOTT	ΓI, CHAIRMAN
ADDIE L. GREEN	I, VICE CHAIRPERSON
KAREN T. MARC	US
JEFF KOONS	
WARREN NEWE	LL
MARY McCARTY	
BURT AARONSO	N
The Chairman thereupo	on declared the Resolution duly passed and adopted, 2006
APPROVED AS TO FORM	PALM BEACH COUNTY, FLORIDA
AND LEGAL SUFFICIENCY	BY ITS BOARD OF COUNTY COMMISSIONERS
	Sharon R. Bock, CLERK AND COMPTROLLER
BY:	BY:
County Attorney	Deputy Clerk

page 1 of 4

ADDITIONAL RIGHT-OF-WAY LANTANA ROAD & LAWRENCE ROAD

A PARCEL OF LAND LYING IN HIATUS TRACTS 37 AND 39 TOWNSHIP 44 2 SOUTH, RANGE 42 AND 43 EAST PALM BEACH COUNTY, FLORIDA, ALSO BEING A PORTION OF LOTS 114 THROUGH 125 AND THE EAST 21.7 FEET OF LOT 126 LAKE OSBORNE SUBDIVISION ACCORDING TO THE PLAT THEREOF AS RECORDED IN PLAT BOOK 9 PAGES 42 AND 43, PUBLIC RECORDS OF PALM BEACH COUNTY, FLORIDA, SAID PARCEL BEING PARTICULARLY DESCRIBED AS FOLLOWS.

PALM BEACH COUNTY, FLORIDA, SAID PARCEL BEING PARTICULARLY DESCRIBED AS FOLLOWS.

COMMENCING AT THE SOUTHEAST CORNER OF SECTION 36, TOWNSHIP 44 SOUTH. RANGE 42 EAST; THENCE SOUTH 44°12′26″ EAST ALONG THE HIATUS LINE BETWEEN SAID TRACTS 37 AND 39. A DISTANCE 36.75 FEET TO THE EXISTING SOUTH RIGHT-OF-WAY LINE OF (S.R. NO. 812) LANTANA ROAD ACCORDING TO OFFICIAL RECORD BOOK 10187. PAGE 1848 OF SAID PUBLIC RECORDS AND THE POINT OF BEGINNING OF THE HEREIN DESCRIBED PARCEL; THENCE SOUTH 88°27′07″ EAST ALONG SAID SOUTH RIGHT-OF-WAY LINE OF (S.R. NO. 812) LANTANA ROAD. (SAID SOUTH RIGHT-OF-WAY LINE OF (S.R. NO. 812) LANTANA ROAD. (SAID SOUTH RIGHT-OF-WAY LINE LYING 25.50 FEET SOUTH OF AND PARALLEL WITH THE SOUTH LINE OF SECTION 31 TOWNSHIP 44 SOUTH. RANGE 43 EAST PALM BEACH COUNTY. FLORIDA) A DISTANCE OF 322.78 FEET; THENCE SOUTH 44°29′08″ EAST ALONG SAID SOUTH RIGHT-OF-WAY LINE. A DISTANCE OF 55.54 FEET TO THE EXISTING WEST RIGHT-OF-WAY LINE OF ALONG SAID SOUTH RIGHT-OF-WAY LINE OF AWRENCE ROAD ACCORDING TO DEED BOOK 801. PAGE 577 OF SAID PUBLIC RECORDS. ALSO BEING THE EAST LINE OF SAID LOT 114; THENCE SOUTH 00°31′09″ EAST ALONG SAID WORTH DRAINAGE DISTRICT L-16 CANAL ACCORDING TO DEED BOOK 873. PAGE 386 OF SAID PUBLIC RECORDS (SAID NORTH RIGHT-OF-WAY LINE OF THE EXISTING LAKE WORTH DRAINAGE DISTRICT L-16 CANAL ACCORDING TO DEFICIAL RECORD BOOK 873. PAGE 386 OF SAID PUBLIC RECORDS (SAID NORTH RIGHT-OF-WAY LINE OF THE EXISTING LAKE WORTH DRAINAGE DISTRICT L-16 CANAL ACCORDING TO DEFICIAL RECORD BOOK 873. PAGE 386 OF SAID PUBLIC RECORDS (SAID NORTH RIGHT-OF-WAY LINE OF THE EXISTING LAKE WORTH DRAINAGE DISTRICT L-16 CANAL ACCORDING TO DEFICIAL RECORD BOOK 873. PAGE 386 OF SAID PUBLIC RECORDS (SAID NORTH RIGHT-OF-WAY LINE OF THE EXISTING LAKE WORTH DRAINAGE DISTRICT L-16 CANAL ACCORDING TO DEFICIAL RECORD BOOK 873. PAGE 386 OF SAID PUBLIC RECORDS (SAID NORTH RIGHT-OF-WAY LINE OF THE SAID LOT 114; THENCE NORTH 88°27′07″ WEST ALONG SAID NORTH RIGHT-OF-WAY LINE OF THE SAID LOT 114; THENCE NORTH 88°27′07″ WEST ALONG SAID SOUT

CONTAINING 12,763 SQUARE FEET OR 0.2930 ACRES MORE OR LESS.

LANTANA ROAD AND LAWRENCE ROAD	DO CO DE SE MO. REVISION BY DATE	PALM BEACH COUNTY ENGINEERING AND PUBLIC WORKS
LAWRENCE ROAD ADDITIONAL RIGHT OF WAY	"= 100 i.G. W.M. W.C.E. V.11/06	engineering services
DESIGN FILE NAME S-1-06-2478. DGN S-1-06-2478	FIELD BOOK NO.	160 AUSTRALIAN AVENUE WEST PALM BEACH, FL 35406
		WIST FAUR BEACH, FU WAS

SURVEYOR'S NOTES

BEARINGS ARE BASED ON A GRID (NAD 83, 1990 ADJUSTMENT) BEARING OF SOUTH 88°27'07" EAST ALONG THE NORTH LINE OF HIATUS TRACT 39, TOWNSHIP 44½ SOUTH, RANGE 43 EAST AS DETERMINED BY PALM BEACH COUNTY AND ALL OTHER BEARINGS ARE RELATIVE THERETO.

NO SEARCH OF THE PUBLIC RECORDS HAS BEEN MADE BY THE SIGNING SURVEYOR.

DATE OF AERIAL PHOTO BY OTHERS 02/2004.

COORDINATES SHOWN ARE GRID

DATUM = NAD 83, 1990 ADJUSTMENT

ZONE = FLORIDA EAST

LINEAR UNITS = US SURVEY FOOT

COORDINATE SYSTEM 1983 STATE PLANE TRANSVERSE MERCATOR PROJECTION

ALL DISTANCES ARE GROUND.

PROJECT SCALE FACTOR = 1.00003923

GROUND DISTANCE X SCALE FACTOR = GRID DISTANCE

THIS IS NOT A SURVEY.

IT IS POSSIBLE THAT THERE ARE DEEDS OF RECORD, UNRECORDED DEEDS, EASEMENTS, OR OTHER INSTRUMENTS WHICH COULD AFFECT THE SUBJECT PROPERTY, WHICH ARE UNKNOWN TO THE SIGNING SURVEYOR.

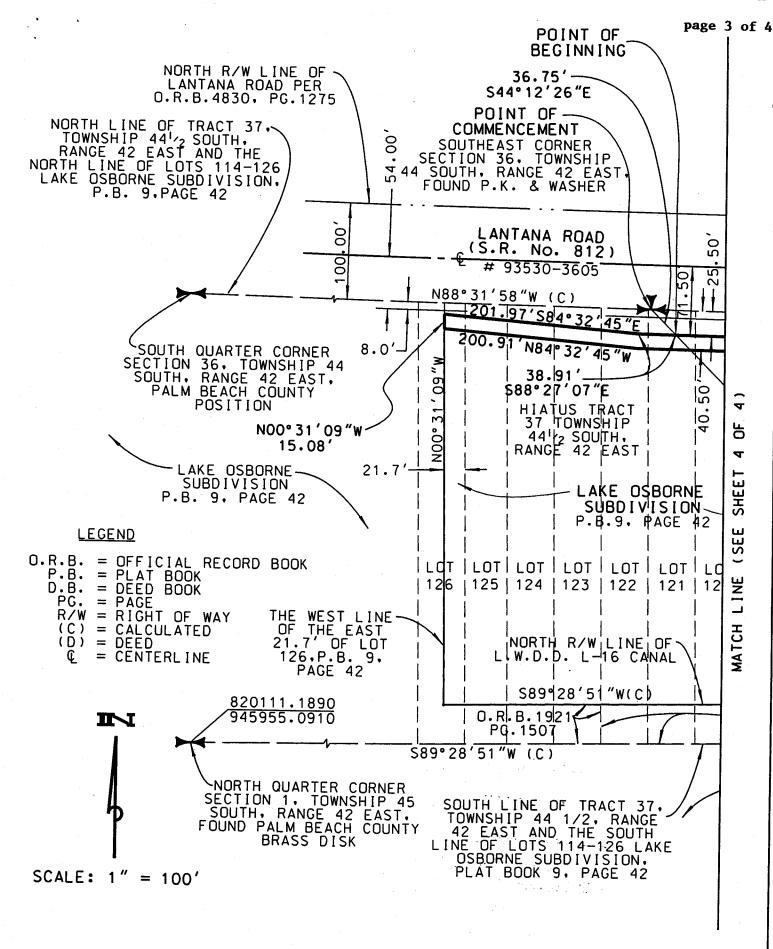
THIS INSTRUMENT PREPARED BY GLENN W. MARK, P.L.S. IN THE OFFICE OF THE COUNTY ENGINEER, 160 AUSTRALIAN AVENUE, WEST PALM BEACH, FLORIDA 33406.

NOT VALID WITHOUT THE SIGNATURE AND THE ORIGINAL RAISED SEAL OF A FLORIDA LICENSED SURVEYOR AND MAPPER.

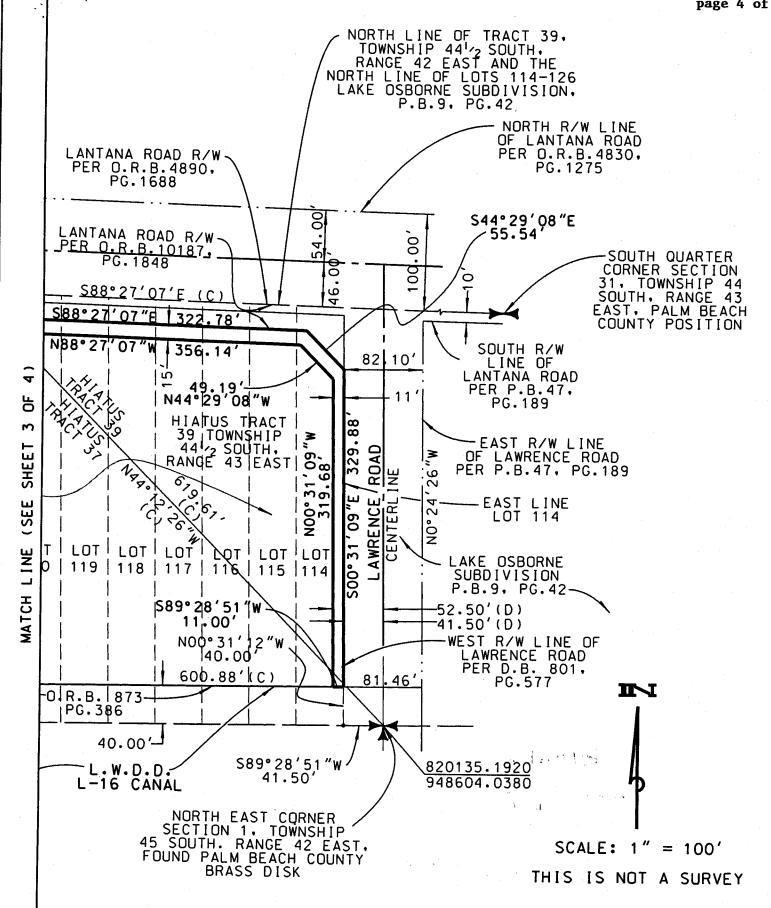
I HEREBY CERTIFY THAT THE LEGAL DESCRIPTION AND SKETCH SHOWN HEREON MEETS THE MINIMUM TECHNICAL STANDARDS SET FORTH BY THE FLORIDA BOARD OF PROFESSIONAL SURVEYORS AND MAPPERS IN CHAPTER 61G17-6. FLORIDA ADMINISTRATIVE CODE. PURSUANT TO SECTION 472.027. FLORIDA STATUTES.

GLENN W. MARK, P.L.S. FLORIDA CERTIFICATE #5304

S S S OG



PROJECT 2006016-02 DRAWING S-1-06-2478 PROJECT: LANTANA ROAD & LAWRENCE ROAD ADDITIONAL R/W SHEET: 3 OF: 4



PROJECT 2006016-02 DRAWING S-1-06-2478 PROJECT: LANTANA ROAD & LAWRENCE ROAD ADDITIONAL R/W SHEET: 4 OF: 4